**RI Resource Recovery Corp.** 

PO Box 847475 Boston, MA 02284-7475 Office: (401)942-1430

Invoice No. 79137 Invoice Date 6/30/2021 Due Date 7/30/2021

#### INVOICE

N.B.C. PO# 373110 FIELDS POINT Bill to: ATTN: MICHELLE GROSSI ONE SERVICE ROAD PROVIDENCE, RI 02905

E-MAILED

Acct #: NARR865397 Terms: Net 30; 1.5%; 20

-m: 630422

MC Reciept	Material / Fee Code	Rate	Bill Units	Tons	Community Fee	Total Charge
103854164	314G/SEWAGE TREATMENT GR	\$140.00	6.20 TON	6.20	0.00	\$868.00
103854911	314G/SEWAGE TREATMENT GR	\$140.00	5.52 TON	5.52	0.00	\$772.8
103855164	314G/SEWAGE TREATMENT GR	\$140.00	6.25 TON	6.25	0.00	\$875.0
103859296	314G/SEWAGE TREATMENT GR	\$140.00	4.19 TON	4.19	0.00	\$586.6
103859524	314G/SEWAGE TREATMENT GR	\$140.00	8.00 TON	8.00	0.00	\$1,120.0
103862757	101/SOLID WASTE -NON-CONTH	\$115.00	1.35 TON	1.35	3.00	\$158.2
103863495	314G/SEWAGE TREATMENT GR	\$140.00	6.34 TON	6.34	0.00	\$887.6
103863732	314G/SEWAGE TREATMENT GR	\$140.00	6.34 TON	6.34	0.00	\$887.6
103865542	314G/SEWAGE TREATMENT GR	\$140.00	5.61 TON	5.61	0.00	\$785.4
103866197	314G/SEWAGE TREATMENT GR	\$140.00	6.23 TON	6.23	0.00	\$872.2
103867741	314G/SEWAGE TREATMENT GR	\$140.00	6.34 TON	6.34	0.00	\$887.6
103868024	314G/SEWAGE TREATMENT GR	\$140.00	5.94 TON	5.94	0.00	\$831.0
	103854164 103854911 103855164 103859296 103859524 103862757 103863495 103863732 103865542 103866197 103867741	103854164         314G/SEWAGE TREATMENT GR           103854911         314G/SEWAGE TREATMENT GR           103855164         314G/SEWAGE TREATMENT GR           103859296         314G/SEWAGE TREATMENT GR           103859524         314G/SEWAGE TREATMENT GR           103862757         101/SOLID WASTE -NON-CONTH           103863495         314G/SEWAGE TREATMENT GR           103863732         314G/SEWAGE TREATMENT GR           103865542         314G/SEWAGE TREATMENT GR           103866197         314G/SEWAGE TREATMENT GR           103866197         314G/SEWAGE TREATMENT GR           103866197         314G/SEWAGE TREATMENT GR           103866197         314G/SEWAGE TREATMENT GR           1038667741         314G/SEWAGE TREATMENT GR	103854164       314G/SEWAGE TREATMENT GR       \$140.00         103854911       314G/SEWAGE TREATMENT GR       \$140.00         103854911       314G/SEWAGE TREATMENT GR       \$140.00         103855164       314G/SEWAGE TREATMENT GR       \$140.00         103859296       314G/SEWAGE TREATMENT GR       \$140.00         103859524       314G/SEWAGE TREATMENT GR       \$140.00         103862757       101/SOLID WASTE -NON-CONTF       \$115.00         103863495       314G/SEWAGE TREATMENT GR       \$140.00         103863732       314G/SEWAGE TREATMENT GR       \$140.00         103865542       314G/SEWAGE TREATMENT GR       \$140.00         103866197       314G/SEWAGE TREATMENT GR       \$140.00         1038667741       314G/SEWAGE TREATMENT GR       \$140.00	103854164       314G/SEWAGE TREATMENT GR       \$140.00       6.20 TON         103854911       314G/SEWAGE TREATMENT GR       \$140.00       5.52 TON         103855164       314G/SEWAGE TREATMENT GR       \$140.00       6.25 TON         103859296       314G/SEWAGE TREATMENT GR       \$140.00       6.25 TON         103859243       314G/SEWAGE TREATMENT GR       \$140.00       4.19 TON         103862757       101/SOLID WASTE -NON-CONTH       \$115.00       1.35 TON         103863495       314G/SEWAGE TREATMENT GR       \$140.00       6.34 TON         103863732       314G/SEWAGE TREATMENT GR       \$140.00       6.34 TON         103865542       314G/SEWAGE TREATMENT GR       \$140.00       6.34 TON         103866197       314G/SEWAGE TREATMENT GR       \$140.00       6.25 TON         103866197       314G/SEWAGE TREATMENT GR       \$140.00       6.34 TON         103866197       314G/SEWAGE TREATMENT GR       \$140.00       6.23 TON         103866197       314G/SEWAGE TREATMENT GR       \$140.00       6.23 TON         103866197       314G/SEWAGE TREATMENT GR       \$140.00       6.24 TON	103854164314G/SEWAGE TREATMENT GR\$140.006.20 TON6.20103854911314G/SEWAGE TREATMENT GR\$140.005.52 TON5.52103855164314G/SEWAGE TREATMENT GR\$140.006.25 TON6.25103859296314G/SEWAGE TREATMENT GR\$140.004.19 TON4.19103859524314G/SEWAGE TREATMENT GR\$140.008.00 TON8.00103862757101/SOLID WASTE -NON-CONTH\$115.001.35 TON1.35103863495314G/SEWAGE TREATMENT GR\$140.006.34 TON6.34103863732314G/SEWAGE TREATMENT GR\$140.006.34 TON6.34103865542314G/SEWAGE TREATMENT GR\$140.005.61 TON5.61103866197314G/SEWAGE TREATMENT GR\$140.006.23 TON6.23103867741314G/SEWAGE TREATMENT GR\$140.006.34 TON6.34	103854164314G/SEWAGE TREATMENT GR\$140.006.20TON6.200.00103854911314G/SEWAGE TREATMENT GR\$140.005.52TON5.520.00103855164314G/SEWAGE TREATMENT GR\$140.006.25TON6.250.00103859296314G/SEWAGE TREATMENT GR\$140.004.19TON4.190.0010385924314G/SEWAGE TREATMENT GR\$140.008.00TON8.000.00103862757101/SOLID WASTE -NON-CONTH\$115.001.35TON1.353.00103863495314G/SEWAGE TREATMENT GR\$140.006.34TON6.340.00103863732314G/SEWAGE TREATMENT GR\$140.006.34TON6.340.00103865542314G/SEWAGE TREATMENT GR\$140.005.61TON5.610.00103866197314G/SEWAGE TREATMENT GR\$140.006.23TON6.230.00103866197314G/SEWAGE TREATMENT GR\$140.006.34TON6.340.00103866197314G/SEWAGE TREATMENT GR\$140.006.23TON6.230.00103867741314G/SEWAGE TREATMENT GR\$140.006.34TON6.340.00

JUN 3 0 2021 46 / 53490

PP

46.53490

P	PAID	
AID	JUL 1 3 2021	
BY:_	D	

**RI Resource Recovery Corp.** 

PO Box 847475 Boston, MA 02284-7475 Office: (401)942-1430

INVOICE 3737 12-5462. N.B.C. PO# 373/67 Acct #: NARR865398 Bill to: . 80 à Terms: Net 30; 1.5%; 20 ATTN: MICHELLE GROSSI ONE SERVICE ROAD 148 PROVIDENCE, RI 02905 2m: 632 120485 Host Community Ticket/ **Bill Units Total Charges** Date Material / Fee Code Rate Tons Fee MC Reciept \$1,254.40 103852374 314G/SEWAGE TREATMENT GR \$140.00 8.96 TON 8.96 0.00 06/01/2021 314G/SEWAGE TREATMENT GR \$140.00 8.77 TON 8.77 0.00 \$1,227.80 06/02/2021 103853283 314G/SEWAGE TREATMENT GR \$140.00 6.30 TON 6.30 0.00 \$882.00 06/08/2021 103857068 103857638 314G/SEWAGE TREATMENT GR \$140.00 2.72 TON 2.72 0.00 \$380.80 06/09/2021 6.13 TON 6.13 0.00 \$858.20 06/16/2021 103862025 314G/SEWAGE TREATMENT GR \$140.00 103869742 314G/SEWAGE TREATMENT GR \$140.00 6.14 TON 6.14 0.00 \$859.60 06/29/2021 39.02 0.00 \$5,462.80 INVOICE TOTALS

ACCRUED

500 P 13 JUL 2 0 2021 1 A B D D BY:

> RECEIVED JUL 0 2 2021 ACCOUNTING



Invoice No. 79513

Invoice Date 7/31/2021

Due Date 8/30/2021

## **RI Resource Recovery Corp.**

PO Box 847475 Boston, MA 02284-7475 Office: (401)942-1430

## INVOICE

Bill to: N.B.C. PO# 373167 ATTN: MICHELLE GROSSI ONE SERVICE ROAD PROVIDENCE, RI 02905 Acct #: NARR865398 Terms: Net 30; 1.5%; 20

Date	Ticket/ MC Reciept	Material / Fee Code	Rate	Bill Units	Tons	Host Community Fee	Total Charges
07/01/2021	103871466	314G/SEWAGE TREATMENT GR	\$150.00	8.23 TON	8.23	0.00	\$1,234.50
07/08/2021	103874883	314G/SEWAGE TREATMENT GR	\$150.00	4.25 TON	4.25	0.00	\$637.50
07/15/2021	103878935	314G/SEWAGE TREATMENT GR	\$150.00	1.00 TON	1.00	0.00	\$150.00
07/15/2021	103878943	314G/SEWAGE TREATMENT GR	\$150.00	5.72 TON	5.72	0.00	\$858.00
07/29/2021	103887031	314G/SEWAGE TREATMENT GR	\$150.00	6.80 TON	6.80	0.00	\$1,020.00
	TE TOTAL			-	26.00	0.00	\$3,900.00

INVOICE TOTALS

40 373779 8- 630562

13/5

RECEIVED

AUG 0 4 2021

P P А AUG 1 0 2021 8 A D 1 D BY:

#### RI Resource Recovery Corp.

PO Box 847475 Boston, MA 02284-7475 Office: (401)942-1430 Invoice No. 79512

Invoice Date 7/31/2021

Due Date 8/30/2021

		I	NVOIC	CE			
Bill to: N.B.C. PO# 373110 FIELDS POINT ATTN: MICHELLE GROSSI ONE SERVICE ROAD PROVIDENCE, RI 02905		Acet #: NARR865397 Terms: Net 30; 1.5%; 20					
Date	Ticket/	Material / Fee Code	Rate	Bill Units	Tons	Host Community Fee	Total Charges
	MC Reciept						
07/02/2021	103872171	314G/SEWAGE TREATMENT GR		7.81 TON	7.81	0.00	\$1,171.50
07/02/2021	103872422	314G/SEWAGE TREATMENT GR		5.54 TON	5.54 7.81	0.00 0.00	\$831.00 \$1,171.50
07/08/2021	103874824	314G/SEWAGE TREATMENT GR		7.81 TON		0.00	\$1,171.50
07/09/2021	103875553	314G/SEWAGE TREATMENT GR	\$150.00	5.61 TON 12.55 TON	5.61 12.55	0.00	\$1,882.50
07/09/2021	103875763	314G/SEWAGE TREATMENT GR 314G/SEWAGE TREATMENT GR	\$150.00 \$150.00	8.56 TON	8.56	0.00	\$1,882.50
07/12/2021	103876691 103877437	314G/SEWAGE TREATMENT GR		7.49 TON	7.49	0.00	\$1,123.50
07/13/2021 07/14/2021	103878231	314G/SEWAGE TREATMENT GR	\$150.00	8.17 TON	8.17	0.00	\$1,225.5
07/16/2021	103878231	314G/SEWAGE TREATMENT GR		4.69 TON	4.69	0.00	\$703.50
07/16/2021	103879585	314G/SEWAGE TREATMENT GR	-	6.21 TON	6.21	0.00	\$931.50
07/23/2021	103883625	314G/SEWAGE TREATMENT GR	\$150.00	5.22 TON	5.22	0.00	\$783.00
07/23/2021	103883861	314G/SEWAGE TREATMENT GR	\$150.00	7.49 TON	7.49	0.00	\$1,123.5
		101/SOLID WASTE -NON-CONTF		-1.35 TON	-1.35	-3.00	\$-158.2
	10138850054	TOTO ODID THOTO TOTO OTTIT	4.10.00				
07/26/2021	103885064 103886219	314G/SEWAGE TREATMENT GR	\$150.00	8.19 TON 1	8.19	0.00	\$1,228.5
07/26/2021 07/26/2021 07/28/2021 07/30/2021	103885064 103886219 103887704	314G/SEWAGE TREATMENT GR 314G/SEWAGE TREATMENT GR	\$150.00 \$150.00	8.19 TON 4.60 TON	8.19 4.60	0.00 0.00	\$1,228.5

#### INVOICE TOTALS



# RECEIVED

-3.00

\$15,630.75

ACCOUNTING

103.91

**RI Resource Recovery Corp.** 

PO Box 847475 Boston, MA 02284-7475 Office: (401)942-1430 Invoice No. 79515 Invoice Date 7/31/2021 Due Date 8/30/2021

INVOICE

Bill to:

NBC PO# 373120 BUCKLIN POINT ATTN: MICHELLE GROSSI ONE SERVICE ROAD PROVIDENCE, RI 02905

Acct #: NARR865404 Terms: Net 30; 1.5%; 20

Date	Ticket/ MC Reciept	Material / Fee Code	Rate	Bill Units	Tons	Host Community Fee	Total Charges
07/01/2021	103871547	314G/SEWAGE TREATMENT GR	\$150.00	4.56 TON	4.56	0.00	\$684.00
07/09/2021	103875710	314G/SEWAGE TREATMENT GR	\$150.00	9.57 TON	9.57	0.00	\$1,435.50
07/13/2021	103877482	314G/SEWAGE TREATMENT GR	\$150.00	8.59 TON	8.59	0.00	\$1,288.50
07/20/2021	103881274	314G/SEWAGE TREATMENT GR	\$150.00	7.97 TON	7.97	0.00	\$1,195.50
07/26/2021	103885065	101/SOLID WASTE -NON-CONTE	\$115.00	1.35 TON	1.35	3.00	\$158.25
07/29/2021	103886977	314G/SEWAGE TREATMENT GR	\$150.00	7.49 TON	7.49	0.00	\$1,123.50
INVOIO	TE TOTAL	s		-	39.53	3.00	\$5,885.25

#### INVOICE TOTALS

gm: 630568

53490

P P AUG 1 7 2021 🗛 Д 1 0 D D BY:

## RECEIVED

AUG 0 4 2021

Invoice No. 79886

Invoice Date 8/31/2021

Due Date 9/30/2021

RI Resource Recovery Corp.

PO Box 847475 Boston, MA 02284-7475 Office: (401)942-1430

INVOICE

Bill to: N.B.C. PO# 373779 ATTN: MICHELLE GROSSI ONE SERVICE ROAD PROVIDENCE, RI 02905

Acct #: NARR865398 Terms: Net 30; 1.5%; 20

## 111:630682

E-MAI

			An An Charles (A. M. 1967)	Tons	Fee	Total Charges
103894863	314G/SEWAGE TREATMENT GR	\$150.00	4.50 TON	4.50	0.00	\$675.00
103903022	314G/SEWAGE TREATMENT GR	\$150.00	6.36 TON	6.36	0.00	\$954.00
	-		_	10.07		\$1,629.00
		33903022 314G/SEWAGE TREATMENT GR				

13/53490

P A SEP 1 4 2021 D 1 BY. D

RI Resource Recovery Corp.

PO Box 847475 Boston, MA 02284-7475 Office: (401)942-1430

Invoice No. 79885

Invoice Date 8/31/2021

Due Date 9/30/2021

## INVOICE

Bill to: N.B.C. PO# 373110 FIELDS POINT ATTN: MICHELLE GROSSI ONE SERVICE ROAD PROVIDENCE, RI 02905

Acct #: NARR865397 Terms: Net 30; 1.5%; 20

63.32

p

A

8

D

SEP 1 4 2021

0.00

\$9,498.00

rn: 102211-71

Date	Ticket/ MC Reciept	Material / Fee Code	Rate	Bill Units	Tons	Host Community Fee	Total Charges
08/04/2021	103890507	314G/SEWAGE TREATMENT GR	\$150.00	4.92 TON	4.92	0.00	\$738.00
08/05/2021	103891217	314G/SEWAGE TREATMENT GR	\$150.00	5.63 TON	5.63	0.00	\$844.50
08/06/2021	103892029	314G/SEWAGE TREATMENT GR	\$150.00	6.43 TON	6.43	0.00	\$964.50
08/13/2021	103895604	314G/SEWAGE TREATMENT GR	\$150.00	3.49 TON	3.49	0.00	\$523.50
08/13/2021	103895827	314G/SEWAGE TREATMENT GR	\$150.00	6.64 TON	6.64	0.00	\$996.00
08/19/2021	103899186	314G/SEWAGE TREATMENT GR	\$150.00	4.64 TON	4.64	0.00	\$696.00
08/19/2021	103899435	314G/SEWAGE TREATMENT GR	\$150.00	7.48 TON	7.48	0.00	\$1,122.00
08/23/2021	103900848	314G/SEWAGE TREATMENT GR	\$150.00	5.94 TON	5.94	0.00	\$891.00
08/27/2021	103903746	314G/SEWAGE TREATMENT GR	\$150.00	7.33 TON	7.33	0.00	\$1,099.50
08/27/2021	103903938	314G/SEWAGE TREATMENT GR	\$150.00	5.93 TON	5.93	0.00	\$889.50
08/30/2021	103904865	314G/SEWAGE TREATMENT GR	\$150.00	4.89 TON	4.89	0.00	\$733.50

INVOICE TOTALS

H6 53490

P

A

-

D BY:

RI Resource Recovery Corp.

PO Box 847475 Boston, MA 02284-7475 Office: (401)942-1430

## INVOICE

Bill to: N.B.C. PO# 373779 ATTN: MICHELLE GROSSI ONE SERVICE ROAD PROVIDENCE, RI 02905 Acct #: NARR865398 Terms: Net 30; 1.5%; 20

	C Reciept	Material / Fee Code	Rate	Bill Units	Tons	Community Fee	Total Charges
09/03/2021 10	03907807	314G/SEWAGE TREATMENT GR	\$150.00	1.23 TON	1.23	0.00	\$184.50
09/14/2021 10	03913597	314G/SEWAGE TREATMENT GR	\$150.00	5.93 TON	5.93	0.00	\$889.50
09/16/2021 10	03915253	314G/SEWAGE TREATMENT GR	\$150.00	6.81 TON	6.81	0.00	\$1,021.50
09/22/2021 10	03918842	314G/SEWAGE TREATMENT GR	\$150.00	7.55 TON	7.55	0.00	\$1,132.50
09/23/2021 10	03919624	314G/SEWAGE TREATMENT GR	\$150.00	8.25 TON	8.25	0.00	\$1,237.50
09/29/2021 10	03923288	314G/SEWAGE TREATMENT GR	\$150.00	7.34 TON	7.34	0.00	\$1,101.00

H3/53490

Aicole This E-MAILED

CT 1 2 2021

P

Δ

B

D



Invoice Date 9/30/2021 Due Date 10/30/2021

RI Resource Recovery Corp.

PO Box 847475 Boston, MA 02284-7475 Office: (401)942-1430

## INVOICE

Bill to: N.B.C. PO# 373110 FIELDS POINT ATTN: MICHELLE GROSSI ONE SERVICE ROAD PROVIDENCE, RI 02905 Acct #: NARR865397 Terms: Net 30; 1.5%; 20

83.79

Invoice No. 80201

Due Date 10/30/2021

Invoice Date 9/30/2021

		ENCE, RI 02905		GIN: 430788				
Date	Ticket/ MC Reciept	Material / Fee Code	Rate	Bill Units	Tons	Host Community Fee	Total Charges	
09/02/2021	103907319	314G/SEWAGE TREATMENT GR	\$150.00	7.12 TON	7.12	0.00	\$1,068.00	
09/03/2021	103907817	314G/SEWAGE TREATMENT GR	\$150.00	7.77 TON	7.77	0.00	\$1,165.50	
09/03/2021	103908040	314G/SEWAGE TREATMENT GR	\$150.00	11.31 TON	11.31	0.00	\$1,696.50	
09/08/2021	103909744	314G/SEWAGE TREATMENT GR	\$150.00	11.13 TON	11.13	0.00	\$1,669.50	
09/10/2021	103911378	314G/SEWAGE TREATMENT GR	\$150.00	5.14 TON	5.14	0.00	\$771.00	
09/10/2021	103911659	314G/SEWAGE TREATMENT GR	\$150.00	5.96 TON	5.96	0.00	\$894.00	
09/15/2021	103914453	314G/SEWAGE TREATMENT GR	\$150.00	5.48 TON	5.48	0.00	\$822.00	
09/17/2021	103915944	314G/SEWAGE TREATMENT GR	\$150.00	5.69 TON	5.69	0.00	\$853.50	
09/17/2021	103916251	314G/SEWAGE TREATMENT GR	\$150.00	5.60 TON	5.60	0.00	\$840.00	
09/20/2021	103917108	314G/SEWAGE TREATMENT GR	\$150.00	4.15 TON	4.15	0.00	\$622.50	
09/24/2021	103920401	314G/SEWAGE TREATMENT GR	\$150.00	5.31 TON	5.31	0.00	\$796.50	
09/24/2021	103920647	314G/SEWAGE TREATMENT GR	\$150.00	5.10 TON	5.10	0.00	\$765.00	
09/28/2021	103922376	314G/SEWAGE TREATMENT GR	\$150.00	4.03 TON	4.03	0.00	\$604.50	

INVOICE TOTALS

E-M4/21

P А OCT 1 2 2021 D BY:

46 53490

0.00

P

A

D

\$12,568.50

**RI Resource Recovery Corp.** 

PO Box 847475 Boston, MA 02284-7475 Office: (401)942-1430

Invoice No. 80637 Invoice Date 10/31/2021 Due Date 11/30/2021

INVOICE

N.B.C. PO# 373110 FIELDS POINT Bill to: ATTN: MICHELLE GROSSI ONE SERVICE ROAD PROVIDENCE, RI 02905 GIN: 630929

Acct #: NARR865397 Terms: Net 30; 1.5%; 20

Date	Ticket/ MC Reciept	Material / Fee Code	Rate	Bill Units	Tons	Host Community Fee	Total Charges
10/01/2021	103924839	314G/SEWAGE TREATMENT GR	\$150.00	5.25 TON	5.25	0.00	\$787.50
10/01/2021	103925054	314G/SEWAGE TREATMENT GR	\$150.00	4.80 TON	4.80	0.00	\$720.00
10/06/2021	103927392	314G/SEWAGE TREATMENT GR	\$150.00	6.02 TON	6.02	0.00	\$903.00
10/08/2021	103928952	314G/SEWAGE TREATMENT GR	\$150.00	5.38 TON	5.38	0.00	\$807.00
10/08/2021	103929235	314G/SEWAGE TREATMENT GR	\$150.00	6.73 TON	6.73	0.00	\$1,009.50
10/15/2021	103932782	314G/SEWAGE TREATMENT GR	\$150.00	3.74 TON	3.74	0.00	\$561.00
10/15/2021	103933051	314G/SEWAGE TREATMENT GR	\$150.00	4.41 TON	4.41	0.00	\$661.50
10/22/2021	103937334	314G/SEWAGE TREATMENT GR	\$150.00	5.66 TON	5.66	0.00	\$849.00
10/22/2021	103937604	314G/SEWAGE TREATMENT GR	\$150.00	6.79 TON	6.79	0.00	\$1,018.50
10/25/2021	103938523	314G/SEWAGE TREATMENT GR	\$150.00	7.99 TON	7.99	0.00	\$1,198.50
10/26/2021	103939345	314G/SEWAGE TREATMENT GR	\$150.00	8.53 TON	8.53	0.00	\$1,279.50
10/29/2021	103941294	314G/SEWAGE TREATMENT GR	\$150.00	7.31 TON	7.31	0.00	\$1,096.50
10/29/2021	103941560	314G/SEWAGE TREATMENT GR	\$150.00	7.14 TON	7.14	0.00	\$1,071.00
INVOIC	E TOTAL	s		-	79.75	0.00	\$11,962.5



46/53490



**RI Resource Recovery Corp.** 

PO Box 847475 Boston, MA 02284-7475 Office: (401)942-1430



Invoice No. 81010 Invoice Date 11/30/2021 Due Date 12/30/2021

## INVOICE

Bill to: N.B.C. PO# 373110 FIELDS POINT ATTN: MICHELLE GROSSI ONE SERVICE ROAD PROVIDENCE, RI 02905 Acct #: NARR865397 Terms: Net 30; 1.5%; 20

Date	Ticket/ MC Reciept	Material / Fee Code	Rate	Bill Units	Tons	Host Community Fee	Total Charge:
11/02/2021	103943321	314G/SEWAGE TREATMENT GR	\$150.00	10.31 TON	10.31	0.00	\$1,546.50
11/05/2021	103945977	314G/SEWAGE TREATMENT GR	\$150.00	4.91 TON	4.91	0.00	\$736.50
11/05/2021	103946261	314G/SEWAGE TREATMENT GR	\$150.00	5.02 TON	5.02	0.00	\$753.00
11/12/2021	103950038	314G/SEWAGE TREATMENT GR.	\$150.00	5.94 TON	5.94	0.00	\$891.00
11/16/2021	103952176	314G/SEWAGE TREATMENT GR	\$150.00	6.54 TON	6.54	0.00	\$981.00
11/18/2021	103953973	314G/SEWAGE TREATMENT GR	\$150.00	6.93 TON	6.93	0.00	\$1,039.50
11/19/2021	103954972	314G/SEWAGE TREATMENT GR	\$150.00	3.37 TON	3.37	0.00	\$505.50
11/19/2021	103955246	314G/SEWAGE TREATMENT GR	\$150.00	4.23 TON	4.23	0.00	\$634.5
11/22/2021	103956287	314G/SEWAGE TREATMENT GR	\$150.00	6.28 TON	6.28	0.00	\$942.0
11/26/2021	103958881	314G/SEWAGE TREATMENT GR	\$150.00	5.18 TON	5.18	0.00	\$777.00
11/26/2021	103959144	314G/SEWAGE TREATMENT GR	\$150.00	6.23 TON	6.23	0.00	\$934.50
11/30/2021	103961092	314G/SEWAGE TREATMENT GR	\$150.00	5.90 TON	5.90	0.00	\$885.0
INVOIC	E TOTAL	8		-	70.84	0.00	\$10,626.0

PAID DEC 1 4 2021

**RI Resource Recovery Corp.** 

PO Box 847475 Boston, MA 02284-7475 Office: (401)942-1430

Invoice No. 81373 Invoice Date 12/31/2021 Due Date 1/30/2022

0

		I	NVOI	(CE)	/		
Bill to	ATTN: M ONE SER	D# 373110 FIELDS POINT ICHELLE GROSSI EVICE ROAD ENCE, RI 02905	E-M	AILED	Acct #: NARR: Terms: Net 30; GAL		99
						Host	
Date	Ticket/ MC Reciept	Material / Fee Code	Rate	Bill Units	Tons	Community Fee	Total Charges
12/01/2021	103962018	314G/SEWAGE TREATMENT GR	\$150.00	11.69 TON	11.69	0.00	\$1,753.50
12/03/2021	103963810	314G/SEWAGE TREATMENT GR	\$150.00	4.96 TON	4.96	0.00	\$744.00
12/03/2021	103964084	314G/SEWAGE TREATMENT GR	\$150.00	4.63 TON	4.63	0.00	\$694.5
12/08/2021	103966666	314G/SEWAGE TREATMENT GR	\$150.00	4.79 TON	4.79	0.00	\$718.5
12/10/2021	103968191	314G/SEWAGE TREATMENT GR	\$150.00	6.60 TON	6.60	0.00	\$990.0
12/13/2021	103969165	314G/SEWAGE TREATMENT GR	\$150.00	3.94 TON	3.94	0.00	\$591.00
12/15/2021	103970848	314G/SEWAGE TREATMENT GR	\$150.00	5.14 TON	5.14	0.00	\$771.00
12/17/2021	103972457	314G/SEWAGE TREATMENT GR	\$150.00	7.16 TON	7.16	0.00	\$1,074.00
12/17/2021	103972751	314G/SEWAGE TREATMENT GR	\$150.00	4.53 TON	4.53	0.00	\$679.50
12/21/2021	103974249	314G/SEWAGE TREATMENT GR	\$150.00	3.78 TON	3.78	0.00	\$567.00
12/23/2021	103975721	314G/SEWAGE TREATMENT GR	\$150.00	5.31 TON	5.31	0.00	\$796.5
12/28/2021	103977415	314G/SEWAGE TREATMENT GR	\$150.00	4.14 TON	4.14	0.00	\$621.0
12/30/2021	103978927	314S/SEWAGE TREATMENT SLU	\$150.00	5.69 TON	5.69	0.00	\$853.5
12/31/2021	103979561	314G/SEWAGE TREATMENT GR	\$150.00	2.26 TON	2.26	0.00	\$339.00
INVOIC	E TOTAL	s 41.1524	an		74.62	0.00	\$11,193.0

PAID JAN 11 2022

BY:

Inv\_Invoice\_RIRRC.rpt

RI Resource Recovery Corp.

PO Box 847475 Boston, MA 02284-7475 Office: (401)942-1430 Invoice No. 81648 Invoice Date 1/31/2022 Due Date 3/2/2022

			INYOI	CE			
Bill to:	ATTN: M ONE SER	0# 373110 FIELDS POINT ICHELLE GROSSI VICE ROAD ENCE, RI 02905	Jind 2/3	- D	Acct #: NARRi Terms: Net 30;		36
	Ticket/			Bill Units	Tons	Host Community	Total Charges
Date	MC Reciept	Material / Fee Code	Rate			Fee 0.00	\$816.00
01/06/2022	103982157	314G/SEWAGE TREATMENT GI		5.44 TON	5.44	0.00	\$810.00
01/12/2022	103984447	314G/SEWAGE TREATMENT G		5.88 TON	5.88	0.00	\$861.00
01/13/2022	103985165	314G/SEWAGE TREATMENT G		5.74 TON	5.74 2.56	0.00	\$384.00
01/14/2022	103985808	314G/SEWAGE TREATMENT G		2.56 TON 4.78 TON	4.78	0.00	\$717.00
01/14/2022	103986094	314G/SEWAGE TREATMENT G		6.43 TON	6.43	0.00	\$964.50
01/21/2022	103988798	314G/SEWAGE TREATMENT G		5.00 TON	5.00	0.00	\$750.00
01/21/2022	103989069	314G/SEWAGE TREATMENT G		4.76 TON	4.76	0.00	\$714.00
01/25/2022	103990553	314G/SEWAGE TREATMENT G			5.12	0.00	\$768.00
01/28/2022	103992659	314G/SEWAGE TREATMENT G	R \$150.00	5.12 TON	5.12		3700.00
INVOIC	E TOTAL	S			45.71	0.00	\$6,856.50





RI Resource Recovery Corp.

PO Box 847475 Boston, MA 02284-7475 Office: (401)942-1430 Invoice No. 81649 Invoice Date 1/31/2022 Due Date 3/2/2022

			INVOIC	E			
Bill to	ATTN: M ONE SEF	O# 373779 IICHELLE GROSSI RVICE ROAD ENCE, RI 02905	E-M/		Acct #: NARRS Terms: Net 30;	1.5%; 20	44
Date	Ticket/ MC Reciept	Material / Fee Code	Rate	Bill Units	Tons	Host Community Fee	Total Charges
01/18/2022 01/20/2022 01/25/2022 01/27/2022	103986668 103988186 103990743 103991878	314G/SEWAGE TREATMENT 314G/SEWAGE TREATMENT 314G/SEWAGE TREATMENT 314G/SEWAGE TREATMENT	GR \$150.00 GR \$150.00	4.09 TON 6.92 TON 2.67 TON 5.17 TON	4.09 6.92 2.67 5.17	0.00 0.00 0.00 0.00	\$613.50 \$1,038.00 \$400.50 \$775.50





Inv\_Invoice\_RIRRC.rpt

Page 1 of 1

#### Invoice No. 82037 Invoice Date 2/28/2022

Due Date 3/30/2022

#### RI Resource Recovery Corp.

PO Box 847475 Boston, MA 02284-7475 Office: (401)942-1430

			I	NVOIC	E			
Bill to	ATTN: M ONE SER	D# 373779 ICHELLE GROSSI RVICE ROAD ENCE, RI 02905		111 E-MA 33	Sh. ILED 22	Acct #: NARR Terms: Net 30;	1.5%; 20	94
Date	Ticket/ MC Reciept	Material / Fee Code		Rate	Bill Units	Tons	Host Community Fee	Total Charge:
02/03/2022 02/17/2022	103994944 104000894	314G/SEWAGE TREAT		\$150.00 \$150.00	6.67 TON 6.47 TON	6.67 6.47	0.00 0.00	\$1,000.50 \$970.50
INVOIC	E TOTAL	s				13.14	0.00	\$1,971.0

43 53490

RI Resource Recovery Corp.


PO Box 847475 Boston, MA 02284-7475 Office: (401)942-1430 Invoice No. 82036 Invoice Date 2/28/2022 Due Date 3/30/2022

\$7,342.50

1

			INVOIC	C E			
Bill to:	ATTN: M ONE SER	0# 373110 FIELDS POINT ICHELLE GROSSI VICE ROAD ENCE, RI 02905	E-MA	and the second second	Acct #: NARR8 Terms: Net 30;		92
Date M	Ticket/ C Reciept	Material / Fee Code	Rate	Bill Units	Tons	Host Community Fee	Total Charges
	03995437	314G/SEWAGE TREATMENT	GR \$150.00	7.96 TON	7.96	0.00	\$1,194.00
	03995634	314G/SEWAGE TREATMENT		6.04 TON	6.04	0.00	\$906.00
	03996206	314G/SEWAGE TREATMENT		5.57 TON	5.57	0.00	\$835.50
1	03996763	314G/SEWAGE TREATMENT	GR \$150.00	8.59 TON	8.59	0.00	\$1,288.50
1	03997241	314G/SEWAGE TREATMENT	GR \$150.00	5.90 TON	5.90	0.00	\$885.00
	03997860	314G/SEWAGE TREATMENT		6.03 TON	6.03	0.00	\$904.50
	03998558	314G/SEWAGE TREATMENT		4.96 TON	4.96	0.00	\$744.00
	03998806	314G/SEWAGE TREATMENT		6.90 TON	6.90	0.00	\$1,035.00
	03999683	314G/SEWAGE TREATMENT	GR \$150.00	4.47 TON	4.47	0.00	\$670.50
	04001505	314G/SEWAGE TREATMENT	GR \$150.00	5.88 TON	5.88	0.00	\$882.00
02/18/2022	04001771	314G/SEWAGE TREATMENT		4.56 TON	4.56	0.00	\$684.00
	04003774	314G/SEWAGE TREATMENT	GR \$150.00	3.90 TON	3.90	0.00	\$585.00
	04003977	314G/SEWAGE TREATMENT	GR \$150.00	4.28 TON	4.28	0.00	\$642.00
	104005644	314G/SEWAGE TREATMENT	GR \$150.00	7.61 TON	7.61	0.00	\$1,141.50
	TOTAL	5 46 534	10.0		82.65	0.00	\$12,397.5

BP charges - \$ 5,055.00) - Paym"B" invoice mgg 47/53490



Inv\_Invoice\_RIRRC.rpt

Page 1 of 1

**RI Resource Recovery Corp.** 

PO Box 847475 Boston, MA 02284-7475 Office: (401)942-1430

Invoice No. 82382 Invoice Date 3/31/2022 Due Date 4/30/2022

. .

		I	NVOI	CE			The second s
Bill to	ATTN: M ONE SER	373120 BUCKLIN POINT ICHELLE GROSSI VICE ROAD ENCE, RI 02905	E-MA	0400V 11ED 6/22	Acct #: NARRS Terms: Net 30;		17
Date	Ticket/ MC Reciept	Material / Fee Code	Rate	Bill Units	Tons	Host Community Fee	Total Charges
03/02/2022	104006797	314G/SEWAGE TREATMENT GR	\$150.00	8.43 TON	8.43	0.00	\$1,264.50
03/07/2022	104009394	314S/SEWAGE TREATMENT SLU		8.42 TON	8.42	0.00	\$1,263.00
03/09/2022	104010658	314G/SEWAGE TREATMENT GR		6.20 TON	6.20	0.00	\$930.00
03/10/2022	104011293	314G/SEWAGE TREATMENT GR		6.66 TON	6.66	0.00	\$999.00
03/11/2022	104011952	314G/SEWAGE TREATMENT GR		6.20 TON	6.20	0.00	\$930.00
03/14/2022	104012929	314S/SEWAGE TREATMENT SLL		12.18 TON	12.18	0.00	\$1,827.00
03/15/2022	104013571	314G/SEWAGE TREATMENT GR	\$150.00	5.59 TON	5.59	0.00	\$838.50
03/17/2022	104015215	314G/SEWAGE TREATMENT GR	\$150.00	6.93 TON	6.93	0.00	\$1,039.50
03/21/2022	104016864	314G/SEWAGE TREATMENT GR	\$150.00	6.30 TON	6.30	0.00	\$945.00
03/23/2022	104018472	314G/SEWAGE TREATMENT GR	\$150.00	9.25 TON	9.25	0.00	\$1,387.50
03/24/2022	104019224	314S/SEWAGE TREATMENT SLU	\$150.00	14.60 TON	14.60	0.00	\$2,190.00
03/24/2022	104019273	314S/SEWAGE TREATMENT SLU	\$150.00	4.21 TON	4.21	0.00	\$631.50
03/24/2022	104019351	314S/SEWAGE TREATMENT SLU	\$150.00	3.76 TON	3.76	0.00	\$564.00
	E TOTAL	110/6340	)		98.73	0.00	\$14,809.50

47/5340



**RI Resource Recovery Corp.** 

#### PO Box 847475 Boston, MA 02284-7475 Office: (401)942-1430

Invoice No. 82380 A Invoice Date 3/31/2022 Due Date 4/30/2022

-----

		II	NVOICE	/			
Bill to:	ATTN: MI ONE SER	# 373110 FIELDS POINT CHELLE GROSSI VICE ROAD NCE, RI 02905	S.Q. E-MAILED 44/22		Acct #: NARR8 Terms: Net 30;		
	Ticket/	Material / Fee Code	Rate	Bill Units	Tons	Host Community Fee	Total Charges
	AC Reciept	314G/SEWAGE TREATMENT GR	\$150.00	4.00 TON	4.00	0.00	\$600.00
3/01/2022	104006325	314G/SEWAGE TREATMENT GR		4.22 TON	4.22	0.00	\$633.00
3/02/2022	104006914	314G/SEWAGE TREATMENT GR		4.55 TON	4.55	0.00	\$682.50
3/03/2022	104007589	314G/SEWAGE TREATMENT GR		6.33 TON	6.33	0.00	\$949.50
3/04/2022	104008205	314G/SEWAGE TREATMENT GR	\$150.00	5.12 TON	5.12	0.00	\$768.00
)3/04/2022	104008481	314G/SEWAGE TREATMENT GR		3.99 TON	3.99	0.00	\$598.50
3/07/2022	104009172	314G/SEWAGE TREATMENT GR		4.19 TON	4.19	0.00	\$628.50
03/08/2022	104009958	314G/SEWAGE TREATMENT OR 314S/SEWAGE TREATMENT SLL		5.13 TON	5.13	0.00	\$769.50
)3/11/2022	104011972	314G/SEWAGE TREATMENT GR	\$150.00	5.64 TON	5.64	0.00	\$846.00
03/11/2022	104012231	314G/SEWAGE TREATMENT GR		4.43 TON	4.43	0.00	\$664.50
03/15/2022	104013899	314G/SEWAGE TREATMENT GR		6.05 TON	6.05	0.00	\$907.50
03/16/2022	104014577	314G/SEWAGE TREATMENT GR		5.46 TON	5.46	0.00	\$819.00
03/18/2022	104015891	314G/SEWAGE TREATMENT GR		6.45 TON	6.45	0.00	\$967.50
03/18/2022	104016183 104017761	314G/SEWAGE TREATMENT GR		5.73 TON	5.73	0.00	\$859.50
03/22/2022						0.00	\$972.00

#### INVOICE TOTALS

46/53480

P

А

į. D

BY:

\$ 9,838.50

77.77

P

A

ŧ.

D

APR 1 2 2022

0.00

\$11,665.50

Inv\_Invoice\_RIRRC.rpt

**RI Resource Recovery Corp.** 

#### PO Box 847475 Boston, MA 02284-7475 Office: (401)942-1430

Invoice No. 82741 Invoice Date 4/30/2022 Due Date 5/30/2022

	I	NVO	ICE				
ATTN: N ONE SE	Bill to: N.B.C. PO# 373110 FIELDS PORT ATTN: MICHELLE GROSSI ONE SERVICE ROAD PROVIDENCE, RI 02905		ATTN: MICHELLE GROSSI			Acct #: NAR Terms: Net 3	
Ticket/ Date MC Reciept	Material / Fee Code	Rate	Bill Units	Tons	Host Community Fee	Total Charges	
04/01/202: 104024343	314G/SEWAGE TREATMENT		5.16 TON	5.16	0.00	\$774.00	
04/01/202. 104024545	314G/SEWAGE TREATMENT		6.42 TON	6.42	0.00	\$963.00	
04/06/202: 104027227	314G/SEWAGE TREATMENT		6.96 TON	6.96	0.00	\$1,044.00	
04/07/202: 104027965	314G/SEWAGE TREATMENT		8.06 TON	8.06	0.00	\$1,209.00	
04/08/202: 104028781	314G/SEWAGE TREATMENT		5.72 TON	5.72	0.00	\$858.00	
04/08/202: 104029091	314G/SEWAGE TREATMENT	\$150.00	11.14 TON	11.14	0.00	\$1,671.00	
04/11/202: 104030024	314G/SEWAGE TREATMENT	\$150.00	5.35 TON	5.35	0.00	\$802.50	
04/14/202: 104032629	314G/SEWAGE TREATMENT	\$150.00	6.04 TON	6.04	0.00	\$906.00	
04/15/202: 104033436	314G/SEWAGE TREATMENT	\$150.00	4.33 TON	4.33	0.00	\$649.50	
04/15/202: 104033785	314G/SEWAGE TREATMENT	\$150.00	5.22 TON	5.22	0.00	\$783.00	
04/18/202: 104034653	314G/SEWAGE TREATMENT	\$150.00	5.87 TON	5.87	0.00	\$880.50	
04/21/202: 104037223	314G/SEWAGE TREATMENT	\$150.00	6.93 TON	6.93	0.00	\$1,039.50	
04/22/202: 104038125	314G/SEWAGE TREATMENT		5.89 TON	5.89	0.00	\$883.50	
04/22/202: 104038383	314G/SEWAGE TREATMENT	\$150.00	7.94 TON	7.94	0.00	\$1,191.00	
04/25/202: 104039281	314G/SEWAGE TREATMENT		6.08 TON	6.08	0.00	\$912.00	
04/28/202: 104041878	314G/SEWAGE TREATMENT		6.26 TON	6.26	0.00	\$939.00	
04/29/202: 104042649	314G/SEWAGE TREATMENT		4.29 TON	4.29	0.00	\$643.50	
04/29/202: 104042928	314G/SEWAGE TREATMENT	\$150.00	4.92 TON	4.92	0.00	\$738.00	
INVOICE TOTA	ALS			112.58	0.00	\$16,887.00	

Gm: 631750

He 33490



Invoice No. 83112

1 Invoice Date 6/1/2022

Due Date 7/1/2022

#### RI Resource Recovery Corp.

#### PO Box 847475 Boston, MA 02284-7475 Office: (401)942-1430

		I	NVOIC	CE 11			
Bill to	ATTN: M ONE SER	0# 373110 FIELDS POINT ICHELLE GROSSI VICE ROAD ENCE, RI 02905	E-MA 3\87	11 1-13	cet #: NARR rms: Net 30;		
Date	Ticket/ MC Reciept	Material / Fee Code	Rate	Bill Units	Tons	Host Community Fee	Total Charges
05/05/2022	104046259	314G/SEWAGE TREATMENT GR	\$150.00	6.12 TON	6.12	0.00	\$918.00
05/05/2022	104046388	312/LEAF/YARD DEBRIS	\$40.00	0.39 TON	0.39	0.00	\$30.00
05/09/2022	104048174	314G/SEWAGE TREATMENT GR	\$150.00	5.21 TON	5.21	0.00	\$781.5
05/12/2022	104050587	314G/SEWAGE TREATMENT GR	\$150.00	6.22 TON	6.22	0.00	\$933.0
05/13/2022	104051342	314G/SEWAGE TREATMENT GR	\$150.00	4.64 TON	4.64	0.00	\$696.0
05/13/2022	104051618	314G/SEWAGE TREATMENT GR	\$150.00	5.07 TON	5.07	0.00	\$760.5
05/17/2022	104053505	314G/SEWAGE TREATMENT GR	\$150.00	4.29 TON	4.29	0.00	\$643.5
05/19/2022	104055247	314G/SEWAGE TREATMENT GR	\$150.00	6.06 TON	6.06	0.00	\$909.0
05/20/2022	104055968	314G/SEWAGE TREATMENT GR	\$150.00	5.77 TON	5.77	0.00	\$865.5
05/20/2022	104056233	314G/SEWAGE TREATMENT GR	\$150.00	4.59 TON	4.59	0.00	\$688.5
)5/27/2022	104060605	314G/SEWAGE TREATMENT GR	\$150.00	4.75 TON	4.75	0.00	\$712.5
)5/27/2022	104060893	314G/SEWAGE TREATMENT GR		5.42 TON	5.42	0.00	\$813.0
INVOIO	E TOTAL	ç		-	58.53	0.00	\$8,751.0

He 53190



**RI Resource Recovery Corp.** 

PO Box 847475 Boston, MA 02284-7475 Office: (401)942-1430 Invoice No. 83469

Invoice Date 6/30/2022

Due Date 7/30/2022

	INVOICE											
Bill to	ATTN: M ONE SEF	# 373120 BUCKLIN POINT TCHELLE GROSSI RVICE ROAD ENCE, RI 02905	7	E-MAILED	Acct #: NARR Terms: Net 30:	1.5% 20	FY22 049					
Date	Ticket/ MC Reciept	Material / Fee Code	Rate	Bill Units	Tons	Host Community Fee	Total Charger					
06/07/2022	104067193	314G/SEWAGE TREATMENT GR		5.86 TON	5.86	0.00	\$879.00					
)6/14/2022	104071675	314G/SEWAGE TREATMENT GR		9.70 TON 8.15 TON	9.70	0.00	\$1,455.00					
06/29/2022 06/30/2022	104081870 104082839	314S/SEWAGE TREATMENT SLU 101/SOLID WASTE -NON-CONT		0.89 TON	0.89	3.00	\$105.35					
INVOIC	E TOTAL	s			24.60	3.00	\$3,661.8					

ED JUN 3 0 2022 7/ 53490 pp

P Â JUL 1 2 2022 D BY:

**RI Resource Recovery Corp.** 

#### PO Box 847475 Boston, MA 02284-7475 Office: (401)942-1430

Invoice No. 83467

Invoice Date 6/30/2022

Due Date 7/30/2022

		1	NVO	ICE	/		
Bill to	ATTN: M ONE SER	D# 373110 FIELDS POINT ICHELLE GROSSI RVICE ROAD ENCE. RI 02905	M	Estha E-MAILED	Acct #: NARR Terms: Net 30:		22) 2072
Date	Ticket/ MC Reciept	Material / Fee Code	Rate	Bill Units	Tons	Host Community Fee	Total Charges
06/02/2022	104064087	314G/SEWAGE TREATMENT GR	\$150.00	4.77 TON	4.77	0.00	\$715.50
06/03/2022	104064711	314G/SEWAGE TREATMENT GR	\$150.00	5.55 TON	5.55	0.00	\$832.50
06/03/2022	104065013	314G/SEWAGE TREATMENT GR	\$150.00	6.17 TON	6.17	0.00	\$925.50
06/10/2022	104069499	314G/SEWAGE TREATMENT GR	\$150.00	7.26 TON	7.26	0.00	\$1,089.00
06/10/2022	104069792	314G/SEWAGE TREATMENT GR	\$150.00	4.86 TON	4.86	0.00	\$729.00
06/17/2022	104074040	314G/SEWAGE TREATMENT GR	\$150.00	4.47 TON	4.47	0.00	\$670.50
06/17/2022	104074307	314G/SEWAGE TREATMENT GR	\$150.00	6.48 TON	6.48	0.00	\$972.00
06/22/2022	104077021	314G/SEWAGE TREATMENT GR	\$150.00	4.73 TON	4.73	0.00	\$709.50
06/24/2022	104078720	314G/SEWAGE TREATMENT GR	\$150.00	3.74 TON	3.74	0.00	\$561.00
06/24/2022	104079017	314G/SEWAGE TREATMENT GR	\$150.00	5.16 TON	5.16	0.00	\$774.00
06/29/2022	104081639	314G/SEWAGE TREATMENT GR	\$150.00	5.26 TON	5.26	0.00	\$789.00
IN V 0 I C	CE TOTAL	S			58.45	0.00	\$8,767.5

99

ALL 53490 ACCRUED

JUN 3 0 2022 46/53490

EA. P P JUL 1 9 2022 A A 8 D D BY:

Invoice No. 83468

**RI Resource Recovery Corp.** 

PO Box 847475 Boston, MA 02284-7475 Office: (401)942-1430

Invoice Date 6/30/2022

Due Date 7/30/2022

		I	NVOI	CE	2		
Bill to	ATTN: M ONE SER	D# 373779 ICHELLE GROSSI IVICE ROAD ENCE, RI 02905	1	P . 191 13 11 1. 13	Acct #: NARR Terms: Net 30:	1.5%; 20	422
Date	Ticket/ MC Reciept	Material / Fee Code	Rate	Bill Units	Tons	Host Community Fee	Total Charges
06/07/2022	104067335	314G/SEWAGE TREATMENT GR	\$150.00	5.87 TON	5.87	0.00	\$880.50
06/09/2022	104068862	314G/SEWAGE TREATMENT GR	\$150.00	6.96 TON	6.96	0.00	\$1.044.00
06/16/2022	104073318	314G/SEWAGE TREATMENT GR	\$150.00	5.81 TON	5.81	0.00	\$871.50
06/23/2022	104077928	314G/SEWAGE TREATMENT GR	\$150.00	5.92 TON	5.92	0.00	\$888.00
06/27/2022	104079932	314G/SEWAGE TREATMENT GR	\$150.00	7.40 TON	7.40	0.00	\$1,110.00
06/29/2022	104081902	314G/SEWAGE TREATMENT GR	\$150.00	1.61 TON	1.61	0.00	\$241.50
1NV01C	E TOTAL	401001			33.57	0.00	\$5,035.50
		ACCRUED					
		JUN 3 0 2022 43 53490	(1)				

P PA Â JUL 1 9 2022 D D BY:

			RIK	RC			Invoice No. 83612
RI Resourc	ce Recovery	Corp.				Invo	pice Date 7/15/2022
PO Box 84	7475						Due Date 8/14/202
Contraction and the second	A 02284-74 1)942-1430	Grn#43	21 NVO	UB ICE			
Bill to:	ATTN: M ONE SER	D# 373110 FIELDS POINT ICHELLE GROSSI VICE ROAD ENCE, RI 02905	3	E-MAILED Zaolaa	Acct #: NARR8 Terms: Net 30 1		
Date	Ticket/	Material / Fee Code	Rate	Bill Units	Tons	Host Community Fee	Total Charges
07/01/2022	MC Reciept 104083438	314G/SEWAGE TREATMENT GR	\$150.00	5.49 TON	5.49	0.00	\$823.50
07/01/2022	104083438	314G/SEWAGE TREATMENT GR	\$150.00	6.06 TON	6.06	0.00	\$909.00
)7/07/2022	104086391	314G/SEWAGE TREATMENT GR	\$150.00	4.14 TON	4.14	0.00	\$621.00
7/08/2022	104087258	314G/SEWAGE TREATMENT GR	\$150.00	3.52 TON	3.52	0.00	\$528.00
07/08/2022	104087499	314G/SEWAGE TREATMENT GR	\$150.00	4.90 TON	4.90	0.00	\$735.00
07/15/2022	104091982	314G/SEWAGE TREATMENT GR		6.12 TON	6.12	0.00	\$918.00
07/15/2022	104092192	314G/SEWAGE TREATMENT GR	\$150.00	4.73 TON	4.73	0.00	\$709.50
INVOIC	E TOTAL	S			34.96	0.00	\$5,244.00

He 53490

J	RIRRC			
RI Resource Recovery Corp.			Inv	Invoice No. 83613 voice Date 7/15/2022
PO Box 847475				Due Date 8/14/202
Boston, MA 02284-7475 Office: (401)942-1430	2106			
INV	OICE	/		
Bill to: N.B.C. PO# 373779 ATTN: MICHELLE GROSSI ONE SERVICE ROAD PROVIDENCE, RI 02905		Acct #: NARR Terms: Net 30		7
Ticket/ Date MC Reciept Material / Fee Code R	ate Bill Units	Tons	Host Community Fee	Total Charges
07/06/2022 104085536 314G/SEWAGE TREATMENT GR \$150 07/14/2022 104091178 314G/SEWAGE TREATMENT GR \$150		6.53 4.91	0.00 0.00	\$979.50 \$736.50
INVOICE TOTALS		11.44	0.00	\$1,716.00

47/33490

**RI Resource Recovery Corp.** 

PO Box 847475 Boston, MA 02284-7475 Office: (401)942-1430

E-MAILED

## Invoice Date 7/31/2022

Due Date 8/30/2022

Invoice No. 83729

.21

INVOICE


374444 N.B.C. PO# 373779 Bill to: ATTN: MICHELLE GROSSI ONE SERVICE ROAD PROVIDENCE, RI 02905

Acct #: NARR865398 Terms: Net 30 No Discount

Date	Ticket/ MC Reciept	Material / Fee Code	Rate	Bill Units	Tons	Host Community Fee	Total Charges
07/19/2022	104093928	314G/SEWAGE TREATMENT GR	\$150.00	6.90 TON	6.90	0.00	\$1,035.00
1NV010	E TOTAL	s /			6.90	0.00	\$1,035.00

Tus Nicole 43/53490

0pm:632183



Bill to: N.B.C. PO# 373110 FIELDS POINT ATTN: MICHELLE GROSSI ONE SERVICE ROAD PROVIDENCE, RI 02905 Acct #: NARR865397 Terms: Net 30 No Discount

	Ticket/	Credit for S	Synargo	charges NBC	Did not pa	/ Host Community	
Date	MC Reciept	Material / Fee Code	Rate	Bill Units	Tons	Fee	Total Charges
08/04/2022	104104116	314S/SEWAGE TREATMENT SLL	\$150.00	X -18.36 TON	-18.36	0.00	\$-2,7 .00
08/04/2022	104104180	314G/SEWAGE TREATMENT GR		4.51 TON	4.51	0.00	\$676.50
08/05/2022	104104993	314G/SEWAGE TREATMENT GR	\$150.00	3.50 TON	3.50	0.00	\$525.00
08/05/2022	104105197			3.03 TON	3.03	0.00	\$454.50
08/12/2022	104108513	314G/SEWAGE TREATMENT GR	\$150.00	4.34 TON	4.34	0.00	\$651.00
					-2.98	0.00	S-447.00

NBC Owes

\$2,307.00

46/53490

1.1

#### RIRRC

**RI Resource Recovery Corp.** 

PO Box 847475 Boston, MA 02284-7475 Office: (401)942-1430

ED

Invoice No. 83728 Invoice Date 7/31/2022

Due Date 8/30/2022

#### INVOICE

Bill to: N.B.C. PO# 373110 FIELDS POINT ATTN: MICHELLE GROSSI ONE SERVICE ROAD PROVIDENCE, RI 02905

Acct #: NARR865397 Terms: Net 30 No Discount

Date	Ticket/ MC Reciept	Material / Fee Code	Rate	Bill Units	Tons	Host Community Fee	Total Charges
07/21/2022	104095764	314S/SEWAGE TREATMENT SLU	\$150.00	18.36 TON	18.36	0.00	\$2,754.00
07/22/2022	104096453	314G/SEWAGE TREATMENT GR	\$150.00	4.80 TON	4.80	0.00	\$720.00
07/22/2022	104096642	314G/SEWAGE TREATMENT GR	\$150.00	5.79 TON	5.79	0.00	\$868.50
07/28/2022	104099805	314G/SEWAGE TREATMENT GR	\$150.00	4.07 TON	4.07	0.00	\$610.50
07/29/2022	104100707	314G/SEWAGE TREATMENT GR	\$150.00	4.20 TON	4.20	0.00	\$630.00
	E TOTAL	s		Ļ	37.22	0.00	\$5,583.00

Sal Ester

4653490

1/21 Change to for Synogro, Smailed Bob Burgers 8/3 Br corrected bull-Sec backup.

10HAL FP: \$2,829



Invoice No. 83938 Invoice Date 8/15/2022 Due Date 9/14/2022

**RI Resource Recovery Corp.** 

PO Box 847475 Boston, MA 02284-7475 Office: (401)942-1430

INVOICE

374444 N.B.C. PO# 373779 Bill to: ATTN: MICHELLE GROSSI ONE SERVICE ROAD PROVIDENCE, RI 02905

Acct #: NARR865398 Terms: Net 30 No Discount

m: 6322

Date	Ticket/ MC Reciept	Material / Fee Code	Rate	Bill Units	Tons	Host Community Fee	Total Charges
08/03/2022	104103409	314G/SEWAGE TREATMENT GR	\$150.00	5.80 TON	5.80	0.00	\$870.00
08/10/2022	104106885	314G/SEWAGE TREATMENT GR	\$150.00	4.91 TON	4.91	0.00	\$736.50
INVOIO	E TOTAL	s		-	10.71	0.00	\$1,606.50

43 53496

RI Resource Recovery Corp.

PO Box 847475 Boston, MA 02284-7475 Office: (401)942-1430 Invoice No. 83112

Due Date 7/1/2022

		I	NVOI	CE	/		
Bill to	ATTN: M ONE SER	0# 373110 FIELDS POINT ICHELLE GROSSI VICE ROAD ENCE, RI 02905	E-M 6 318	63.71 1-12	cct #: NARR erms: Net 30;	and the second se	
Date	Ticket/ MC Reciept	Material / Fee Code	Rate	Bill Units	Tons	Host Community Fee	Total Charges
05/05/2022	104046259	314G/SEWAGE TREATMENT GR	\$150.00	6.12 TON	6.12	0.00	\$918.00
05/05/2022	104046388	312/LEAF/YARD DEBRIS	\$40.00	0.39 TON	0.39	0.00	\$30.00
05/09/2022	104048174	314G/SEWAGE TREATMENT GR	\$150.00	5.21 TON	5.21	0.00	\$781.50
05/12/2022	104050587	314G/SEWAGE TREATMENT GR	\$150.00	6.22 TON	6.22	0.00	\$933.00
05/13/2022	104051342	314G/SEWAGE TREATMENT GR	\$150.00	4.64 TON	4.64	0.00	\$696.00
05/13/2022	104051618	314G/SEWAGE TREATMENT GR.	\$150.00	5.07 TON	5.07	0.00	\$760.50
05/17/2022	104053505	314G/SEWAGE TREATMENT GR	\$150.00	4.29 TON	4.29	0.00	\$643.50
05/19/2022	104055247	314G/SEWAGE TREATMENT GR.	\$150.00	6.06 TON	6.06	0.00	\$909.00
05/20/2022	104055968	314G/SEWAGE TREATMENT GR	\$150.00	5.77 TON	5.77	0.00	\$865.50
05/20/2022	104056233	314G/SEWAGE TREATMENT GR.	\$150.00	4.59 TON	4.59	0.00	\$688.50
05/27/2022	104060605	314G/SEWAGE TREATMENT GR	\$150.00	4.75 TON	4.75	0.00	\$712.50
05/27/2022	104060893	314G/SEWAGE TREATMENT GR	\$150.00	5.42 TON	5.42	0.00	\$813.00
INVOIC	CE TOTAL	s		F	58.53	0.00	\$8,751.0

H6 53190

PAID JUN 07 2022 BY.

**RI Resource Recovery Corp.** 

PO Box 847475 Boston, MA 02284-7475 Office: (401)942-1430

.

Invoice No. 84065 Invoice Date 8/31/2022 Due Date 9/30/2022

## INVOICE

Bill to: N.B.C. PO# 373779 ATTN: MICHELLE GROSSI ONE SERVICE ROAD PROVIDENCE, RI 02905 Acct #: NARR865398 Terms: Net 30 No Discount

Date	Ticket/ MC Reciept	Material / Fee Code	Rate	Bill Ur	nits	Tons	Host Community Fee	Total Charges
08/24/2022	104115749	314G/SEWAGE TREATMENT GR	\$150.00	1.65 T	TON	1.65	0.00	\$247.50
INVOIC	CE TOTAL	s			-	1.65	0.00	\$247.50

M TRISH FABRIZIO | MICOLE 43/ 53490 PO# 374444 GRN: -632328





## ACCOUNTING



Inv\_Invoice\_RIRRC.rpt

Sent

\$1291

RI Resource Recovery Corp.

#### PO Box 847475 Boston, MA 02284-7475 Office: (401)942-1430

Invoice No. 84063 Invoice Date 8/31/2022 Due Date 9/30/2022

### INVOICE

Bill to: Narragansett Bay Commission ATTN: MICHELLE GROSSI ONE SERVICE ROAD PROVIDENCE, RI 02905 Acct #: NARR082022 Terms: Net 30 No Discount

Date	Ticket/ MC Reciept	Material / Fee Code	Rate	Bill Units	Tons	Community Fee	Total Charges	i
08/25/2022	2 104116374	314G/SEWAGE TREATMENT GR	\$150.00	9.30 TON	9.30	0.00	\$1,395.00	BC
08/25/2022	2 104116444	314G/SEWAGE TREATMENT GR	\$150.00	9.87 TON	9.87	0.00	\$1,480.50	FI
08/26/2022	2 104117276	314G/SEWAGE TREATMENT GR	\$150.00	7.57 TON	7.57	0.00	\$1,135.50	FI
08/26/2022	2 / 104117613	314G/SEWAGE TREATMENT GR	\$150.00	7.44 TON	7.44	0.00	\$1,116.00	EC.
08/31/2022	2 104120143	314G/SEWAGE TREATMENT GR	\$150.00	9.18 TON	9.18	0.00	\$1,377.00	n
INVOI	CE TOTAL	S		F	43.36	0.00	\$6,504.00	





RI Resource Recovery Corp.



Invoice No. 84373

Invoice Date 9/30/2022

Due Date 10/30/2022

PO Box 847475 Boston, MA 02284-7475 Office: (401)942-1430

INVOICE

Bill to: Narragansett Bay Commission ATTN: MICHELLE GROSSI ONE SERVICE ROAD PROVIDENCE, RI 02905



Acct #: NARR082022 Terms: Net 30 No Discount

	Date	Ticket/ MC Reciept	Material / Fee Code	Rate	Bill Units	Tons	Host Community Fee	Total Charges
	09/16/2022	104129612	314G/SEWAGE TREATMENT GR	\$150.00	3.27 TON	3.27	0.00	\$490.50
	09/16/2022	104129902	314G/SEWAGE TREATMENT GR	\$150.00	7.78 TON	7.78	0.00	\$1,167.00
	09/21/2022	104132493	314G/SEWAGE TREATMENT GR	\$150.00	5.94 TON	5.94	0.00	\$891.00
i	09/22/2022	104133305	314G/SEWAGE TREATMENT GR	\$150.00 504.8	0 M 7.71 TON	7.71	0.00	\$1,156.50
	09/23/2022	104133963	314G/SEWAGE TREATMENT GR	\$150.00	4.68 TON	4.68	0.00	\$702.00
	09/23/2022	104134246	314G/SEWAGE TREATMENT GR	\$150.00	7.42 TON	7.42	0.00	\$1,113.00
	09/27/2022	104135971	314G/SEWAGE TREATMENT GR	\$150.00	9.41 TON	9.41	0.00	\$1,411.50
	09/28/2022	104136792	314G/SEWAGE TREATMENT GR	\$150.00	6.45 TON	6.45	0.00	\$967.50
	09/29/2022	104137611	314G/SEWAGE TREATMENT GR	\$150.00	2.43 TON	2.43	0.00	\$364.50
	09/29/2022	104137942	314G/SEWAGE TREATMENT GR	\$150.00	6.22 TON	6.22	0.00	\$933.00
	INVOIC	E TOTAL	x Rumburse 1			61.31	0.00	\$9,196.50

×PH4 53490-→ 8040.00pers:43 53490-\$1,156.5i

**RI Resource Recovery Corp.** 

PO Box 847475 Boston, MA 02284-7475 Office: (401)942-1430

### INVOICE

Bill to: Narragansett Bay Commission ATTN: MICHELLE GROSSI ONE SERVICE ROAD PROVIDENCE, RI 02905 Acct #: NARR082022 Terms: Net 30 No Discount

Date	Ticket/ MC Reciept Material / Fee Code	Rate	Bill Units	Tons	Host Community Fee	Total Charges	
09/01/2022		\$150.00	5.76 TON	5.76	0.00	\$864.00	FP
9/02/2022	104121799 314G/SEWAGE TREATMENT GR	\$150.00	2.68 TON	2.68	0.00	\$402.00	EP
9/02/2022	104122105 / 314G/SEWAGE TREATMENT GR	\$150.00	9.26 TON	9.26	0.00	\$1,389.00	FP
9/07/2022	104123628" 314G/SEWAGE TREATMENT GR	\$150.00	12.41 TON	12.41	0.00	\$1,861.50	BP
9/07/2022	104123796-314G/SEWAGE TREATMENT GR	\$150.00 304	4.80 M 8.96 TON	8.96	0.00	\$1,344.00	08
09/08/2022	104124488 / 314G/SEWAGE TREATMENT GR	\$150.00	8.39 TON	8.39	0.00	\$1,258.50	Tr
09/09/2022	104125433 / 314G/SEWAGE TREATMENT GR	\$150.00	3.69 TON	3.69	0.00	\$553.50	FP
09/09/2022	104125464 / 314G/SEWAGE TREATMENT GR	\$150.00	7.94 TON	7.94	0.00	\$1,191.00	BP
09/09/2022	104125654 √ 314G/SEWAGE TREATMENT GR	\$150.00	11.05 TON	11.05	0.00	\$1,657.50	FP
09/14/2022	104128260 314G/SEWAGE TREATMENT GR	\$150.00	8.83 TON	8.83	0.00	\$1,324.50	FP
09/15/2022	104128950 314G/SEWAGE TREATMENT GR	\$150.00	7.68 TON	7.68	0.00	\$1,152.00	IA
INVOIC	CE TOTALS			86.65	0.00	\$12,997.50	~

\* Bundurse 1.34H. W to Project 304,80 M \*

RECEIVED

SEP 1 6 2022

E-MAILED

ACCOUNTING

INH3 53490-\$3,754.50√ FP 46 53490-\$6,190.50~ BP 47 53490-\$3,052.50



Invoice No. 84256 Invoice Date 9/15/2022 Due Date 10/15/2022

**RI Resource Recovery Corp.** 

PO Box 847475 Boston, MA 02284-7475 Office: (401)942-1430

#129

Invoice No. 84573 Invoice Date 10/15/2022 Due Date 11/14/2022


## INVOICE

Bill to: Narragansett Bay Commission ATTN: MICHELLE GROSSI ONE SERVICE ROAD PROVIDENCE, RI 02905



Acct #: NARR082022 Terms: Net 30 No Discount

Date	Ticket/ MC Reciept	Material / Fee Code	Rate	Bill Units	Tons	Host Community Fee	Total Charges
10/04/2022	104140742	314G/SEWAGE TREATMENT GR	\$150.00	9.02 TON	9.02	0.00	\$1,353.00
/ 10/05/2022	104141275	314G/SEWAGE TREATMENT GR	\$150.00	304.80M11.46 TON	11.46	0.00	\$1,719.00
10/06/2022	104141942	314G/SEWAGE TREATMENT GR	\$150.00	16.79 TON	16.79	0.00	\$2,518.50
/ 10/06/2022	104142018	314G/SEWAGE TREATMENT GR	\$150.00	8.09 TON	8.09	0.00	\$1,213.50
10/07/2022	104142821	314G/SEWAGE TREATMENT GR	\$150.00	5.16 TON	5.16 -	0.00	\$774.00
10/07/2022	104143118	314G/SEWAGE TREATMENT GR	\$150.00	6.45 TON	6.45	0.00	\$967.50
10/12/2022	104145008	314G/SEWAGE TREATMENT GR	\$150.00	9.70 TON	9.70	0.00	\$1,455.00
10/13/2022	104145896	314G/SEWAGE TREATMENT GR	\$150.00	7.22 TON	7.22	0.00	\$1,083.00
10/14/2022	104146702	314G/SEWAGE TREATMENT GR	\$150.00	4.62 TON	4.62	0.00	\$693.00
	E TOTAL				78.51	0.00	\$11,776.50



H3 53490 -3,174.00 1 H6 53490 - 4,731.01 47 53490 - 3,871.50

**RI Resource Recovery Corp.** 

PO Box 847475 Boston, MA 02284-7475 Office: (401)942-1430

#### INVOICE

Narragansett Bay Commission Bill to: ATTN: MICHELLE GROSSI ONE SERVICE ROAD PROVIDENCE, RI 02905

#129

Acct #: NARR082022 Terms: Net 30 No Discount

Date	Ticket/ MC Reciept	Material / Fee Code	Rate	Bill Units	Tons	Host Community Fee	Total Charges
10/18/2022	104148899	314G/SEWAGE TREATMENT GR	\$150.00	9.84 TON	9.84	0.00	\$1,476.00
0/18/2022	104149187	314G/SEWAGE TREATMENT GR	\$150.00	8.65 TON	8.65	0.00	\$1,297.50
0/19/2022	104149793	314G/SEWAGE TREATMENT GR	\$150.00 304.90	10.47 TON	10.47	0.00	\$1,570.50
0/25/2022	104153446	314G/SEWAGE TREATMENT GR	\$150.00	6.87 TON	6.87	0.00	\$1,030.50
0/26/2022	104154187	314G/SEWAGE TREATMENT GR	\$150.00	13.78 TON	13.78	0.00	\$2,067.00
10/26/2022	104154247	314G/SEWAGE TREATMENT GR	\$150.00 304.901	8.34 TON	8.34	0.00	\$1,251.00
0/27/2022	104155179	314G/SEWAGE TREATMENT GR	\$150.00	6.63 TON	6.63	0.00	\$994.50
10/28/2022	104155798	314G/SEWAGE TREATMENT GR	\$150.00	2.16 TON	2.16	0.00	\$324.00
10/28/2022	104156158	314G/SEWAGE TREATMENT GR	\$150.00	7.06 TON	7.06	0.00	\$1,059.00
INVOIC	E TOTAL	S		-	73.80	0.00	\$11,070.00
				_		Te	PAID
	E-MAI	LED					YOV 0 8 20

F-MAILED

CHECK 118772

Invoice No. 84692 '

Due Date 11/30/2022

Invoice Date 10/31/2022

43 53490- \$4,297.50 V 46 53490- \$3,408.0 V 47 53490- \$3,364.50

Inv\_Invoice\_RIRRC.rpt

RIRRC

RI Resource Recovery Corp.

PO Box 847475 Boston, MA 02284-7475 Office: (401)942-1430

INVOICE

Bill to: Narragansett Bay Commission ATTN: MICHELLE GROSSI ONE SERVICE ROAD PROVIDENCE, RI 02905

# 129

EMAILED

Acct #: NARR082022 Terms: Net 30 No Discount Invoice No. 84906

Due Date 12/15/2022

Invoice Date 11/15/2022

Date	Ticket/ MC Reciept	Material / Fee Code	Rate	Bill Units	Tons	Host Community Fee	Total Charges
1/01/2022	104158194	314G/SEWAGE TREATMENT GR	\$150.00	4.77 TON	4.77	0.00	\$715.50
1/02/2022	104158781-	314G/SEWAGE TREATMENT GR	\$150.00	8.14 TON	8.14	0.00	\$1,221.00
11/03/2022	104159599	314G/SEWAGE TREATMENT GR	\$150.00	6.29 TON	6.29	0.00	\$943.50
1/04/2022	104160442	314G/SEWAGE TREATMENT GR	\$150.00	2.60 TON	2.60	0.00	\$390.00
1/04/2022	104160770	314G/SEWAGE TREATMENT GR	\$150.00	5.76 TON	5.76	0.00	\$864.00
1/09/2022	104163439	314G/SEWAGE TREATMENT GR	\$150.00	7.70 TON	7.70	0.00	\$1,155.00
1/10/2022	104164296	314G/SEWAGE TREATMENT GR	\$150.00	2.97 TON	2.97	0.00	\$445.50
11/10/2022	104164612	314G/SEWAGE TREATMENT GR	\$150.00	7.51 TON	7.51	0.00	\$1,126.50
11/15/2022	104166708	314G/SEWAGE TREATMENT GR	\$150.00	9.63 TON	9.63	0.00	\$1,444.50
11/15/2022	104166742	314G/SEWAGE TREATMENT GR	\$150.00	6.13 TON	6.13	0.00	\$919.50
							E
INVOIO	E TOTAL	S			61.50	0.00	\$9,225.00

H3 53490-\$1,221.00 M4 53490-\$5,8H4.00 ₩ H7 53490-\$2160.00

RI Resource Recovery Corp.

PO Box 847475 Boston, MA 02284-7475 Office: (401)942-1430

#### INVOICE

Bill to: Narragansett Bay Commission ATTN: MICHELLE GROSSI ONE SERVICE ROAD PROVIDENCE, RI 02905

#129

Acet #: NARR082022 Terms: Net 30 No Discount

0.00

\$10,081.50

Date	Ticket/ MC Reciept	Material / Fee Code	Rate	Bill U	Inits	Tons	Host Community Fee	Total Charges
11/16/2022	104167538	314G/SEWAGE TREATMENT GR	\$150.00	9.93	TON	9.93	0.00	\$1,489.50
11/17/2022	104168364	314G/SEWAGE TREATMENT GR	\$150.00	6.30		6.30	0.00	\$945.00
11/18/2022	104169235	314G/SEWAGE TREATMENT GR	\$150.00	2.01		2.01	0.00	\$301.50
11/18/2022	104169441	314G/SEWAGE TREATMENT GR	\$150.00	4.32	TON	4.32	0.00	\$648.00
1/23/2022	104172245	314G/SEWAGE TREATMENT GR	\$150.00	7.50	TON	7.50	0.00	\$1,125.00
11/25/2022	104172967	314G/SEWAGE TREATMENT GR	\$150.00	3.95	TON	3.95	0.00	\$592.50
11/25/2022	104173234	314G/SEWAGE TREATMENT GR	\$150.00	7.12	TON	7.12	0.00	\$1,068.00
11/28/2022	104174240	314G/SEWAGE TREATMENT GR	\$150.00	7.10	TON	7.10	0.00	\$1,065.00
11/28/2022	104174408	312/LEAF/YARD DEBRIS	\$40.00	0.34	TON	0.34	0.00	\$30.00
11/29/2022	104174816	312/LEAF/YARD DEBRIS	\$40.00	0.11	TON	0.11	0.00	\$30.00
11/30/2022	104175868	314G/SEWAGE TREATMENT GR	\$150.00	11.06	TON	11.06	0.00	\$1,659.00
11/30/2022	104175925	314G/SEWAGE TREATMENT GR	\$150.00	7.52	TON	7.52	0.00	\$1,128.00

INVOICE TOTALS

461.53490-5808,60 1 H7153490 2,724.00 1 H3153490 1,549.50

DIC 1 3 2022

67.26

CHECK #



Inv\_Invoice\_RIRRC.rpt

Invoice No. 85026 Invoice Date 11/30/2022 Due Date 12/30/2022

. .



435 Williams Ct, Suite 100 Baltimore, MD 21220

### Invoice

Customer	Date	Doc No.
70-NBC110	6/15/2021	22745

DAIN

Bill To Narraganset Attn: A/P D One Service Providence	Road			3	S E-1	ndse MAILED 152		
Terms Net 30	Due Date 7/15/2021		MAY 2021) - 2nd	Project		309 S EIELDS P	OINT	
Plant	//13/2021	Quantity	Description	008304 739097 1	UOM	Rate	Contraction of the local division of the loc	Amount
FIELDS POI	NT WWTP		<ul> <li>PEILDS POINT - D WOONSOCKET</li> <li>** ADDITIONAL N ON INV # 22666 (5) #6003766)</li> </ul>	ISSED TICKET	Dry Ton		504.92	3,191.09
						Total		\$3,191.09

Current 1-30 Dave	31-60 Dave	61-90 Davs	Over 90 Davs	Amount Due
Account Statement				
c/o Synagro Technologies, Inc P.O. Box 74007413 Chicago,IL 60674-7413.		46 53480	JUL 06 2 D BY:	2021 A D
REMIT TO			A	P
			PTA	D

Current	1-30 Days	31-60 Days	61-90 Days	Over 90 Days	Amount Due
438,618.96	0.00	0.00	0.00	0.00	\$438,618.96

Finance Charges will be applied to Past Due Invoices, For more information please contact Tonya Hoffman at 410-537-6154 or email at thoffman@synagro.com.

Any notice of any change in payment instructions must be verified by telephone by calling one of the individuals listed below (or any update thereto provided by Synagro in writing) at the corresponding number: - Jessica Murray (Stahl), Accounting Manager, at Phone: 1-443-917-6971 - Steve Dovidaitis, Controller, at Phone: 1-443-754-0656



435 Williams Ct, Suite 100 Baltimore, MD 21220

# INVOICE

Customer	Date	Doc No.
70-NBC110	7/1/2021	23205

Terms	Due Date	PO#		Project				
Net 30	7/31/2021	373121 (Л	JNE 2021)	008364 759097 PF	Contraction of States	14 Do - 24 A	owners on the surface of the local	
Plant FIELDS POI		Quantity 566.06	Description FEILDS POINT - WOONSOCKET	DISPOSAL -	UOM Dry Ton	Rate	504.92	Amount 285,815.02
FIELDS POI	INT WWTP	22.12	FEILDS POINT - WOONSOCKET	SCUM -	Dry Ton		504.92	11,168.83
	Linds	ey		ACCRUE	D	Total		\$296,983.8
	E-MAI		-	JUN 3 0 2021 46 ( 53400	<u>ee</u> 44(5	3480	5	
REMIT TO Synagro Te PO BOX 13	echnologies, Inc	ow:	h	JN1: 63t	5430	)		

Current 1-30 Days				
300,174.94 0.00	0.00	0.00	0.00	\$300,174.94

Finance Charges will be applied to Past Due Invoices, For more information please contact Tonya Hoffman at 410-537-6154 or email at thoffman@synagro.com.

Any notice of any change in payment instructions must be verified by telephone by calling one of the individuals listed below (or any update thereto provided by Synagro in writing) at the corresponding number: - Jessica Murray (Stahl), Accounting Manager, at Phone: 1-443-917-6971 - Steve Dovidaitis, Controller, at Phone: 1-443-754-0656



NBC - FIELDS POINT		JL .	JUNE 2021 LOAD REPORT	ORT				CUST #: INV #:	70-NBC110 23205
		Sludge Date			% Solid				When Andled
Internal Division RMS# Plant	Plant Name	Type Loaded	d Billing Item Code	Ticket#	Actual		Ne	•	DI DD DUNC 0-NETC.
FIFI DS POINT 9097	FIELD	CAK 6/1/2021		6003796			00700 00	7 60	PL-PR-DOINC_0-NETC-
9097		CAK 6/1/2021		6003795				7 35	RI-PR-DOINC-0-NETC-
750007 PROV SOILS-FIELDS POINT 9097				6003798		Pound David		20.4	RI-PR-DOINC-0-NETC-
				6003/9/	23.00	1		7 43	RI-PR-00INC-0-NETC-
1606				6005202	23.08			7.51	RI-PR-00INC-0-NETC-
2606				6003799	23.00			6.67	RI-PR-DOINC-0-NETC-
				6005201	23.08			7.37	RI-PR-DOINC-0-NETC-
750007 PROV SOILS-FIELDS POINT 9097				6003800	23.06			7 07	RI-PR-DOINC-O-NETC-
9097				6005203	26.89			8 45	RI-PR-DOINC-D-NETC-
9097				6005204	26.89	1		7 53	RI-PR-DOINC-D-NETC-
9097				6005205	25.01			5 71	RI-PR-DOINC-D-NETC-
9097				6005207	25.01			7 44	RI-PR-DDINC-D-NETC-
759097 PROV SOILS-FIELDS POINT 9097				6005206	25.01	Pound Day Ton		7 36	RI-PR-DOINC-0-NETC-
				6005208	10.62	1		6 54	RI-PR-DOINC-0-NETC-
ANATOR 750007 PROV SOIL S-FIELDS POINT 9097 01				6005209	24.94	Found Dry Ton		5 77	RI-PR-DOINC-D-NETC-
104724 759097 PROV SOILS-FIELDS POINT 9097 01	1 FIELDS POINT WWTF			6005211	24.49			6.67	RI-PR-DOINC-D-NETC-
2606				6005210	24.43			7 13	RI-PR-00INC-0-NETC-
ADDITION TRANSPORT PROV SOILS-FIELDS POINT 9097 01				6005212	C.12			654	RI-PR-DOINC-O-NETC-
2097				6005213	21.5	Pound Dev Ton		9.25	RI-PR-00INC-0-NETC-
759097 PROV SOILS-FIELDS POINT 9097	01 FIELDS POINT WWTF			6005214	C'17			6 73	RI-PR-00INC-0-NETC-
1606			- 	6005217	23.04	Pound Dry Ton		5.73	RI-PR-00INC-0-NETC-
2007				0170000	+0.02			6.08	RI-PR-00INC-0-NETC-
759097 PROV SOILS-FIELDS POINT 9097				0170000	23 6A			7.26	RI-PR-00INC-0-NETC-
2097	01 FIELDS POINT WWTF	CAK 6/8/2021		0170000	26.60	1		6.58	RI-PR-00INC-0-NETC-
2606			21 9097-01-INC-73	0725009	25,60			6.26	RI-PR-00INC-0-NETC-
2606				R005221	25.69		Ton 58580	7.50	RI-PR-00INC-0-NETC-
1606		CAN BISIZUZI		6005224	24.06		Ton 65220	7.85	RI-PR-00INC-0-NETC-
2606				6005222	24.06		Ton 61000	7.34	RI-PR-00INC-0-NETC-
1000	01 FIELDS POINT WWIF		8039	6005225	24.06			7.27	RI-PR-00INC-0-NETC-
1606	01 FIELDS FOINT WWIT			6005223	24.06	Pound Dry Ton		7.00	RI-PR-00INC-0-NETC-
1808				6005228	25.75				RI-PR-00INC-0-NETC-
1606		CAK	_	6005227	25.75				RI-PR-00INC-0-NETC
1606		CAK		6005226	25.75		Ton 59080	/.61	RI-PIS-UUINC-U-NETC
	01 FIELDS POINT WWTF	CAK		6005229	23.59				RI-PR-DDINC-0-NETC-
2097		CAK		6005230	C0.22	1			RI-PR-DOINC-D-NETC-
2097		CAK		6005233	24.37		Dor Ton 57240		RI-PR-DOINC-0-NETC-
2007		CAK		500534	71.42	Pound Dry Ton			RI-PR-00INC-0-NETC-
9097	01 FIELDS POINT WWTF	CAK	021 808/-01-INC-73	0000201	26.96	1			RI-PR-00INC-0-NETC-
9097		CAK		6005235	26.25				RI-PR-00INC-0-NETC-
2606				6005238	26.25		Dry Ton 66840	8.77	RI-PR-00INC-0-NETC-
2606		CAN		6005237	26.25		Dry Ton 63620		RI-PR-00INC-0-NETC-
19097	01 FIELDS POINT WWIT	CAN		6005234	26.25		Dry Ton 66400		RI-PR-00INC-0-NETC-
1909/		CAK		6005241	25.97	Pound Dry			RI-PR-00INC-0-NETC-
759097 PROV SOILS-FIELDS POINT 9097		CAK		6005239	25.97				RI-PR-00INC-0-NETC-
	01 FIFLDS POINT WWTF	CAK		6005240	25.97	Pound Dry	Dry Ton 67060	8.71	RI-PR-00INC-0-NETC-
IEDE	1								

413257 759097 PROV SOILS-FIELDS POINT 9097 413555 759097 PROV SOILS-FIELDS POINT 9097	10 0	FIELDS POINT WWTF FIELDS POINT WWTF	CAK	6/17/2021 6/17/2021	9097-01-INC-73 9097-01-INC-73	6005244 6005242	22.85 22.85	Pound	Dry Ton Dry Ton	66160 60200 62560	7.56 6.88 7.26	RI-PR-00INC-0-NETC- RI-PR-00INC-0-NETC- PL-DR-00INC-0-NETC-
	010	FIELDS POINT WWTF	CAK	6/17/2021	9097-01-INC-73 9097-01-INC-73	6005245 6005243	22.85 22.85	Pound	Dry Ton	58520	6.69	RI-PR-00INC-0-NETC-
413256 759097 PROV SOILS-FIELDS FOINT 3097 743664 76002 PROV SOILS-FIELDS POINT 9097		FIELDS POINT WWTF	CAK	6/18/2021	9097-01-INC-73	6005246	27.2	Pound	Dry Ton	65160	8.87	RI-PR-00INC-0-NETC-
759097 PROV SOILS-FIELDS POINT		FIELDS POINT WWTF	CAK	6/18/2021	9097-01-INC-73	6005247	27.21	pund	Day Ton	52460	7.14	RI-PR-00INC-0-NETC-
759097 PROV SOILS-FIELDS POINT		FIELDS POINT WWTF	CAK	6/18/2021	9097-01-INC-73	6005249	22.96	Pound	Dry Ton	59440	6.82	RI-PR-00INC-0-NETC-
	200	FIELDS POINT WWIF	CAK	6/19/2021	9097-01-INC-73	6005250	22.96	Pound	Dry Ton	63000	7.23	RI-PR-00INC-0-NETC-
413262 759097 PROV SOILS-FIELDS POINT 9097		FIELDS FOINT WWTF	CAK	6/20/2021	9097-01-INC-73	6005251	26	Pound	Dry Ton	52820	6.87	RI-PR-00INC-0-NETC-
		FIELDS FOINT WWTF	CAK	6/21/2021	9097-01-INC-73	6005252	26.14	Pound	Dry Ton	54000	7.06	RI-PR-00INC-0-NETC-
		FIFI DS POINT WWTF	CAK	6/21/2021	9097-01-INC-73	6005253	26.14	Pound	Dry Ton	57940	7.57	RI-PR-00INC-0-NETC-
416420 /5909/ PKOV SOILS-FIELUS FUINT 303/		FIELDS POINT WWTF	CAK	6/22/2021	9097-01-INC-73	6005689NOLOAD	0	Pound	Dry Ton	0	0.00	RI-PR-00INC-0-NETC-
		FIELDS POINT WWTF	CAK	6/22/2021	9097-01-INC-73	6005254	27.32	Pound	Dry Ton	51700	7.06	KI-PK-UUINC-U-NETC
1		FIELDS POINT WWTF	CAK	6/23/2021	9097-01-INC-73	6005255	28.19	Pound		54240	C0./	KI-PR-UUINC-U-INETC
		FIELDS POINT WWTF	CAK	6/23/2021	9097-01-INC-73	6005256	28.19	Pound	Dry Ton	40020	5.96	RI-PR-00INC-0-NETC-
			CAK	6/23/2021	9097-01-INC-73	1070000	21.13	Dound	Dry Ton	53320	7.25	RI-PR-00INC-0-NETC-
1.1		FIELDS POINT WWTF	CAK	6/24/2021	9097-01-INC-73	0070000	01.12 07.18	Dound		47840	6.50	RI-PR-00INC-0-NETC-
		FIELDS POINT WWTF	CAK	6/24/2021	909/-UT-INC-73	6005259 6005259	27.18	Pound		58749	7.98	RI-PR-00INC-0-NETC-
		FIELUS POINT WWIF	CAR VAR	120214210	ana7_01_INC_73	6005261	27.18	Pound	Dry Ton	49200	69.9	RI-PR-00INC-0-NETC-
416432 759097 PROV SOILS-FIELDS POINT 9097			CAK	6/25/2021	9097-01-INC-73	6005262	26.23	Pound	Dry Ton	49700	6.52	RI-PR-00INC-0-NETC-
		01 FIELDS FOINT WWTF	CAK	6/25/2021	9097-01-INC-73	6005264	26.23	Pound		40760	5.35	RI-PR-00INC-0-NETC-
41643/ 759U9/ PROV SOILS-FIELDS FOINT 909/ A46495 750007 DROV SOII S-FIFI DS POINT 9097			CAK	6/25/2021	9097-01-INC-73	6005263	26.23	Pound		50580	6.63	RI-PR-00INC-0-NETC
			CAK	6/26/2021	9097-01-INC-73	6005265	28.76	Pound		44100	CC'0	DI DE DOINC O NETC
			CAK	6/27/2021	9097-01-INC-73	6005267	25.7	Pound	Day Ton	40000	733	RI-PR-DOINC-O-NETC-
416439 759097 PROV SOILS-FIELDS POINT 9097		01 FIELDS POINT WWTF	CAK	6/27/2021	9097-01-INC-/3	0075000	1.02	Pound Dound		50300	6 14	RI-PR-00INC-0-NETC-
			CAK	6/28/2021	9097-01-INC-73	6005268 2005260	24.43	Pound Pound	Drv Ton	41560	5.08	RI-PR-00INC-0-NETC-
· 1			CAK	1202/8/2021	9097-01-INC-73	1203000	24 26	Pullod		45440	5.53	RI-PR-00INC-0-NETC-
			CAK	1202/62/9	2021-01-INC-73	6005272	24.35	Pound		44700	5,44	RI-PR-00INC-0-NETC-
			CAR	120216210	ana7-01-INC-73	6005270	24.35	Pound		56640	6.90	RI-PR-00INC-0-NETC-
1			NAN NAN	120210210	0101-10-100 0007-01-INIC-73	6005274	23.82	Pound		54000	6.43	RI-PR-00INC-0-NETC-
419256 759097 PROV SOILS-FIELDS POINT 9097		01 FIELUS POINT WWIF	CAK	6/30/2021	9097-01-INC-73	6005273	23.82	Pound		59720	7.11	RI-PR-00INC-0-NETC-
419254 /5909/ PROV SOLESTIELDS FOINT 3007 81 LOADS - CAKE - WOONSOCKET - TOT	ALS	-	5							4505789	566.06	
R 81 CAKE I DADS						% SOLIDS AVG:	24,88					
			4	FOODIES	DODT OF INC SCI IN	RUNFQU2	52 36	Gallon	Drv Ton	300	0.66	RI-PR-00INC-0-NETC-
		01 FIELDS POINT WWIF		1202/1/0	9097-01-INC-SCUM		69.49	Gallon		4	11.59	RI-PR-00INC-0-NETC-
407675 759097 PROV SOILS-FIELDS POINT 9097		01 FIELUS FOINT WW IF	S S	-	9097-01-INC-SCUM	90	63.03	Gallon			0.92	RI-PR-00INC-0-NETC-
407676 759097 PROV SOILS-FIELDS FOINT 3037 419214 759097 PROV SOILS-FIELDS POINT 9097			ПQ		9097-01-INC-SCUM		71.58	Gallon	Dry Ton	3000	8.96	RI-PR-00INC-0-NETC-
	TOTALS:									7650	21.22	
						% SOLIDS AVG:	64.12					
4 SCUM LOADS												



435 Williams Ct, Suite 100 Baltimore, MD 21220



Customer	Date	Doc No.
70-NBC110	7/9/2021	23266

Bill To Narragansett Attn: A/P D One Service Providence I	Road			June	- FY:	114	)	
Terms	Due Date			Project				
Net 30	8/8/2021		UNE 2021)	008365 750000	the state of the s	Safety and the second second	and the second second	Amount
Plant BUCKLIN P	OINT WWTP	Quantity 173.15	Description WOONSOCKET	CAKE DISPOSAL	UOM Dry Ton	Rate	504.92	Amount 87,426.90
			5	Contraction of the		Fotal		\$87,426.90
	PA JUL 2 BY:	1 D 7 2021			3480 RUED 10 2021 53480	(PP)		
Please note	e new remittance be	elow:						
PO BOX 13	chnologies, Inc 367 12201-1367						~~~	<u></u>
Account S	tatement						61,	939.25
Current	<b>1-30</b>	Days 30.00			Over 9	0 Days 0.00		s387,601.84

Finance Charges will be applied to Past Due Invoices, For more information please contact Tonya Hoffman at 410-537-6154 or email at thoffman@synagro.com.

Any notice of any change in payment instructions must be verified by telephone by calling one of the individuals listed below (or any update thereto provided by Synagro in writing) at the corresponding number:

- Jessica Murray (Stahl), Accounting Manager, at Phone: 1-443-917-6971 - Steve Dovidaitis, Controller, at Phone: 1-443-754-0656

0	<
R	00
0	0
Ξ	-
••	μ
7	5
5	0
2	X
×	<b></b>
õ	=
	and the second s
	U
	0
	=
	5
	-1

JUNE 2021 LOAD REPORT

CUST #: 70-NBC110 INV #: 23266

					22.02	% SOLIDS AVG:					25 LOADS TOTAL
	173.15	1572560								W	25 LOADS - WOONSOCKET - TOTALS
RI-PR-00INC-0-NETC-	7.47	66080	Dry Ton	Pound	22.6	9097-02-INC-73 6007444		CAK		9097	100
RI-PR-00INC-0-NETC-	7.14	63740	Dry Ton	Pound	22.41	9097-02-INC-73 6005603	6/29/2021	CAK			ZEDOOD BROV SOIL BLICKLIN DOINT
RI-PR-00INC-0-NETC-	6.71	61000	Dry Ton	Pound	22	9097-02-INC-73 6005705	6/28/2021	CAK			ZEDOOD BEOV SOIL BLICKLIN POINT
RI-PR-00INC-0-NETC-	6.97	62080	Dry Ton	Pound	22.45	9097-02-INC-73 6005702	6/26/2021	CAK			750000 ROV SOIL BUCKIN POINT
RI-PR-00INC-0-NETC-	6.90	62400	Dry Ton	Pound	22.1	9097-02-INC-73 6007191	6/25/2021	CAK			1
RI-PR-00INC-0-NETC-	6.90	62540	Dry Ton	Pound	22.07	9097-02-INC-73 6005699	6/24/2021	CAK			750000 PROV SOIL BUCKLIN POINT
RI-PR-00INC-0-NETC-	6.72	61140	Dry Ton	Pound	21.98	9097-02-INC-73 6005693	6/23/2021	CAK			750000 PROV SOIL BUCKLIN POINT
RI-PR-UUINC-U-NETC-	6.88	62640	Dry Ton	Pound	21.98	9097-02-INC-73 6005695	6/23/2021	CAK			750000 PROV SOIL-BUCKLIN POINT
RI-PR-00INC-0-NETC-	7.10	65140	Dry Ton	Pound	21.79	9097-02-INC-73 6005690	6/21/2021	CAK			750000 PROV SOIL-BUCKLIN POINT
RI-PR-UUINC-U-NETC-	1.29	66880	Dry Ton	Pound	21.79	9097-02-INC-73 6006096	6/21/2021	CAK			750000 PROV SOIL-BUCKLIN POINT
RI-PR-UUINC-U-NETC	0.30	58640	Dry Ion	Pound	21.65	9097-02-INC-73 6007058	6/18/2021	CAK	02 BUCKLIN POINT WWTF		750000 PROV SOIL-BUCKLIN POINT
RIPROUNCOUNCY	0.07	00000	Dry Ion	Pound	21.99	-	6/17/2021	CAK	02 BUCKLIN POINT WWTF		750000 PROV SOIL-BUCKLIN POINT
DI DE DOINC O NETO	17.0	4/300	Dry Ion	Pound	21.99	-	6/16/2021	CAK	02 BUCKLIN POINT WWTF	9097	750000 PROV SOIL-BUCKLIN POINT
DI DD DOINC-0-NETC	0.04	07070	Dry Ion	Pound	21.99	-	6/16/2021	CAK	02 BUCKLIN POINT WWTF	7606	750000 PROV SOIL-BUCKLIN POINT
DI DE MINIC A NETC	1.00	07000	DIV I ON	Pound	22.44	-	6/14/2021	CAK	02 BUCKLIN POINT WWTF	9097	750000 PROV SOIL-BUCKLIN POINT
RI-PR-UUINC-U-INETC.	7 56	072900	Dry Ion	Pound	21.56	-	6/13/2021	CAK	02 BUCKLIN POINT WWTF		750000 PROV SOIL-BUCKLIN POINT
DI DE MINC-0-NETC	1.04	67700	Dry Ion	Pound	21.82	-	6/10/2021	CAK	02 BUCKLIN POINT WWTF	9097	750000 PROV SOIL-BUCKLIN POINT
RI-PR-UDINC-U-INETC	10.00	62840	Dry Ion	Pound	21.74	9097-02-INC-73 6006080	6/9/2021	CAK	02 BUCKLIN POINT WWTF		750000 PROV SOIL-BUCKLIN POINT
RI-PR-UDINC-U-NETC	0.80	62320	Dry Ion	Pound	21.83	-	6/8/2021	CAK	02 BUCKLIN POINT WWTF		750000 PROV SOIL-BUCKLIN POINT
RI-PR-UDINC-U-NETC	7.49	00899	Dry Ton	Pound	22.42	-	6/7/2021	CAK			750000 PROV SOIL-BUCKLIN POINT
RI-PR-UUINC-U-NETC-	7.81	70460	Dry Ton	Pound	22.17	9097-02-INC-73 6006074	6/5/2021	CAK	02 BUCKLIN POINT WWTF		750000 PROV SOIL-BUCKLIN POINT
NH N-00140-0-METO	1.10	1100	DIY I UII	Pound	21.8	9097-02-INC-73 6006910	6/4/2021	CAK	02 BUCKLIN POINT WWTF	9097 (	750000 PROV SOIL-BUCKLIN POINT
PLEP MINC O-NETC	777	74400		Found	21.96	-	6/3/2021	CAK	02 BUCKLIN POINT WWTF	9097 (	750000 PROV SOIL-BUCKLIN POINT
BI BD MINC O NETC	10.00	00000		Found	21.02	-	6/2/2021	CAK	02 BUCKLIN POINT WWTF	9097 (	750000 PROV SOIL-BUCKLIN POINT
RLPR_00INC_0_NETC-	м ло	60260		Dound	22.03		6/1/2021	CAK	02 BUCKLIN POINT WWTF	9097 (	405801 750000 PROV SOIL-BUCKLIN POINT
RI-PR-NOINC-N-NETC-	7 11	EASED	(Day Tan	Dound	Motual		Loaded	Type	Plant Plant Name	RMS# PI	Project
Where Applied	Billing	Not Woinht	UOM	Ticket	% Solid		Date	Sludge			Internal
LOLOG	INV #.										PROJ: 750000



435 Williams Ct, Suite 100 Baltimore, MD 21220

# INVOICE

Customer	Date	Doc No.
70-NBC110	8/1/2021	23874

Bill To Narragansett Attn: A/P Do One Service Providence F	Road	Constant of the Second	and a second					
Terms	Due Date	PO#		Project				
Net 30	8/31/2021	373081 (J		008365 750000 P	ROV SOIL- UOM	BUCKLIN PO Rate	-	Amount
Plant BUCKLIN PC	DINT WWTP -	Quantity 189.36	Description WOONSOCKET C.	AKE DISPOSAL	Dry Ton	The second se	504.92	95,611.65
	SR/DP.	gen:	630569			Total		\$95,611.65
REMIT TO Synagro Teo PO BOX 136 Albany, NY	12201-1367	ow:		AUG 2 4 20		1	AUG 1	0 2021
Account St Current 314	atement 1-30 D 4,236.96	ays (0.00	31-60 Days	61-90 Days	Over	90 Days 0.00		ount Due \$314,236.96

0.00 0.00 314,236.96 Finance Charges will be applied to Past Due Invoices, For more information please contact Tonya Hoffman at 410-537-6154 or email at thoffman@synagro.com.

Any notice of any change in payment instructions must be verified by telephone by calling one of the individuals listed below (or any update thereto provided by Synagro in writing) at the corresponding number: - Jessica Murray (Stahl), Accounting Manager, at Phone: 1-443-917-6971 - Steve Dovidaitis, Controller, at Phone: 1-443-754-0656

					23.17	% SOLIDS AVG:					25 LOADS TOTAL
	189.36	1634460								ŝ	25 LOADS - WOONSOCKET - TOTALS:
RI-PR-00INC-0-NETC-	7.60	65900	Dry Ton	Pound	23.06	9097-02-INC-73 6008362	7/30/2021	CAK	02 BUCKLIN POINT WWTF	7606	
RI-PR-00INC-0-NETC-	7.79	66980	Dry Ton	Pound	23.27	9097-02-INC-73 6007909	7/29/2021	CAK	02 BUCKLIN POINT WWTF	9097	
RI-PR-00INC-0-NETC-	7.60	65940	Dry Ton	Pound	23.06	9097-02-INC-73 6007905	7/28/2021	CAK	02 BUCKLIN POINT WWTF	9097	- · · ·
RI-PR-00INC-0-NETC-	7.98	00969	Dry Ton	Pound	22.94	9097-02-INC-73 6007903	7/27/2021	CAK	02 BUCKLIN POINT WWTF	7606	
RI-PR-00INC-0-NETC-	7.49	66260	Dry Ton	Pound	22.62	9097-02-INC-73 6007902	7/26/2021	CAK	02 BUCKLIN POINT WWTF	9097	
RI-PR-00INC-0-NETC-	7.90	69820	Dry Ton	Pound	22.62	~	7/23/2021	CAK	02 BUCKLIN POINT WWTF	7606	
RI-PR-00INC-0-NETC-	7.84	67740	Dry Ton	Pound	23.14	~	7/22/2021	CAK	02 BUCKLIN POINT WWTF	7606	
RI-PR-00INC-0-NETC-	7.93	08069	Dry Ton	Pound	22.97	9097-02-INC-73 6007895	7/21/2021	CAK	02 BUCKLIN POINT WWTF	7606	
RI-PR-00INC-0-NETC-	7.94	68040	Dry Ton	Pound	23.34	9097-02-INC-73 6007892	7/20/2021	CAK	02 BUCKLIN POINT WWTF	7606	
RI-PR-00INC-0-NETC-	7.81	67560	Dry Ton	Pound	23.13	9097-02-INC-73 6005737	7/19/2021	CAK	02 BUCKLIN POINT WWTF	9097	
RI-PR-00INC-0-NETC-	7.70	66320	Dry Ton	Pound	23.23	00	7/17/2021	CAK	02 BUCKLIN POINT WWTF	7606	
RI-PR-00INC-0-NETC-	7.05	61540	Dry Ton	Pound	22.91	9097-02-INC-73 6007948	7/16/2021	CAK	02 BUCKLIN POINT WWTF	7606	
RI-PR-00INC-0-NETC-	6.92	59820	Dry Ton	Pound	23.15	9097-02-INC-73 6007946	7/15/2021	CAK	02 BUCKLIN POINT WWTF	2606	
RI-PR-00INC-0-NETC-	7.78	67200	Dry Ton	Pound	23.15	9097-02-INC-73 6007942	7/15/2021	CAK	02 BUCKLIN POINT WWTF	9097	
RI-PR-00INC-0-NETC-	7.01	62080	Dry Ton	Pound	22.57	00	7/13/2021	CAK	02 BUCKLIN POINT WWTF	7606	
RI-PR-00INC-0-NETC-	7.59	67400	Dry Ton	Pound	22.51	9097-02-INC-73 6007364	7/12/2021	CAK	02 BUCKLIN POINT WWTF	7606	
RI-PR-00INC-0-NETC-	7.00	62420	Dry Ton	Pound	22.43	9097-02-INC-73 6005727	7/10/2021	CAK	02 BUCKLIN POINT WWTF	7606	
RI-PR-00INC-0-NETC-	6.77	59600	Dry Ton	Pound	22.7	9097-02-INC-73 6007375	7/9/2021	CAK	02 BUCKLIN POINT WWTF	9097	
RI-PR-00INC-0-NETC-	7.17	62700	Dry Ton	Pound	22.88	9097-02-INC-73 6005720	7/7/2021	CAK	02 BUCKLIN POINT WWTF	9097	
RI-PR-00INC-0-NETC-	8,49	63740	Dry Ton	Pound	26.64	9097-02-INC-73 6005723	7/6/2021	CAK	02 BUCKLIN POINT WWTF	9097	
RI-PR-00INC-0-NETC-	8.73	65540	Dry Ton	Pound	26.64	9097-02-INC-73 6007221	7/6/2021	CAK	02 BUCKLIN POINT WWTF	9097	-
RI-PR-00INC-0-NETC-	7.04	62380	Dry Ton	Pound	22.57	9097-02-INC-73 6007459	7/5/2021	CAK	02 BUCKLIN POINT WWTF	9097	
RI-TR-UDINC-U-NETC-	1.42	65560	Dry Ton	Pound	22.64	9097-02-INC-73 6006973	7/3/2021	CAK	02 BUCKLIN POINT WWTF	9097	
RI-PR-00INC-0-NETC-	7.69	67940	Dry Ton	Pound	22.64	~	7/2/2021	CAK	02 BUCKLIN POINT WWTF	9097	
RI-PR-00INC-0-NETC-	7.11	63300	Dry Ton	Pound	22.46	9097-02-INC-73 6006970	7/1/2021	CAK	02 BUCKLIN POINT WWTF	9097	423118 750000 PROV SOIL-BUCKLIN POINT
Where Applied	Quantity	Net Weight	(Billing)	MON	Actual	Billing Item Code Ticket#	Loaded	Туре	Plant Plant Name	RMS#	ID Project
	Billing		MON	licket	% Solid		9 Date	Sludge			Internal
23874	INV #:										PROJ:750000
70	CUST #:					JULY 2021 LOAD REPORT	JULY 202	,			NBC BUCKLIN POINT

JULY 2021 LOAD REPORT



435 Williams Ct, Suite 100 Baltimore, MD 21220

# INVOICE

Varragansett Ba Attn: A/P Depa Dne Service Ro Providence RI	bad			GRW'. (	6305	40		
erms	Due Date	PO #	A STREET OF A STREET OF A STREET	Project	and the second s	a handride	And Street, St. of St.	
et 30	8/31/2021	373121 (J	ULY 2021)	008364 759097 P	And and a state of the local data	And in case of the local division of the	Internet of the local division	
lant IELDS POINT	WWTP	Quantity 418.14	Description FEILDS POINT - D WOONSOCKET	DISPOSAL -	UOM Dry Ton	Rate	504.92	Amount 211,127.25
IELDS POINT	WWTP	14.85	FEILDS POINT - S WOONSOCKET	CUM -	Dry Ton		504.92	7,498.06
					1		1	
			-			Total		\$218,625.31
Please note ne	ew remittance be	low:	PA AUG BY:	2 4 2021 <b>B</b>		Total		\$218,625.31
Please note ne REMIT TO Synagro Techn 20 BOX 1367 Albany, NY 122	ologies, Inc	low:	AUG			Total	0	\$218,625.31 P/G
REMIT TO Synagro Techn O BOX 1367 Albany, NY 122 Account State	ologies, Inc 201-1367 ement		AUG BY:	D	E	M-	Bag	P/10
EMIT TO Synagro Techn O BOX 1367 Ibany, NY 122	ologies, Inc 201-1367 ement 1-30 [		AUG	61-90 Days	E	Total	Contraction of the local division of the loc	

at the corresponding number:
Jessica Murray (Stahl), Accounting Manager, at Phone: 1-443-917-6971
Steve Dovidaitis, Controller, at Phone: 1-443-754-0656

AUG 0 6 2021 ACCOUNTING



435 Williams Ct, Suite 100 Baltimore, MD 21220

### INVOICE

Customer	Date	Doc No.
70-NBC110	8/10/2021	23886

Bill To Iarragansett E Attn: A/P Dep One Service R Providence R1	oad						
erms	Due Date	PO#		Project		A REAL PROPERTY AND A REAL	A REAL PROPERTY AND ADDRESS OF
let 30	9/9/2021	373081 (J	JLY 2021) ADD	008365 750000 P	and the local division of the local division		
Plant	the second s	Quantity	Description		UOM	Rate 504.92	Amount 7,599.05
BUCKLIN POI	NT WWTP	15.05	WOONSOCKET C	AKE DISPOSAL	Dry Ton	504.92	7,399.03
					99	lotal .	\$7,599.05
		PA	D,	POF	#373	793	0
Please note n	-	D	1 2021 A	OK	TO PAP	und	.81019
					Pariseault	FL	
REMIT TO			and the second se	Date		and the state of the	
				Second Second			
REMIT TO Synagro Techi PO BOX 1367	201-1367			Transformer and the			
REMIT TO Synagro Techr PO BOX 1367 Albany, NY 12	201-1367	ays	81-60 Days	61-90 Days	Over 9	0 Days Am	ount Due \$321,836.0

please contact Tonya Hoffman at 410-537-6154 or email at thoffman@synagro.com.

Any notice of any change in payment instructions must be verified by telephone by calling one of the individuals listed below (or any update thereto provided by Synagro in writing) at the corresponding number: - Jessica Murray (Stahl), Accounting Manager, at Phone: 1-443-917-6971

47 53480

RECEIVED

AUG 1 0 2021

ACCOUNTING

Synagro Northeast, LLC Ass Williams Ct, Suite 100 Baltimore, MD 21220	Invoice <u> Lustomer</u> Date Doc No. 10-NBC110 9/16/2021 24602 CH# 373793
TermsDue DatePO #Net 3010/16/2021373081 (AUG 2021)PlantQuantityDescriptionBUCKLIN POINT WWTP198.05WOONSOCKET CAKE DISF	Project 008365 750000 PROV SOIL-BUCKLIN POINT UOM Rate Amount POSAL Dry Ton 504.92 99,999.41
Please note new remittance info below:	AID OCT 0 5 2021

Finance Charges will be applied to Past Due Invoices, For more information please contact Tonya Hoffman at 410-537-6154 or email at thoffman@synagro.com. Any notice of change in payment instructions must be verified by telephone by calling the Accounting Manager, Jessica Murray (Stahl) at +1-443-917-6971 (or any update thereto provided by Synagro in writing).

Account Statement					
Current	1-30 Days	31-60 Days	61-90 Days	Over 90 Days	Acct Balance
99,999.41	0.00	0.00	0.00	0.00	\$99,999.41

NBC - BUCKLIN POINT PROJ: 750000				AUGUS	AUGUST 2021 LOAD REPORT	EPORT					CUST #: INV #:	70-NBC110 24602
Internal			sludge	12.42	Date		% Solid	1 Holdet	MON		Filing	
Project	RMS#	Plant Plant Name	Type		Loaded Billing Item Code	ie Ticket#	Actual	MOU	(Billing)	Net Weight	Quantity	Where Applied
UCKLIN POINT	2097	02 BUCKLIN POINT WWT	ш	K 8/2/2021	2021 9097-02-INC-73	3 6007913	23.07	Pound	Dry Ton	66960	7.72	RI-PR-00INC-0-NETC-
	2097	02 BUCKLIN POINT WWT	WTF CAK	K 8/3/2021	2021 9097-02-INC-73	3 6007915	23.38	Pound	Dry Ton	62900	7.35	RI-PR-00INC-0-NETC-
-	79097	02 BUCKLIN POINT WWT	WTF CAK	K 8/4/2021	2021 9097-02-INC-73	3 6007916	23.65	Pound	Dry Ton	65300	7.72	RI-PR-00INC-0-NETC-
750000 PROV SOIL-BUCKLIN POINT	2007	02 BUCKLIN POINT WWTI	WTF CAK	K 8/5/2021	2021 9097-02-INC-73	73 6007920	24.18	Pound	Dry Ton	63540	7.68	RI-PR-00INC-0-NETC-
750000 PROV SOIL-BUCKLIN POINT	2097	02 BUCKLIN POINT WWTI		K 8/6/2021	2021 9097-02-INC-73	73 6008495	23.85	Pcund	Dry Ton	63680	7.59	RI-PR-00INC-0-NETC-
750000 PROV SOIL-BUCKLIN POINT	2007	02 BUCKLIN POINT WWT		K 8/7/2021	2021 9097-02-INC-73	73 6007923	23.54	Pound	Dry Ton	58600	6.90	RI-PR-00INC-0-NETC-
750000 PROV SOIL-BUCKLIN POINT	2007	02 BUCKLIN POINT WWT		K 8/9/2021	2021 9097-02-INC-73	3 6007925	23.46	Pound	Dry Ton	66580	7.81	RI-PR-00INC-0-NETC-
750000 PROV SOIL-BUCKLIN POINT	2097		ц	K 8/10/2021	2021 9097-02-INC-73	73 6007928	23.52	Pound	Dry Ton	66620	7.84	RI-PR-00INC-0-NETC-
	7606	0.000	ш	K 8/11/2021	2021 9097-02-INC-73	73 6007930	23.1	Pound	Dry Ton	68800	7.95	RI-PR-00INC-0-NETC-
750000 PROV SOIL-BUCKLIN POINT	10097	100	11		8/13/2021 9097-02-INC-73	73 6008732	23.64	Pound	Dry Ton	64476	7.62	RI-PR-00INC-0-NETC-
750000 PROV SOIL-BUCKLIN POINT	79097	-	ц		8/14/2021 9097-02-INC-73	73 6008740	22.44	Pound	Dry Ton	56140	6.30	RI-PR-00INC-0-NETC-
750000 PROV SOIL-BUCKLIN POINT	2097	1000		10	8/16/2021 9097-02-INC-73	73 6008514	23.27	Pound	Dry Ton	64716	7.53	RI-PR-00INC-0-NETC-
750000 PROV SOIL-BUCKLIN POINT	2007	1.773			8/17/2021 9097-02-INC-73	73 6008742	24.1	Pound	Dry Ton	67880	8.18	RI-PR-00INC-0-NETC-
750000 PROV SOIL-BUCKLIN POINT	2007	02 BUCKLIN POINT WWT	ш		8/18/2021 9097-02-INC-73	73 6008744	23.4	Pound	Dry Ton	66660	7.80	RI-PR-00INC-0-NETC-
750000 PROV SOIL-BUCKLIN POINT	2007	02 BUCKLIN POINT WWTI	WTF CAK		8/18/2021 9097-02-INC-73	73 6008524	23.4	Pound	Dry Ton	64746	7.58	RI-PR-00INC-0-NETC-
750000 PROV SOIL-BUCKLIN POINT	2007	02 BUCKLIN POINT WWTI			8/20/2021 9097-02-INC-73	73 6008749	24.02	Pound	Dry Ton	64746	7.78	RI-PR-00INC-0-NETC-
750000 PROV SOIL-BUCKLIN POINT	79097	02 BUCKLIN POINT WWTI		100	8/20/2021 9097-02-INC-73	73 6008746	24.02	Pound	Dry Ton	67820	8.15	RI-PR-00INC-0-NETC-
750000 PROV SOIL-BUCKLIN POINT	79097				8/21/2021 9097-02-INC-73	73 6008752	23.54	Pound	Dry Ton	68780	8.10	RI-PR-00INC-0-NETC-
750000 PROV SOIL-BUCKLIN POINT	79097	02 BUCKLIN POINT WWTI			8/23/2021 9097-02-INC-73	73 6008755	23.57	Pound	Dry Ton	56960	6.71	RI-PR-00INC-0-NETC-
750000 PROV SOIL-BUCKLIN POINT	79097	02 BUCKLIN POINT WWTI			8/24/2021 9097-02-INC-73	73 6008758	23.86	Pound	Dry Ton	63540	7.58	RI-PR-00INC-0-NETC-
750000 PROV SOIL-BUCKLIN POINT	2007	02 BUCKLIN POINT WWTI			8/26/2021 9097-02-INC-73	73 6008761	23.43	Pound	Dry Ton	77340	9.06	RI-PR-00INC-0-NETC-
750000 PROV SOIL-BUCKLIN POINT	10097	02 BUCKLIN POINT WWTI	WTF CAK		8/26/2021 9097-02-INC-73	73 6000443	23.43	Pound	Dry Ton	64716	7.58	RI-PR-00INC-0-NETC-
750000 PROV SOIL-BUCKLIN POINT	7000	02 BUCKLIN POINT WWTI	WTF CAK		8/27/2021 9097-02-INC-73	73 6000445	23.63	Pound	Dry Ton	65200	7.70	RI-PR-00INC-0-NETC-
	2097	02 BUCKLIN POINT WWTI	WTF CAK		8/28/2021 9097-02-INC-73	73 6000452	23.5	Pound	Dry Ton	52300	6.15	RI-PR-00INC-0-NETC-
750000 PROV SOIL-BUCKLIN POINT	79097	02 BUCKLIN POINT WWTI	WTF CAK	<u>.</u>	8/30/2021 9097-02-INC-73	73 6000453	23.44	Pound	Dry Ton	67820	7.95	RI-PR-00INC-0-NETC-
	79097	02 BUCKLIN POINT WWT	WTF CAK		8/31/2021 9097-02-INC-73	73 6000456	23.26	Pound	Dry Ton	66520	7.74	RI-PR-00INC-0-NETC-
26 LOADS - WOONSOCKET - TOTALS:										1683340	198.05	
26 LOADS TOTAL					% SOL	% SOLIDS AVG:	23.53					
								-				

SYN	NAGR	0		INVOICE		
Synagro	O Northeast, o Northeast, ns Ct, Suite 100 MD 21220		E-MAILED 1/14/21	Customer 70-NBC110	Date 9/16/2021	Doc No. 24604
Bill To Narragansett Attn: A/P D One Service Providence I	Road	n: 63071	19			
Terms	Due Date	PO#	Project		And the state of the second	
Net 30	10/16/2021	373121 (AUG 202	1) 008364 759	0097 PROV SOILS-	FIELDS POINT	
Plant	Qu	antity Descriptior	1	UOM	Rate	Amount
FIELDS POINT		Man and a second se	T - DISPOSAL - WOONSOC			4.92 204,512.80
FIELDS POINT	T WWTP	25.64 FEILDS POIN	T - SCUM - WOONSOCKET	Dry Tor	a 504	12,946.15
		l.		IГ	I	



7,458.95

Please note new remittance info below:

Remit To	
Synagro Technologies, Inc PO BOX 1367 Albany, NY 12201-1367	

Finance Charges will be applied to Past Due Invoices, For more information please contact Tonya Hoffman at 410-537-6154 or email

Account Statement						
Current	1-30 Days		31-60 Days	61-90 Days	Over 90 Days	Acct Balance
317,458.36		0.00	0.00	0.00	0.00	\$317,458.36

NBC - FIELDS POINT PROJ: 759097			٩	UGUST 2	AUGUST 2021 LOAD REPORT	ORT					CUST #: INV #:	70-NBC110 24604
Internal			Sludge	Date			% Solid				Billing	
	RMS#	÷	Type	Loaded	Billing Item Code	Ticket#	Actual			Net Weight	Quantity	Where Applied
444191 759097 PROV SOILS-FIELDS POINT	1606	01 FIELDS POINT WWIF	CAK	1/202/1/8	909/-01-INC-/3	6005330	23.95		Dry Ton	54400	6 51	RI-PR-00INC-0-NETC-
759097 PROV SOILS-FIELDS FOINT	1606		CAK	8/2/2021	9097-01-INC-73	6005341	19.98		Dry Ton	57900	5.78	RI-PR-00INC-0-NETC-
	2606		CAK	8/2/2021	9097-01-INC-73	6005342	19.98	Pound [	Dry Ton	62480	6.24	RI-PR-00INC-0-NETC-
1.	2606	01 FIELDS POINT WWTF	CAK	8/3/2021	9097-01-INC-73	6005344	21.4	1	Dry Ton	56780	6.08	RI-PR-00INC-0-NETC-
. 1	2007		CAK	8/3/2021	9097-01-INC-73	6005343	21.4		Dry Ton	61360	6.57	RI-PR-00INC-0-NETC-
	2007		CAK	8/4/2021	9097-01-INC-73	6005345	22.03		Dry Ton	56660	6.24	RI-PR-00INC-0-NETC-
1	2606		CAK	8/4/2021	9097-01-INC-73	6005346	22.03		Ury Ion	52600	5.79	KI-PK-UUINC-U-NETC-
759097 PROV SOILS-FIELDS POINT	2007		CAK	8/5/2021	9097-01-INC-73	6005348	21.64		Dry Ton	59660	6.46	RI-PR-00INC-0-NETC-
	2606	01 FIELDS POINT WWTF	CAK	8/5/2021	9097-01-INC-73	6005347	21.64		Dry Ton	58520 64940	6.33 6.60	RI-PR-00INC-0-NETC-
	1808		CAN	1707/0/0	0007 04 INC-/3	0000048	+0.12	Dound	Day Ton	01040	6 1 E	DI DD DOINC O NETC
444205 / 5909/ PROV SOILS-FIELUS POINT	1606	01 FIELUS POINT WWTF	CAK	8/6/2021	9097-01-INC-73	6005350	22.09		Drv Ton	58700	6.48	RI-PR-00INC-0-NETC-
	2606		CAK	8/7/2021	9097-01-INC-73	6005352	20.86	1	Dry Ton	60260	6.29	RI-PR-00INC-0-NETC-
	2606		CAK	8/8/2021	9097-01-INC-73	6005354	23.55		Dry Ton	58700	6.91	RI-PR-00INC-0-NETC-
	2606		CAK	8/8/2021	9097-01-INC-73	6005353	23.55	- 1	Dry Ton	61220	7.21	RI-PR-00INC-0-NETC-
	2606		CAK	8/9/2021	9097-01-INC-73	6005355	24.03		Ury Ton	58640	<0./	RI-PR-00INC-0-NETC-
- 1	2606		CAK	8/9/2021	9097-01-INC-/3	6005356	24.03	- 1	Ury Ion	91/60	0.94	KI-PR-UDINC-U-NETC-
759097 PROV SOILS-FIELDS POINT	2007		CAK	8/10/2021	9097-01-INC-73	6005357	24.17	1	Dry Ton	53680	6.49	RI-PR-00INC-0-NETC-
759097 PROV SOILS-FIELDS POINT	2007		CAK	8/11/2021	9097-01-INC-73	6005360	22.43		Dry Ton	60660	6.80	RI-PR-00INC-0-NETC-
759097 PROV SOILS-FIELDS POINT	2606		CAK	8/11/2021	9097-01-INC-73	6005358	22.43		Dry Ton	56260	6.31 - 25	RI-PR-00INC-0-NETC-
. 1	2606		CAK	8/11/2021	9097-01-INC-73	6005359	22.43		Dry Ton	62720	7.03	RI-PR-00INC-0-NETC-
	2007		CAK	8/12/2021	9097-01-INC-73	6005361	21.57		Dry Ton	66180	7.14	RI-PR-00INC-0-NETC-
	2606		CAK	8/12/2021	9097-01-INC-73	6005362	21.57	- 1	Dry Ton	58559	6.32	RI-PR-00INC-0-NETC-
	1606		CAK	8/13/2021	909/-01-INC-/3	6005363	52	punod	Dry Ton	61660 E8660	67.9	PLPR-00INC-0-NETC-
448312 759097 PROV SOILS-FIELDS POINT	1808	01 FIELDS FOINT WWY F	CAN	1202/01/0	0007 01 INC 72	RUDSO4	22.03		Dry Ton	58550	6 45	RLPR-DDINC-0-NETC-
	1808		CAK	8/15/2021	9097-01-INC-73	6005366	23.93		Dry Ton	58559	7.01	RI-PR-00INC-0-NETC-
759097 PROV SOILS-FIELDS POINT	20097		CAK	8/15/2021	9097-01-INC-73	6005367	23.93		Dry Ton	58888	7.05	RI-PR-00INC-0-NETC-
	79097	01 FIELDS POINT WWTF	CAK	8/16/2021	9097-01-INC-73	6005369	20.76	Pound [	Dry Ton	58888	6.11	RI-PR-00INC-0-NETC-
759097 PROV SOILS-FIELDS POINT	79097		CAK	8/16/2021	9097-01-INC-73	6005368	20.76	1	Dry Ton	58888	6.11	RI-PR-00INC-0-NETC-
	79097		CAK	8/17/2021	9097-01-INC-73	6005370	21.08		Dry Ton	22840	2.41	RI-PR-00INC-0-NETC-
759097 PROV SOILS-FIELDS POINT	2007		CAK	8/17/2021	9097-01-INC-73	6005371	21.08		Ury Ion	66/20	/.03	RI-PR-00INC-0-NETC
750097 PROV SOILS-FIELDS POINT	1606	01 FIELDS POINT WWIF	CAK	1202/81/8	909/-01-INC-/3	6005373 6006373	20.0	Dound I	Dry Ton	07100	0.00 6 56	RI-PR-00INC-0-INETC-
	1808		NAC NAC	0/ 10/202101 /0	0007-01-INC-73	6006373	20.5		Dry Ton	62020	6.36	RI-PR-DOINC-D-NETC-
759097 PROV SOILS-FIFLDS FOINT	1000		CAK	8/19/2021	9097-01-INC-73	6005376	20.58	1	Dry Ton	53280	5.48	RI-PR-00INC-0-NETC-
	2007		CAK	8/19/2021	9097-01-INC-73	6005377	20.58		Dry Ton	65660	6.76	RI-PR-00INC-0-NETC-
	79097		CAK	8/19/2021	9097-01-INC-73	6005375	20.58	Pound [	Dry Ton	57080	5.87	RI-PR-00INC-0-NETC-
454599 759097 PROV SOILS-FIELDS POINT	1606	01 FIELDS POINT WWTF	CAK	8/20/2021	9097-01-INC-73	6005380	20.77	Pound	Dry Ton	61020	6.34	RI-PR-00INC-0-NETC-
	2097		CAK	8/20/2021	9097-01-INC-73	6005378	20.77		Dry Ton	63720	6.62	RI-PR-00INC-0-NETC-
759097 PROV SOILS-FIELDS POINT	1606		CAK	8/20/2021	9097-01-INC-73	6005379	20.77		Dry Ton	39900	4.14	RI-PR-00INC-0-NETC-
759097 PROV SOILS-FIELDS POINT	2000	01 FIELDS POINT WWTF	CAK	8/21/2021	9097-01-INC-73	6005382 6005381	21.8 21.8	pund	Dry Ton	58888 52840	6.42 5.76	RI-PR-00INC-0-NETC-
	1808		CAR	8/22/2021	9097-01-INC-73	6005383	21 98		Dry Ton	51320 61320	6 74	RI-PR-00INC-0-NETC-
759097 PROV SOILS-FIELDS POINT	1606		CAK	8/22/2021	9097-01-INC-73	6005384	21.98		Dry Ton	56200	6.18	RI-PR-00INC-0-NETC-
1								1				

RI-PR-00INC-0-NETC- RI-PR-00INC-0-NETC-	9.77 9.77	4000 4000	n Dry Ton n Dry Ton	Gallon Gallon	58.57 58.57	760 098	9097-01-INC-SCUM 9097-01-INC-SCUM	8/5/2021 8/5/2021	LIQ	01 FIELDS POINT WWTF 01 FIELDS POINT WWTF		444026 759097 PROV SOILS-FIELDS POINT 9097 444027 759097 PROV SOILS-FIELDS POINT 9097
					21.70	S AVG:	% SOLIDS AVG:					64 LOADS TOTAL
	405.04	3/36//9									ALS:	64 LOADS - CAK - WOONSOCKET - TOTALS:
RI-PR-00INC-0-NETC-	6.49	62980	d Dry Ton	Pound	20.62	6000802	9097-01-INC-73	8/31/2021	CAK	FIELDS POINT WWTF	7 0	462219 759097 PROV SOILS-FIELDS POINT 9097
RI-PR-00INC-0-NETC-	6.75	65420		Pound	20.62	6000801	9097-01-INC-73	8/31/2021	CAK	I FIELDS POINT WWTF	7 0	462218 759097 PROV SOILS-FIELDS POINT 9097
RI-PR-00INC-0-NETC-	6.23	62340		Pound	20	6005400	9097-01-INC-73	8/30/2021	CAK	I FIELDS POINT WWTF	7 0	462216 759097 PROV SOILS-FIELDS POINT 9097
RI-PR-00INC-0-NETC-	6.44	64420	d Dry Ton	Pound	20	6005399	9097-01-INC-73	8/30/2021	CAK	I FIELDS POINT WWTF	0 2	462215 759097 PROV SOILS-FIELDS POINT 9097
RI-PR-00INC-0-NETC-	6.47	64900		Pound	19.93	6005398	9097-01-INC-73	8/29/2021	CAK	I FIELDS POINT WWTF	7 0	459153 759097 PROV SOILS-FIELDS POINT 9097
RI-PR-00INC-0-NETC-	6.42	64420	d Dry Ton	Pound	19.93	6005397	9097-01-INC-73	8/29/2021	CAK	I FIELDS POINT WWTF	0 1	459152 759097 PROV SOIL S-FIELDS POINT 9097
RI-PR-00INC-0-NETC-	4.35	45940	d Dry Ton	Pound	18.93	6005396	9097-01-INC-73	8/28/2021	CAK	FIELDS POINT WWTF	7 0	459151 759097 PROV SOIL S-FIEL DS POINT 9097
RI-PR-00INC-0-NETC-	7.22	67180	d Dry Ton	Pound	21.5	6005395	9097-01-INC-73	8/27/2021	CAK	<b>FIELDS POINT WWTF</b>	0 2	459150 759097 PROV SOILS-FIFLIDS POINT 9097
RI-PR-00INC-0-NETC-	6.25	58177		Pound	21.5	6005394	9097-01-INC-73	8/27/2021	CAK	I FIELDS POINT WWTF	0 2	
RI-PR-00INC-0-NETC-	6.64	59100		Found	22.48	6005392	9097-01-INC-73	8/26/2021	CAK	FIELDS POINT WWTF	-0 L	Argata7 750007 PROV SOIL S-FIFL DS POINT 9097
RI-PR-00INC-0-NETC-	7.21	64140		Pound	22.48	6005393		8/26/2021	CAK	FIELDS POINT WWTF	0 2	
RI-PR-00INC-0-NETC-	1.35	11840		Pound	22.87	6005391		8/25/2021	CAK	FIELDS POINT WWTF	.0 .2	
RI-PR-00INC-0-NETC-	6.65	58177		Pound	22.87	6005389	9097-01-INC-73	8/25/2021	CAK	I FIELDS POINT WWTF	0.2	
RI-PR-00INC-0-NETC-	8.05	70400		Pound	22.87	6005390	9097-01-INC-73	8/25/2021	CAK	I FIELDS POINT WWTF	7 0	1
RI-PR-00INC-0-NETC-	6.16	59300	d Dry Ton	Pound	20.78	6005387	9097-01-INC-73	8/24/2021	CAK	I FIELDS POINT WWTF	0 2	
RI-PR-00INC-0-NETC-	6.05	58177	d Dry Ton	Pound	20.78	6005388	9097-01-INC-73	8/24/2021	CAK	I FIELDS POINT WWTF	7 0	AG0116 750007 PROV SOILS-FIFL DS POINT 9097
RI-PR-00INC-0-NETC-	6.61	61100	d Dry Ton	Pound	21.63	6005386	9097-01-INC-73	8/23/2021	CAK	I FIELDS POINT WWTF		459114 759097 PROV SOILS-FIFL DS POINT 9097
RI-PR-00INC-0-NETC-	6.77	62620	d Dry Ton	Pound	21.63	6005385	9097-01-INC-73	8/23/2021	CAK	01 FIFLDS POINT WWTF		AG011* 750007 DROV SOIL S. FIFL DS POINT 9097

				43.91		% SOLIDS AVG:				4 LOADS TOTAL	
	25.64	13000							ŝ	4 LOADS - SCUM - WOONSOCKET - TOTALS:	
KI-PK-00INC-0-NETC-	0.99	2500	allon Dry Ton			/12/2021 9097-01-INC-SCUM	8	01 FIELDS POINT WWTF LIQ	01	447462 759097 PROV SOILS-FIELDS POINT 9097	44
	5.11	2500	allon Dry Ton			8/6/2021 9097-01-INC-SCUM	LIQ 8/6/	01 FIELDS POINT WWTF 1	01	444028 759097 PROV SOILS-FIELDS POINT 9097	44
ladaa	9,77	4000	Gallon Dry Ton	58.57 G	860		LIQ 8/5/	01 FIELDS POINT WWTF 1	10	444027 759097 PROV SOILS-FIELDS POINT 9097	444
	711	4000	allon Ury Ion			8/5/2021 9097-01-INC-SCUM		01 FIELDS POINT WWTF LIQ	01	444026 759097 PROV SOILS-FIELDS POINT 9097	444

SYN		$\bigcirc$		INVOICE		
Synagro	Northeast, Ct, Suite 100			Customer 70-NBC110	Date 10/7/2021	Doc No. 25172
Bill To Narragansett I Attn: A/P Dej One Service R Providence R	load	373793		Graib	30829	
Terms Net 30	Due Date	PO #	Project	0000 PROV SOIL-I	BUCKLIN POIN	T
Plant BUCKLIN POIN	Qua	antity Description 156.12 WOONSOCKET CAKE DI	the state of the s	UOM Dry To	Rate	Amount 04.92 78,828.11
47	53480				Invoice Total	\$78,828.11
Please note ne Remit To Synagro Techr PO BOX 1367 Albany, NY 123	ew remittance info l nologies, Inc 201-1367	pelow:	PAID BY:	PAIL OCT 26 202	D-PA-D	
at thoffman@s Any notice of c	synagro.com. change in payment	to Past Due Invoices, For more in instructions must be verified by t ite thereto provided by Synagro ir	elephone by c			

Account Statement						
Current	1-30 Day	s	31-60 Days	61-90 Days	Over 90 Days	Acct Balance
396,286.47		0.00	0.00	0.00	0.00	\$396,286.47

#### NBC BUCKLIN POINT PROJ: 750000

#### SEPT 2021 LOAD REPORT

Internal				and the second state of the second states of the	Sludge	Date			% Solid	Ticket	UOM :
ID	Project	RMS#	Plant	Plant Name	Туре	Loaded	Billing Item Code	Ticket#	Actual	UOM	(Billing)
464733	750000 PROV SOIL-BUCKLIN POINT	9097	02	BUCKLIN POINT WWTF	CAK	9/1/2021	9097-02-INC-73	6000457	23.26	Pound	Dry Ton
464735	750000 PROV SOIL-BUCKLIN POINT	9097	02	BUCKLIN POINT WWTF	CAK	9/2/2021	9097-02-INC-73	6000458	24.04	Pound	Dry Ton
465239	750000 PROV SOIL-BUCKLIN POINT	9097	02	BUCKLIN POINT WWTF	CAK	9/3/2021	9097-02-INC-73	6000459	23.89	Pound	Dry Ton
467028	750000 PROV SOIL-BUCKLIN POINT	9097	02	BUCKLIN POINT WWTF	CAK	9/4/2021	9097-02-INC-73	6001007	22.44	Pound	Dry Ton
465240		9097	02	BUCKLIN POINT WWTF	CAK	9/6/2021	9097-02-INC-73	6000460	22.91	Pound	Dry Ton
467030	750000 PROV SOIL-BUCKLIN POINT	9097	02	BUCKLIN POINT WWTF	CAK	9/7/2021	9097-02-INC-73	6000461	24.1	Pound	Dry Ton
467031	750000 PROV SOIL-BUCKLIN POINT	9097	02	BUCKLIN POINT WWTF	CAK	9/8/2021	9097-02-INC-73	6008538	23.35	Pound	Dry Ton
467034	750000 PROV SOIL-BUCKLIN POINT	9097	02	BUCKLIN POINT WWTF	CAK	9/9/2021	9097-02-INC-73	6008540	23.31	Pound	Dry Ton
467035	750000 PROV SOIL-BUCKLIN POINT	9097	02	BUCKLIN POINT WWTF	CAK	9/10/2021	9097-02-INC-73	6008542	23.72	Pound	Dry Ton
467036	750000 PROV SOIL-BUCKLIN POINT	9097	02	BUCKLIN POINT WWTF	CAK	9/11/2021	9097-02-INC-73	6008545	23.48	Pound	Dry Ton
470353		9097	02	BUCKLIN POINT WWTF	CAK	9/13/2021	9097-02-INC-73	6008546	23.24	Pound	Dry Ton
470354		9097	02	BUCKLIN POINT WWTF	CAK	9/14/2021	9097-02-INC-73	6008547	23.55	Pound	Dry Ton
471756		9097	02	BUCKLIN POINT WWTF	CAK	9/15/2021	9097-02-INC-73	6008549	23.48	Pound	Dry Ton
471757	750000 PROV SOIL-BUCKLIN POINT	9097	02	BUCKLIN POINT WWTF	CAK	9/16/2021	9097-02-INC-73	6001325	23.67	Pound	Dry Ton
471758		9097	02	BUCKLIN POINT WWTF	CAK	9/17/2021	9097-02-INC-73	6001326	21.81	Pound	Dry Ton
474056		9097	02	BUCKLIN POINT WWTF	CAK	9/18/2021	9097-02-INC-73	6001328	22.37	Pound	Dry Ton
474057	750000 PROV SOIL-BUCKLIN POINT	9097	02	BUCKLIN POINT WWTF	CAK	9/20/2021	9097-02-INC-73	6001329	22.51	Pound	Dry Ton
476327	750000 PROV SOIL-BUCKLIN POINT	9097	02	BUCKLIN POINT WWTF	CAK	9/22/2021	9097-02-INC-73	6001333	22.49	Pound	Dry Ton
476328	750000 PROV SOIL-BUCKLIN POINT	9097	02	BUCKLIN POINT WWTF	CAK	9/23/2021	9097-02-INC-73	6001335	23.2	Pound	Dry Ton
476329		9097	02	BUCKLIN POINT WWTF	CAK	9/24/2021	9097-02-INC-73	6001337	22.45	Pound	Dry Ton
481986		9097	02	BUCKLIN POINT WWTF	CAK	9/27/2021	9097-02-INC-73	6001906	22.65	Pound	Dry Ton
481991	750000 PROV SOIL-BUCKLIN POINT	9097	02	BUCKLIN POINT WWTF	CAK	9/29/2021	9097-02-INC-73	6001908	22.53	Pound	Dry Ton
481992			02	BUCKLIN POINT WWTF	CAK	9/30/2021	9097-02-INC-73	6001911	23.19	Pound	Dry Ton
	23 LOADS - WOONSOCKET - TOTAL	.s:									

23 LOADS TOTAL

% SOLIDS AVG: 23.11



435 Williams Ct, Suite 100 Baltimore, MD 21220

# INVOICE

Customer	Date	Doc No.
70-NBC110	10/8/2021	25175

Narragansett Attn: A/P D One Service Providence I	Road			Gn	n:630	F88	
Terms	Due Date	PO	#	Project			
Net 30	11/7/2021	3731	21 (SEPT 2021)	008364 759097 PR	OV SOILS-FIELI	DS POINT	
Plant	Qua	antity	Description		UOM	Rate	Amount
FIELDS POINT	r wwtp	322.21	FEILDS POINT - DISP	OSAL - WOONSOCKET	Dry Ton	504.92	162,690.27
FIELDS POINT	r wwtp	8.81	FEILDS POINT - SCUN	A - WOONSOCKET	Dry Ton	504.92	4,448.35
	I		1			i	

Please note new remittance info below:

Remit To	
Synagro Technologies, Inc PO BOX 1367 Albany, NY 12201-1367	



Finance Charges will be applied to Past Due Invoices, For more information please contact Tonya Hoffman at 410-537-6154 or email at thoffman@synagro.com. Any notice of change in payment instructions must be verified by telephone by calling the Accounting Manager, Jessica Murray (Stahl) at +1-443-917-6971 (or any update thereto provided by Synagro in writing).

Account Statement						
Current	1-30 Days		31-60 Days	61-90 Days	Over 90 Days	Acct Balance
245,966.73		0.00	0.00	0.00	0.00	\$245,966.73

NBC - FIELDS POINT PROJ: 759097				SEPT	SEPT 2021 LOAD REPORT	PORT				0	CUST #: INV #:	70-NBC110 25175
Droiect	RMS# P	Plant Name	Sludge	Date	Billing Item Code	Ticket#	% Solid Actual	Ticket	NOM (Billing)	Net Weight	Billing Quantity	Where Applied
				9/1/2021	9097-01-INC-73	6000803	20.22	Pound	Dry Ton	61880	6.26 5 00	RI-PR-00INC-0-NETC-
		01 FIELDS POINT WWTF	SIS	9/1/2021	909/-01-INC-/3	6000804 6000805	22.02	Pound	Dry Ton	58400	6.71	RI-PR-00INC-0-NETC-
464738 759097 PROV SOILS-FIELUS POINT 8	1808			9/2/2021	9097-01-INC-73	6000806	22.99	Pound	Dry Ton	60680	6.98	RI-PR-00INC-0-NETC-
			CA	9/3/2021	9097-01-INC-73	6000807	22.53	Pound	Dry Ton	56160	6.33	RI-PR-00INC-0-NETC-
			CA	9/4/2021	9097-01-INC-73	6000809	21.17	Pound	Dry Ton	37060	3.92	RI-PR-00INC-0-NETC-
			GA	9/4/2021	9097-01-INC-73	6000808	21.17	Pound	Dry Ton	090840	7.03	RI-PR-UNINC-U-INETC-
			SIG	9/4/2021	909/-01-INC-/3	6000811	10 12	Poind	Dry Ton	60000	5.74	RI-PR-00INC-0-NETC-
464743 759097 PROV SOILS-FIELDS POINT 5	9097	01 FIELDS POINT WWIF	E CAK	9/6/2021	9097-01-INC-73	6000812	19.15	Pound	Dry Ton	53800	5.15	RI-PR-00INC-0-NETC-
1		01 FIELDS POINT WWTF	S	9/7/2021	9097-01-INC-73	6000813	21.31	Pound	Dry Ton	62340	6.64	RI-PR-00INC-0-NETC-
			CA	9/7/2021	9097-01-INC-73	6000814	21.31	Pound	Dry Ton	54560	5.81	RI-PR-00INC-0-NETC-
		1	CA	9/8/2021	9097-01-INC-73	6000815	20.33	Pound	Dry Ton	61220 energy	6.22	RI-PR-00INC-0-NETC-
			S	9/8/2021	9097-01-INC-73	6000816	20.33	Found	Dov Ton	02000	00.00	DI DD DOINC-0-NETC
		01 FIELDS POINT WWTF	F CAK	9/9/2021	9097-01-INC-73	6000817 6000818	20.15	Pound	Dry Ton	59680	6.01	RI-PR-00INC-0-NETC-
	1606		50	0/10/2021	9097-01-INC-73	6000819	19.93	Pound	Dry Ton	65560	6.53	RI-PR-00INC-0-NETC-
				9/10/2021	9097-01-INC-73	6000820	19.93	Pound	Dry Ton	60760	6.06	RI-PR-00INC-0-NETC-
				9/11/2021	9097-01-INC-73	6000821	21.25	Pound	Dry Ton	65680	6.98	RI-PR-00INC-0-NETC-
			F CAK	9/11/2021	9097-01-INC-73	6000822	21.25	Pound	Dry Ton	65580	6.97	RI-PR-00INC-0-NETC-
				9/12/2021	9097-01-INC-73	6000823	19.33	Pound	Dry Ton	58680	5.67	RI-PR-00INC-0-NETC-
				9/12/2021	9097-01-INC-73	6000824	19.33	Pound	Dry Ton	48520	4.69	RI-PR-00INC-0-NETC-
			F CAK	9/13/2021	9097-01-INC-73	6000825	19.84	Pound	Dry Ton	61320	6.08	RI-PR-00INC-0-NETC-
		01 FIELDS POINT WWTF		9/14/2021	9097-01-INC-73	6000827	20.16	Pound	Dry Ton	60060	6.03 7 1 2	RI-PR-UUING-U-NET C-
			F CAK	9/14/2021	9097-01-INC-73	6000826	20.16	Pound	Dry Ton	67300	7.13 5 53	RI-PR-DOINC-0-NETC-
				1202/91/6	909/-01-INC-73	0700000 5000000	10.2	Dund	Dov Ton	52360	505	RI-PR-00INC-0-NETC-
		01 FIELDS POINT WWIF		1202/01/8	0007-01-INC-73	6000830	19.18	Pound	Dry Ton	62240	5.97	RI-PR-00INC-0-NETC-
471759 759097 PROV SOILS-FIELDS POINT S	1606	01 FIELDS POINT WWTF		9/16/2021	9097-01-INC-73	6000831	19.18	Pound	Dry Ton	66140	6.34	RI-PR-00INC-0-NETC-
759097 PROV SOILS-FIELDS POINT				9/17/2021	9097-01-INC-73	6000833	18.8	Pound	Dry Ton	59700	5.61	RI-PR-00INC-0-NETC-
				9/17/2021	9097-01-INC-73	6000832	18.8	Pound	Dry Ton	65740	6.18	RI-PR-00INC-0-NETC-
				9/18/2021	9097-01-INC-73	6000835	16.73	Pound	Dry 1on	12460	5.17	RI-PR-00INC-U-NETC-
		01 FIELDS POINT WWIF	E CAK	9/10/2021	9097-01-INC-73	6000837	20.63	Pound	Dry Ton	58980	6.08	RI-PR-00INC-0-NETC-
	1606			9/19/2021	9097-01-INC-73	6000838	20.63	Pound	Dry Ton	49400	5.10	RI-PR-00INC-0-NETC-
				9/20/2021	9097-01-INC-73	6000839	19.99	Pound	Dry Ton	50260	5.02	RI-PR-00INC-0-NETC-
	2097			9/20/2021	9097-01-INC-73	6000840	19.99	Pound	Dry Ton	53680	5.37	RI-PR-00INC-0-NETC-
L	2097			9/21/2021	9097-01-INC-73	6000841	19.73	Pound	Dry Ton	52380	5.17	RI-PR-00INC-0-NETC-
	2606			9/21/2021	9097-01-INC-73	6000842	19.13	Pound	Day Ton	28120	3 60	PLPP-DOINC-0-NETC-
	2007			9/22/2021	9097-01-INC-73	6000843 6000844	18.88	Pound	Drv Ton	50800	4.80	RI-PR-00INC-0-NETC-
	9097	01 FIELDS POINT WWIF	F CAK	9/23/2021	9097-01-INC-73	6000846	19 15	Pound	Dry Ton	62340	5.97	RI-PR-00INC-0-NETC-
	1606			9/23/2021	9097-01-INC-73	6000845	19 15	Pound	Dry Ton	55620	5.33	RI-PR-00INC-0-NETC-
476334 759097 PROV SOILS-FIELDS POINT 9	2606			9/24/2021	9097-01-INC-73	6000847	18 04	Pound	Dry Ton	49900	4.50	RI-PR-00INC-0-NETC-
	2007			9/24/2021	9097-01-INC-73	6000848	18 04	Pound	Dry Ton	61860	5.58	RI-PR-00INC-0-NETC-
I	2606			9/25/2021	9097-01-INC-73	6000850	18 28	Pound	Dry Ton	61380 62220	5.61 5.70	RI-PR-00INC-0-NETC-
476336 759097 PROV SOILS-FIELDS POINT	2007	01 FIELDS POINT WWTF	F CAK	9/25/2021	9097-01-INC-73	6000849	10 20	Found	INV 100	07920	01.0	

					: 19.65	% SOLIDS AVG:	S %						56 LOADS TOTAL
	322.21	3281887									s	KET - TOTAL	56 CAKE LOADS - WOONSOCKET - TOTALS
1	FC CCC	1001000	101 112			000000	01-041-10-1000	1707/00/6	NAN	FIELUS FUINT WWIF	5	JANA ANA	481999 759097 PROV SOILS-FIELDS POINT 9097
RI-PR-00INC-0-NETC-	5.93	62660	Dry Ton	Pound	18.91	6000859	9097-01-INC-73	9/30/2021	CAK	01 FIFI DS POINT WW/TF CAK	5	TOUD TINIC	
RI-PR-00INC-0-NEIC	6.03	63780	Dry	Pound	18.91	6000858	9097-01-INC-73	9/30/2021	CAK	01 FIELDS POINT WWTF CAN	01	2606 INIC	281998 759097 PROV SOILS-FIELDS POINT 9097
KI-PR-00INC-0-NETC	76.5	63600	Did	Pound	18.78	6000857	9097-01-INC-73	9/29/2021	CAK	01 FIELDS POINT WWTF CAR	01	7909 TNIC	481997 759097 PROV SOILS-FIELDS POINT 9097
KI-PR-00INC-0-NEIC	5.60	59580	Dry Ton	Pound	18.78	6000856	9097-01-INC-73	9/29/2021	CAK	01 FIELDS POINT WWTF CAN	01	7909 TNIC	481996 759097 PROV SOILS-FIELDS POINT 9097
RI-PR-00INC-0-NEIC	5.81	63540	Dry Ton	Pound	18.3	6000855	9097-01-INC-73	9/28/2021	CAK	01 FIELDS POINT WWTF CAN	01	2606 LNIC	481995 759097 PROV SOILS-FIELDS POINT 9097
KI-PR-00INC-0-NEIC	4.12	45060	Dry Ton	Pound	18.3	6000854	9097-01-INC-73	9/28/2021	CAK	01 FIELDS POINT WWTF CAN	01	2606 LNIC	478838 759097 PROV SOILS-FIELDS POINT 9097
RI-PR-00INC-0-NETC	5.71	60940	Dry Ton	Pound	18.73	6000852	9097-01-INC-73	9/27/2021	CAK	01 FIELDS POINT WWTF CAK	01	2606 LNIC	78836 759097 PROV SOILS-FIELDS POINT 9097
KI-PR-00INC-0-NEIC	5.98	63840	Dry Ton	Pound	18.73	6000853	9097-01-INC-73	9/27/2021	CAK	01 FIELDS POINT WWTF CAN	01	2606 LNIC	478837 759097 PROV SOILS-FIELDS POINT 9097
RI-PR-00INC-0-NETC	5.38	59200		Pound	18.18	6000851	9097-01-INC-73	9/26/2021	CAK	FIELDS POINT WWTF	01	7900 TNIC	(76339 759097 PROV SOILS-FIELDS POINT 9097 01 FIELDS POINT WWTF CAN

467013 759097 PROV SOILS-FIELDS POINT 9097 C 1 SCUM LOAD - WOONSOCKET - TOTAL:	01	01 FIELDS POINT WWTF	LIQ	9/8/2021	9097-01-INC-SCUM	101	60.37	Gallon	Dry Ton	3500 3500	8.81 8.81	RI-PR-00INC-0-NETC-

A DESCRIPTION OF A DESC



435 Williams Ct, Suite 100 Baltimore, MD 21220

Synagro Technologies, Inc PO BOX 1367 Albany, NY 12201-1367

**Bill To** 



Customer	Date	Doc No.
70-NBC110	11/3/2021	25451

Mar

Attn: A/P Dep One Service R	load	+n#	373793		11/2/2	21	
Providence RI	02905	Gr	: (130937				
Terms	Due Date	e PO#	ŧ	Project	i sa in i sai		
Net 30	12/3/2021	37308	1 (OCT 2021)	008365 750000 PROV	SOIL-BUCK	LIN POINT	
Plant		Quantity	Description		UOM	Rate	Amount
BUCKLIN POIN	T WWTP	123.54	WOONSOCKET CAKE DIS	SPOSAL	Dry Ton	0.00	0.00
BUCKLIN POIN	TWWTP	10.09	WATERBURY CAKE DISP	OSAL	Dry Ton	0.00	0.00
BUCKLIN POIN		18.7	OUTSIDE DISPOSAL SITE	- RIRC - CAKE DISPOSAL	Dry Ton	0.00	0.00
BUCKLIN POIN	TT WWTP	152.34	TOTAL DRY TONS - OCTO	DBER 2021	Dry Ton	504.92	76,919.51
	l				<u> </u>		
			PA	ID P	Invoi	ice Total	\$76,919.5
Please note ne	ew remittance in	fo below:	A NOV 2 D BY:	2 3 2021 A D	L		

Finance Charges will be applied to Past Due Invoices, For more information please contact Tonya Hoffman at 410-537-6154 or email

H7 53480

Account Statement					
Current	1-30 Days	31-60 Days	61-90 Days	Over 90 Days	Acct Balance
76,919.51	0.	00 0.00	0.00	0.00	\$76,919.51

0
õ
-
0
ш
70
2
2
12
-
0
ž
Ð
-
~
õ
ž
4
•

CUST #: 70-NBC110 25451

498050 750000 PR 498054 750000 PR 494857 750000 PR 3 LOADS -		499546 750000 PR 495827 750000 PR 2 LOADS -																						
750000 PROV SOIL-BUCKLIN POINT 9097 02 750000 PROV SOIL-BUCKLIN POINT 9097 02 750000 PROV SOIL-BUCKLIN POINT 9097 02 3 LOADS - OUTSIDE DISPOSAL - RIRC - TOTALS:		750000 PROV SOIL-BUCKLIN POINT 9 750000 PROV SOIL-BUCKLIN POINT 9 2 LOADS - WATERBURY - TOTALS:			10	10	10	10	10	10	POINT POINT POINT POINT POINT POINT POINT POINT POINT POINT POINT POINT	POINT POINT POINT POINT POINT POINT POINT POINT POINT POINT POINT POINT POINT	POINT POINT POINT POINT POINT POINT POINT POINT POINT POINT POINT POINT POINT POINT	POINT POINT POINT POINT POINT POINT POINT POINT POINT POINT POINT POINT POINT POINT POINT POINT	POINT POINT POINT POINT POINT POINT POINT POINT POINT POINT POINT POINT POINT	POINT POINT POINT POINT POINT POINT POINT POINT POINT POINT POINT POINT POINT POINT	POINT POINT POINT POINT POINT POINT POINT POINT POINT POINT POINT POINT POINT POINT	POINT POINT POINT POINT POINT POINT POINT POINT POINT POINT POINT POINT POINT POINT POINT POINT	POINT POINT	POINT POINT	POINT POINT POINT POINT POINT POINT POINT POINT POINT POINT POINT POINT POINT POINT POINT POINT POINT POINT	POINT POINT POINT POINT POINT POINT POINT POINT POINT POINT POINT POINT POINT POINT POINT	POINT POINT POINT POINT POINT POINT POINT POINT POINT POINT POINT POINT POINT POINT POINT	Dieet IL-BUCKLIN POINT IL-BUCKLIN POINT IL-BU
9097 02 9097 02 9097 02 <b>C - TOTALS</b> :		9097 02 9097 02	9097 9097	0097 0097	7 600 1097 1097 1097	0097 0097 0097 0097 0097	7606 1032 1032 1032 1032 1032 1032 1032 1032	0097 0097 0097 0097 0097 0097	0097 0097 0097 0097 0097 0097 0097	0097 0097 0097 0097 0097 0097 0097 0097	0097 0097 0097 0097 0097 0097 0097 0097	0097 0097 0097 0097 0097 0097 0097 0097	0097 0097 0097 0097 0097 0097 0097 0097	0097 0097 0097 0097 0097 0097 0097 0097	0097 0097 0097 0097 0097 0097 0097 0097	0097 0097 0097 0097 0097 0097 0097 0097	0097 0097 0097 0097 0097 0097 0097 0097	0097 0097 0097 0097 0097 0097 0097 0097	0097 0097 0097 0097 0097 0097 0097 0097	0097 0097 0097 0097 0097 0097 0097 0097	097 097 0097 0097 0097 0097 0097 0097 0	MMS# P 097 097 097 097 097 097 097 097 097 097	MMS# 10097 0097 0097 0097 0097 0097 0097 0097	MMS# 1 097 097 097 097 0097 0097 0097 0097 00
2 BUCKLIN POINT WWTF 2 BUCKLIN POINT WWTF 22 BUCKLIN POINT WWTF 5:		2 BUCKLIN POINT WWTF 2 BUCKLIN POINT WWTF																					Plant Name BUCKLIN POINT WWTF BUCKLIN POINT WWTF	Plant Name BUCKLIN POINT WWTF BUCKLIN POINT WWTF
F CAK		F CAK																						Sludge Type CAK CAK CAK CAK CAK CAK CAK CAK CAK CAK
10/12/2021 10/13/2021 10/20/2021		10/11/2021 10/11/2021	10/11/2021 10/11/2021	10/31/2021 10/11/2021 10/11/2021	10/21/2021 10/28/2021 10/31/2021 10/11/2021 10/11/2021	10/27/2021 10/27/2021 10/28/2021 10/31/2021 10/11/2021 10/11/2021	10/25/2021 10/26/2021 10/27/2021 10/28/2021 10/31/2021 10/11/2021 10/11/2021	10/23/2021 10/25/2021 10/26/2021 10/27/2021 10/28/2021 10/11/2021 10/11/2021 10/11/2021	10/22/2021 10/23/2021 10/25/2021 10/25/2021 10/26/2021 10/27/2021 10/11/2021 10/11/2021	10/21/2021 10/22/2021 10/23/2021 10/25/2021 10/25/2021 10/26/2021 10/27/2021 10/11/2021 10/11/2021	10/19/2021 10/21/2021 10/22/2021 10/23/2021 10/25/2021 10/25/2021 10/26/2021 10/31/2021 10/11/2021 10/11/2021	10/18/2021 10/19/2021 10/21/2021 10/22/2021 10/22/2021 10/23/2021 10/25/2021 10/26/2021 10/28/2021 10/31/2021 10/11/2021	10/15/2021 10/18/2021 10/19/2021 10/22/2021 10/22/2021 10/23/2021 10/25/2021 10/26/2021 10/26/2021 10/31/2021 10/11/2021	10/14/2021 10/15/2021 10/18/2021 10/21/2021 10/22/2021 10/22/2021 10/23/2021 10/25/2021 10/26/2021 10/28/2021 10/31/2021 10/11/2021	10/8/2021 10/14/2021 10/15/2021 10/18/2021 10/21/2021 10/22/2021 10/22/2021 10/25/2021 10/25/2021 10/28/2021 10/28/2021 10/11/2021	10/71/2021 10/8/2021 10/14/2021 10/15/2021 10/15/2021 10/21/2021 10/22/2021 10/22/2021 10/22/2021 10/25/2021 10/26/2021 10/28/2021 10/11/2021 10/11/2021	10/6/2021 10/7/2021 10/7/2021 10/14/2021 10/14/2021 10/19/2021 10/22/2021 10/22/2021 10/22/2021 10/22/2021 10/25/2021 10/28/2021 10/11/2021 10/11/2021	10/5/2021 10/6/2021 10/7/2021 10/7/2021 10/18/2021 10/14/2021 10/15/2021 10/19/2021 10/22/2021 10/22/2021 10/22/2021 10/28/2021 10/11/2021 10/11/2021	10/4/2021 10/5/2021 10/5/2021 10/7/2021 10/7/2021 10/7/2021 10/14/2021 10/15/2021 10/21/2021 10/22/2021 10/22/2021 10/25/2021 10/25/2021 10/26/2021 10/28/2021 10/11/2021	10/21/2021 10/4/2021 10/5/2021 10/5/2021 10/7/2021 10/12/2021 10/15/2021 10/15/2021 10/15/2021 10/22/2021 10/22/2021 10/22/2021 10/25/2021 10/25/2021 10/25/2021 10/25/2021 10/21/2021 10/11/2021	10/11/2021 10/2/2021 10/2/2021 10/5/2021 10/5/2021 10/12/2021 10/15/2021 10/15/2021 10/15/2021 10/15/2021 10/22/2021 10/22/2021 10/22/2021 10/25/2021 10/25/2021 10/25/2021 10/25/2021 10/11/2021	Date Loaded 10/1/2021 10/2/2021 10/4/2021 10/6/2021 10/6/2021 10/15/2021 10/15/2021 10/15/2021 10/15/2021 10/21/2021 10/22/2021 10/22/2021 10/25/2021 10/25/2021 10/25/2021 10/25/2021 10/21/2021 10/11/2021	Date Loaded 10/1/2021 10/2/2021 10/4/2021 10/6/2021 10/6/2021 10/7/2021 10/15/2021 10/15/2021 10/15/2021 10/15/2021 10/22/2021 10/22/2021 10/22/2021 10/22/2021 10/25/2021 10/25/2021 10/21/2021 10/11/2021	Date Loaded 10/1/2021 10/2/2021 10/6/2021 10/6/2021 10/6/2021 10/7/2021 10/15/2021 10/15/2021 10/15/2021 10/15/2021 10/22/2021 10/22/2021 10/22/2021 10/25/2021 10/25/2021 10/25/2021 10/27/2021 10/11/2021
9097-02-DISP2 9097-02-DISP2 9097-02-DISP2		9097-02-INC-71 9097-02-INC-71	9097-02-INC-71 9097-02-INC-71	9097-02-INC-73 9097-02-INC-71 9097-02-INC-71	9097-02-INC-73 9097-02-INC-73 9097-02-INC-71 9097-02-INC-71	9097-02-INC-73 9097-02-INC-73 9097-02-INC-73 9097-02-INC-71 9097-02-INC-71	9097-02-INC-73 9097-02-INC-73 9097-02-INC-73 9097-02-INC-73 9097-02-INC-71 9097-02-INC-71	9097-02-INC-73 9097-02-INC-73 9097-02-INC-73 9097-02-INC-73 9097-02-INC-73 9097-02-INC-71	9097-02-INC-73 9097-02-INC-73 9097-02-INC-73 9097-02-INC-73 9097-02-INC-73 9097-02-INC-71 9097-02-INC-71	9097-02-INC-73 9097-02-INC-73 9097-02-INC-73 9097-02-INC-73 9097-02-INC-73 9097-02-INC-73 9097-02-INC-71 9097-02-INC-71	9097-02-INC-73 9097-02-INC-73 9097-02-INC-73 9097-02-INC-73 9097-02-INC-73 9097-02-INC-73 9097-02-INC-73 9097-02-INC-71 9097-02-INC-71	9097-02-INC-73 9097-02-INC-73 9097-02-INC-73 9097-02-INC-73 9097-02-INC-73 9097-02-INC-73 9097-02-INC-73 9097-02-INC-71 9097-02-INC-71	9097-02-INC-73 9097-02-INC-73 9097-02-INC-73 9097-02-INC-73 9097-02-INC-73 9097-02-INC-73 9097-02-INC-73 9097-02-INC-73 9097-02-INC-71 9097-02-INC-71	9097-02-INC-73 9097-02-INC-73 9097-02-INC-73 9097-02-INC-73 9097-02-INC-73 9097-02-INC-73 9097-02-INC-73 9097-02-INC-73 9097-02-INC-73 9097-02-INC-71 9097-02-INC-71	9097-02-INC-73 9097-02-INC-73 9097-02-INC-73 9097-02-INC-73 9097-02-INC-73 9097-02-INC-73 9097-02-INC-73 9097-02-INC-73 9097-02-INC-73 9097-02-INC-73 9097-02-INC-71 9097-02-INC-71	9097-02-INC-73 9097-02-INC-73 9097-02-INC-73 9097-02-INC-73 9097-02-INC-73 9097-02-INC-73 9097-02-INC-73 9097-02-INC-73 9097-02-INC-73 9097-02-INC-73 9097-02-INC-73 9097-02-INC-71 9097-02-INC-71	9097-02-INC-73 9097-02-INC-73 9097-02-INC-73 9097-02-INC-73 9097-02-INC-73 9097-02-INC-73 9097-02-INC-73 9097-02-INC-73 9097-02-INC-73 9097-02-INC-73 9097-02-INC-73 9097-02-INC-71 9097-02-INC-71	9097-02-INC-73 9097-02-INC-73 9097-02-INC-73 9097-02-INC-73 9097-02-INC-73 9097-02-INC-73 9097-02-INC-73 9097-02-INC-73 9097-02-INC-73 9097-02-INC-73 9097-02-INC-73 9097-02-INC-73 9097-02-INC-73	9097-02-INC-73 9097-02-INC-73 9097-02-INC-73 9097-02-INC-73 9097-02-INC-73 9097-02-INC-73 9097-02-INC-73 9097-02-INC-73 9097-02-INC-73 9097-02-INC-73 9097-02-INC-73 9097-02-INC-73 9097-02-INC-73 9097-02-INC-73	9097-02-INC-73 9097-02-INC-73 9097-02-INC-73 9097-02-INC-73 9097-02-INC-73 9097-02-INC-73 9097-02-INC-73 9097-02-INC-73 9097-02-INC-73 9097-02-INC-73 9097-02-INC-73 9097-02-INC-73 9097-02-INC-73 9097-02-INC-73 9097-02-INC-71 9097-02-INC-71	9097-02-INC-73 9097-02-INC-73 9097-02-INC-73 9097-02-INC-73 9097-02-INC-73 9097-02-INC-73 9097-02-INC-73 9097-02-INC-73 9097-02-INC-73 9097-02-INC-73 9097-02-INC-73 9097-02-INC-73 9097-02-INC-73 9097-02-INC-73 9097-02-INC-73 9097-02-INC-71	Billing Item Code 9097-02-INC-73 9097-02-INC-73 9097-02-INC-73 9097-02-INC-73 9097-02-INC-73 9097-02-INC-73 9097-02-INC-73 9097-02-INC-73 9097-02-INC-73 9097-02-INC-73 9097-02-INC-73 9097-02-INC-73 9097-02-INC-73 9097-02-INC-73 9097-02-INC-73	Billing Item Code 9097-02-INC-73 9097-02-INC-73 9097-02-INC-73 9097-02-INC-73 9097-02-INC-73 9097-02-INC-73 9097-02-INC-73 9097-02-INC-73 9097-02-INC-73 9097-02-INC-73 9097-02-INC-73 9097-02-INC-73 9097-02-INC-73 9097-02-INC-73 9097-02-INC-73	Billing Item Code 9097-02-INC-73 9097-02-INC-73 9097-02-INC-73 9097-02-INC-73 9097-02-INC-73 9097-02-INC-73 9097-02-INC-73 9097-02-INC-73 9097-02-INC-73 9097-02-INC-73 9097-02-INC-73 9097-02-INC-73 9097-02-INC-73 9097-02-INC-73 9097-02-INC-71 9097-02-INC-71
6001525 23 6001526 23 6001568 23		6001523 23 6010079 23																						
23.78 Pound 23.77 Pound 23.35 Pound	23.92 Pound	23.92 Pound																						
nd Dry Ton nd Dry Ton nd Dry Ton	nd Dry Ton																							
58160 53520 46460 <b>158140</b>	44500 39880 84380		1086000	66500 1086000	63480 66500 1086000	63160 63480 66500 1086000	64140 63160 63480 66500	51680 61060 63160 63480 66500 <b>1086000</b>	58260 51680 641060 63160 63480 66500	55720 58260 61060 63160 63480 66500 <b>1086000</b>	62660 55720 51680 61060 64140 63160 63480 66500	59760 52660 55720 58260 61060 64140 63160 63160 63480 66500	51840 59760 62660 55720 51680 61060 64140 63160 63480 66500	56100 57840 52760 62660 55720 58260 61060 64140 63160 63480 66500	49460 51840 59760 62660 58260 51680 61060 63160 63480 66500	47900 51840 59760 51840 59760 58260 51680 61060 63160 63480 66500	52500 47900 56100 51840 59760 51680 51680 61060 63160 66500 <b>1086000</b>	47700 47900 49460 56100 51840 59760 62660 51680 61060 63160 63160 63480 66500	47700 52500 47900 56100 51840 59760 62660 51680 61060 63160 63160 63160 63160	100000 52500 47700 47700 47700 47900 47900 551840 55760 51840 51840 61060 63160 63160 63160 63160	56460 60680 56940 47700 52500 47700 57500 59760 59760 62660 59760 61060 64140 63160 63160 63160	47900 52500 52500 52500 52500 52500 52500 51840 52760 52760 52760 52760 52760 52760 52760 51680 62660 51680 63160 63160 63160	Weight 56460 56860 56940 57700 52500 47900 57840 55760 57840 55760 51840 55760 51680 64140 63160 63480 66500	Net Weight 56460 60680 55940 47700 52500 47900 57840 55760 557840 55760 557840 55760 51840 55760 51680 62660 51680 63160 63160
6.92 6.36 5.42 18.70	5.32 4.77 <b>10.09</b>		123.54	7.25 123.54	7.05 7.25 123.54	6.95 7.05 7.25 123.54	6.99 6.95 7.05 7.25 7.25	5.84 6.66 6.99 7.05 7.25 7.25	6.48 5.84 6.99 6.95 7.05 7.25 7.25	6.35 5.48 6.99 6.95 7.05 7.25 7.25	7.42 6.35 5.84 6.99 6.95 7.05 7.25 7.25	6.89 5.84 6.66 6.95 7.05 7.25 7.25	6.14 7.89 6.35 6.48 6.66 6.95 7.05 7.25 7.25 7.25	6.63 6.14 6.25 6.25 6.95 7.05 7.25 7.25	5.75 6.14 6.25 6.25 6.48 6.48 6.48 6.48 6.48 6.42 7.05 7.05 7.05 7.05	5.61 5.75 6.14 6.35 6.48 6.48 6.48 6.99 7.05 7.05 7.05 7.25 7.25	6.11 5.75 6.14 6.14 6.25 6.48 6.48 6.48 6.48 6.48 6.48 6.95 7.05 7.25 7.25	5.61 5.61 5.61 5.75 6.63 5.84 6.95 5.84 5.84 5.84 5.84 5.85 7.05 7.25 7.25	5.45 5.61 5.61 5.75 5.61 5.75 5.61 5.75 5.63 5.64 5.63 5.64 5.64 5.64 5.65 5.64 5.65 5.75 5.65 5.75 5.75 5.65 5.75 5.75	5.61 5.63 5.63 5.64 5.64 5.65 5.65 5.65 5.65 5.64 5.65 5.64 5.65 5.65	6.93 6.44 6.45 6.45 6.45 6.45 6.45 6.45 6.45	4.044 6.93 6.93 6.45 6.63 6.63 6.63 6.63 6.64 6.63 6.64 6.63 6.64 6.63 6.64 6.63 6.64 6.65 7.05 7.05 7.25 7.25	Quantity 6.42 6.45 6.45 6.45 6.45 6.45 6.45 6.45 6.45	INV #: Quantity 6.42 6.43 6.45 6.45 6.45 6.45 6.45 6.45 6.45 6.45
RI-PR-0LFIL-0-RIRC- RI-PR-0LFIL-0-RIRC- RI-PR-0LFIL-0-RIRC-	CT-NH-00INC-0-WATB- CT-NH-00INC-0-WATB-			RI-PR-00INC-0-NETC	RI-PR-00INC-0-NETC	RI-PR-00INC-0-NETC RI-PR-00INC-0-NETC RI-PR-00INC-0-NETC	RI-PR-00INC-0-NETC RI-PR-00INC-0-NETC RI-PR-00INC-0-NETC RI-PR-00INC-0-NETC	RI-PR-00INC-0-NETC RI-PR-00INC-0-NETC RI-PR-00INC-0-NETC RI-PR-00INC-0-NETC , RI-PR-00INC-0-NETC	RI-PR-00INC-0-NETC RI-PR-00INC-0-NETC RI-PR-00INC-0-NETC RI-PR-00INC-0-NETC RI-PR-00INC-0-NETC - RI-PR-00INC-0-NETC	RI-PR-00INC-0-NETC RI-PR-00INC-0-NETC RI-PR-00INC-0-NETC RI-PR-00INC-0-NETC RI-PR-00INC-0-NETC RI-PR-00INC-0-NETC - RI-PR-00INC-0-NETC	RI-PR-00INC-0-NETC RI-PR-00INC-0-NETC RI-PR-00INC-0-NETC RI-PR-00INC-0-NETC RI-PR-00INC-0-NETC RI-PR-00INC-0-NETC RI-PR-00INC-0-NETC	RI-PR-00INC-0-NETC RI-PR-00INC-0-NETC RI-PR-00INC-0-NETC RI-PR-00INC-0-NETC RI-PR-00INC-0-NETC RI-PR-00INC-0-NETC RI-PR-00INC-0-NETC - RI-PR-00INC-0-NETC	RI-PR-00INC-0-NETC RI-PR-00INC-0-NETC RI-PR-00INC-0-NETC RI-PR-00INC-0-NETC RI-PR-00INC-0-NETC RI-PR-00INC-0-NETC RI-PR-00INC-0-NETC RI-PR-00INC-0-NETC	RI-PR-00INC-0-NETC RI-PR-00INC-0-NETC RI-PR-00INC-0-NETC RI-PR-00INC-0-NETC RI-PR-00INC-0-NETC RI-PR-00INC-0-NETC RI-PR-00INC-0-NETC RI-PR-00INC-0-NETC	RI-PR-00INC-0-NETC RI-PR-00INC-0-NETC RI-PR-00INC-0-NETC RI-PR-00INC-0-NETC RI-PR-00INC-0-NETC RI-PR-00INC-0-NETC RI-PR-00INC-0-NETC RI-PR-00INC-0-NETC RI-PR-00INC-0-NETC	RI-PR-00INC-0-NETC RI-PR-00INC-0-NETC RI-PR-00INC-0-NETC RI-PR-00INC-0-NETC RI-PR-00INC-0-NETC RI-PR-00INC-0-NETC RI-PR-00INC-0-NETC RI-PR-00INC-0-NETC RI-PR-00INC-0-NETC	RI-PR-00INC-0-NETC RI-PR-00INC-0-NETC RI-PR-00INC-0-NETC RI-PR-00INC-0-NETC RI-PR-00INC-0-NETC RI-PR-00INC-0-NETC RI-PR-00INC-0-NETC RI-PR-00INC-0-NETC RI-PR-00INC-0-NETC RI-PR-00INC-0-NETC	RI-PR-00INC-0-NETC RI-PR-00INC-0-NETC RI-PR-00INC-0-NETC RI-PR-00INC-0-NETC RI-PR-00INC-0-NETC RI-PR-00INC-0-NETC RI-PR-00INC-0-NETC RI-PR-00INC-0-NETC RI-PR-00INC-0-NETC RI-PR-00INC-0-NETC	RI-PR-00INC-0-NETC RI-PR-00INC-0-NETC RI-PR-00INC-0-NETC RI-PR-00INC-0-NETC RI-PR-00INC-0-NETC RI-PR-00INC-0-NETC RI-PR-00INC-0-NETC RI-PR-00INC-0-NETC RI-PR-00INC-0-NETC RI-PR-00INC-0-NETC	RI-PR-00INC-0-NETC RI-PR-00INC-0-NETC RI-PR-00INC-0-NETC RI-PR-00INC-0-NETC RI-PR-00INC-0-NETC RI-PR-00INC-0-NETC RI-PR-00INC-0-NETC RI-PR-00INC-0-NETC RI-PR-00INC-0-NETC RI-PR-00INC-0-NETC	RI-PR-00INC-0-NETC RI-PR-00INC-0-NETC RI-PR-00INC-0-NETC RI-PR-00INC-0-NETC RI-PR-00INC-0-NETC RI-PR-00INC-0-NETC RI-PR-00INC-0-NETC RI-PR-00INC-0-NETC RI-PR-00INC-0-NETC RI-PR-00INC-0-NETC RI-PR-00INC-0-NETC	RI-PR-00INC-0-NETC RI-PR-00INC-0-NETC RI-PR-00INC-0-NETC RI-PR-00INC-0-NETC RI-PR-00INC-0-NETC RI-PR-00INC-0-NETC RI-PR-00INC-0-NETC RI-PR-00INC-0-NETC RI-PR-00INC-0-NETC RI-PR-00INC-0-NETC RI-PR-00INC-0-NETC	Where Applied RI-PR-00INC-0-NETC- RI-PR-00INC-0-NETC- RI-PR-00INC-0-NETC- RI-PR-00INC-0-NETC- RI-PR-00INC-0-NETC- RI-PR-00INC-0-NETC- RI-PR-00INC-0-NETC- RI-PR-00INC-0-NETC- RI-PR-00INC-0-NETC- RI-PR-00INC-0-NETC- RI-PR-00INC-0-NETC- RI-PR-00INC-0-NETC- RI-PR-00INC-0-NETC- RI-PR-00INC-0-NETC-	Where Applied RI-PR-00INC-0-NETC- RI-PR-00INC-0-NETC- RI-PR-00INC-0-NETC- RI-PR-00INC-0-NETC- RI-PR-00INC-0-NETC- RI-PR-00INC-0-NETC- RI-PR-00INC-0-NETC- RI-PR-00INC-0-NETC- RI-PR-00INC-0-NETC- RI-PR-00INC-0-NETC- RI-PR-00INC-0-NETC- RI-PR-00INC-0-NETC- RI-PR-00INC-0-NETC- RI-PR-00INC-0-NETC- RI-PR-00INC-0-NETC-

SYNA YOUR PARTNER FOR A Synagro N 435 Williams C Baltimore, MD Bill To Narragansett Bay Attn: A/P Depar One Service Roa Providence RI 02	CLEANER. GREENER V ortheast, L t, Suite 100 21220 7 Commission tment d	VORLD	byce E-M/8/2	INVOIO Custon 70-NBC 373 6 30 *Additional n	ner Dat 110 11/5 793 950	/2021 2	oc No. 25804
Terms Net 30 Plant BUCKLIN POINT V	Due Date 12/5/2021 Quan	itity De	DCT 2021) scription TSIDE DISPOSAL	5 750000 PROV	SOIL-BUCK	LIN POINT Rate	Amount 3,438.51
BUCKLIN FOINT	VW IP		AISSED TICKET # 6			504.92	5,450.51



Please note new remittance info below:

Remit To Synagro Technologies, Inc PO BOX 1367 Albany, NY 12201-1367 N7 53480

Invoice Total

\$3,438.51

Finance Charges will be applied to Past Due Invoices, For more information please contact Tonya Hoffman at 410-537-6154 or email

Account Statement						
Current	1-30 E	Days	31-60 Days	61-90 Days	Over 90 Days	Acct Balance
401,290.22		0.00	0.00	0.00	0.00	\$401,290.22

Martin         Poliat         Poliat<															
Topolo         Provision         Type         Description         Provision         Prov						Siudge				% Solid	Ticket	MOU	Net	Billing	
750000 PPOV SOL-BUCKIN POINT WORT P CAK 10/12231 9097-02:NUC:75 6019197 23:16 Pound DyTon 67:06 6543 6543 7543 7563 7553 756000 PPOV SOL-BUCKIN POINT WWTP CAK 10/62221 9097-02:NUC:75 6019197 23:16 Pound DyTon 67:00 5543 7550 05413 75000 PPOV SOL-BUCKIN POINT WYTP CAK 10/62221 9097-02:NUC:75 6019197 23:16 Pound DyTon 67:00 5543 7550 05413 75000 PPOV SOL-BUCKIN POINT WYTP CAK 10/62221 9097-02:NUC:75 6019187 23:16 Pound DyTon 67:00 5543 7550 05413 75000 PPOV SOL-BUCKIN POINT WYTP CAK 10/62221 9097-02:NUC:75 6019187 23:28 Pound DyTon 67:00 5543 7550 05413 75000 PPOV SOL-BUCKIN POINT WYTP CAK 1076221 9097-02:NUC:75 6019187 23:16 Pound DyTon 67:00 5543 7550 0543 7550 05413 75000 PPOV SOL-BUCKIN POINT 9097 22 BUCKIN POINT WYTP CAK 1076221 9097-02:NUC:75 6019186 23:18 Pound DyTon 67:00 553 7550 0543 7550 05443 75000 PPOV SOL-BUCKIN POINT 9097 22 BUCKIN POINT WYTP CAK 1076221 9097-02:NUC:75 601918 23:18 Pound DyTon 67:00 553 7550 553 7550 0543 7550 05443 75000 PPOV SOL-BUCKIN POINT 9097 22 BUCKIN POINT WYTP CAK 1078221 9097-02:NUC:75 601418 27:19 Pound DyTon 75:00 553 7550 553 7550 553 7550 0543 7550 0543 7550 0543 7550 0543 7550 0543 7550 0543 7550 0543 7550 0543 7550 0543 7550 0543 7550 0543 7550 0544 750	Internal ID	Project	RMS#	Plant	Plant Name	Type	Date Loaded	Billing Item Code	Ticket#	Actual	MOU	(Billing)	Weight	Quantity	Where Applied
750000         FOUND FROM SOLL-BUCKLIN FOINT         CM         1002/CLB         POINT WWTP         C/M         1002/CLB         POINT         PMINE         Dy Ton         PD/Ton         PD/Ton <td>485656</td> <td>750000 PROV SOIL-BUCKLIN POINT</td> <td>2007</td> <td>02</td> <td>BUCKLIN POINT WWTP</td> <td>CAK</td> <td>10/1/2021</td> <td>9097-02-INC-73</td> <td>6001913</td> <td>22.74</td> <td>Pound</td> <td>Dry Ton</td> <td>56460</td> <td>6.42</td> <td>RI-PR-00INC-0-NETC-</td>	485656	750000 PROV SOIL-BUCKLIN POINT	2007	02	BUCKLIN POINT WWTP	CAK	10/1/2021	9097-02-INC-73	6001913	22.74	Pound	Dry Ton	56460	6.42	RI-PR-00INC-0-NETC-
750000         FROM         607         CX         104/201         6097/23.MC/3         6019/3         23.35         Found         DyTon         47700         5.63           750000         FROV SOLE-BUCKINP POINT         6097         C2         BUCKINP POINT         6097         C2         BUCKINP POINT         6097         C5         B097-423.MC/7.3         601986         23.34         Found         DyTon         47700         5.61           750000         FROV SOLE-BUCKINP POINT         6997         C2         BUCKINP POINT         6997         C2         BUCKINP POINT         6997         C2         B057-423.MC/7.3         601946         27.00         F6000         6.63           750000         FROV SOLE-BUCKINP POINT         6997         C2         BUCKINP POINT         F0097	485657	750000 PROV SOIL-BUCKLIN POINT	2606	02	BUCKLIN POINT WWTP	CAK	10/2/2021	9097-02-INC-73	6001917	22.85	Pound	Dry Ton	60680	6,93	RI-PR-00INC-0-NETC-
750000         FROM         BOP         CLM         FOUSTINE         BOP         CLM         FOUSTINE         State         Found         DyTon         State         State         DyTon         State         State         DyTon         State         State         DyTon         State         State         State         DyTon         State         S	485658	750000 PROV SOIL-BUCKLIN POINT	2606	02	BUCKLIN POINT WWTP	CAK	10/4/2021	9097-02-INC-73	6001976	22.65	Pound	Dry Ton	56940	6.45	RI-PR-00INC-0-NETC-
750000         FROM         60013         23         2004         Dy Ton         530         611           750000         FROV SOLL-BUCKLIN POINT WWITP         CAK         10762021         9097-022.NIC.73         601983         23.43         Pound         Dy Ton         47300         5.61           750000         FROV SOLL-BUCKLIN POINT WWITP         CAK         10742021         9097-022.NIC.73         601983         23.33         Pound         Dy Ton         47300         5.61           750000         FROV SOLL-BUCKLIN POINT WWITP         CAK         10742021         9097-02.NIC.73         601583         23.03         Pound         Dy Ton         57300         5.61           750000         FROV SOLL-BUCKLIN POINT WWITP         CAK         10742021         9097-02.NIC.73         601583         23.03         Pound         Dy Ton         57300         5.63           750000         FROV SOLL-BUCKLIN POINT WWITP         CAK         10718221         9097-02.NIC.73         6003403         23.83         Pound         Dy Ton         57300         5.64           750000         FROV SOLL-BUCKLIN POINT WWITP         CAK         107182221         9097-02.NIC.73         6003403         23.81         Pound         Dy Ton         57300         5740	485659	750000 PROV SOIL-BUCKLIN POINT	2097	02	BUCKLIN POINT WWTP	CAK	10/5/2021	9097-02-INC-73	6001979	23.59	Pound	Dry Ton	47700	5.63	RI-PR-00INC-0-NETC-
750000 PROV SOL-BUCKLIN POINT         9097         22         BUCKLIN POINT         9097         25         55           750000 PROV SOL-BUCKLIN POINT         9097         22         BUCKLIN POINT         9097         25         Found         DVT fon         56100         555           750000 PROV SOL-BUCKLIN POINT         9097         22         BUCKLIN POINT         9097         25         BUCKLIN POINT         9097         26         64         700         55         74         74         74         74         74         74         74         74         74         74         74         74         74         74         74         74 </td <td>485660</td> <td>750000 PROV SOIL-BUCKLIN POINT</td> <td>2097</td> <td>02</td> <td>BUCKLIN POINT WWTP</td> <td>CAK</td> <td>10/6/2021</td> <td>9097-02-INC-73</td> <td>6001982</td> <td>23.28</td> <td>Pound</td> <td>Dry Ton</td> <td>52500</td> <td>6.11</td> <td>RI-PR-00INC-0-NETC-</td>	485660	750000 PROV SOIL-BUCKLIN POINT	2097	02	BUCKLIN POINT WWTP	CAK	10/6/2021	9097-02-INC-73	6001982	23.28	Pound	Dry Ton	52500	6.11	RI-PR-00INC-0-NETC-
750000 PROV SOL-BUCKUN POINT         0897         02         BUCKUN POINT WWTP         CAK         10482021         009702h.NC-73         000196         53.25         Pound         Dy1 on         61406         6.13           750000 PROV SOL-BUCKUN POINT         9997         2         BUCKUN POINT WWTP         CAK         10143221         909702.NLC-73         6001366         5.37         Pound         Dy1 on         55100         6.13           750000 PROV SOL-BUCKUN POINT         9997         2         BUCKUN POINT WWTP         CAK         10143221         909702.NLC-73         6001366         5.37         Pound         Dy1 on         55700         6.39           750000 PROV SOLL-BUCKUN POINT         9997         2         BUCKUN POINT WWTP         CAK         10143221         909702.NLC-73         6003463         2.38         Pound         Dy1 on         55700         6.39           750000 PROV SOLL-BUCKUN POINT         9997         2         BUCKUN POINT WWTP         CAK         10222221         909702.NLC-73         6003463         2.38         Pound         Dy1 on         55700         6.59           750000 PROV SOLL-BUCKUN POINT         9997         2         BUCKUN POINT WWTP         CAK         10222221         909703.NLC-73         6003463         2.18	485664	750000 PROV SOIL-BUCKLIN POINT	2097	02	BUCKLIN POINT WWTP	CAK	10/7/2021	9097-02-INC-73	6001983	23.43	Pound	Dry Ton	47900	5.61	RI-PR-00INC-0-NETC-
750000 PROV SOL-BUCKIN POINT         0997         02         BUCKIN POINT WWTP         CAX         10143223         0097-02.hII/C-73         0001556         23.7         Pound         DYTon         55100         6.13           750000 PROV SOL-BUCKIN POINT         9997         2         BUCKIN POINT WWTP         CAX         101432221         9097-02.hII/C-73         6001546         2.3.7         Pound         DYTon         55700         5.34           750000 PROV SOL-BUCKIN POINT         9997         22         BUCKIN POINT WWTP         CAX         101432221         9097-02.hII/C-73         6001346         2.3.7         Pound         DYTon         55720         5.34           750000 PROV SOL-BUCKIN POINT         9997         22         BUCKIN POINT WWTP         CAX         101222221         9097-02.hII/C-73         600346         2.3.7         Pound         DYTon         55720         5.34           750000 PROV SOL-BUCKIN POINT         9997         22         BUCKIN POINT WWTP         CAX         100222221         9097-02.hII/C-73         600346         2.3.8         Pound         DYTon         55280         5.44           750000 PROV SOL-BUCKIN POINT         9997         28         BUCKIN POINT WWTP         CAX         10022202         9097-02.HII/C-73         900346 <td>485665</td> <td>750000 PROV SOIL-BUCKLIN POINT</td> <td>2606</td> <td>02</td> <td>BUCKLIN POINT WWTP</td> <td>CAK</td> <td>10/8/2021</td> <td>9097-02-INC-73</td> <td>6001986</td> <td>23.24</td> <td>Pound</td> <td>Dry Ton</td> <td>49460</td> <td>5.75</td> <td>RI-PR-00INC-0-NETC-</td>	485665	750000 PROV SOIL-BUCKLIN POINT	2606	02	BUCKLIN POINT WWTP	CAK	10/8/2021	9097-02-INC-73	6001986	23.24	Pound	Dry Ton	49460	5.75	RI-PR-00INC-0-NETC-
750000 FROV SOIL-BUCKLIN POINT         9897         02         BUCKLIN POINT WWTP         CAK         107182/223         9097-02, NLC.73         6001546         25.1         Pound         Dy Ton         55/90         5.39           750000 FROV SOIL-BUCKLIN POINT         9997         2         BUCKLIN POINT WWTP         CAK         107182/223         9097-02, NLC.73         6001346         25.71         90100         55/20         5.39           750000 FROV SOIL-BUCKLIN POINT         9997         2         BUCKLIN POINT WWTP         CAK         10712/223         9097-02, NLC.73         6003461         27.31         9097-02, NLC.73         6003411         2181         Pound         Dy Ton         55/80         5.34           750000 FROV SOIL-BUCKLIN POINT         9097         2         BUCKLIN POINT WWTP         CAK         10022/223         9097-02, NLC.73         6003411         2181         Pound         Dy Ton         55/80         5.34           750000 FROV SOIL-BUCKLIN POINT         9097         2         BUCKLIN POINT WWTP         CAK         10022/223         9097-02, NLC.73         6003412         2181         Pound         Dy Ton         55/80         5.34           750000 FROV SOIL-BUCKLIN POINT         9097         2         BUCKLIN POINT WWTP         CAK	499598	750000 PROV SOIL-BUCKLIN POINT	2606	02	BUCKLIN POINT WWTP	CAK	10/14/2021	9097-02-INC-73	6001528	23.62	Pound	Dry Ton	56100	6.63	RI-PR-00INC-0-NETC-
750000 FROV SOLL-BUCKLIN POINT         9087         02         BUCKLIN POINT         9097         02         PUCKLIN POINT         9097	488959	750000 PROV SOIL-BUCKLIN POINT	2606	02	BUCKLIN POINT WWTP	CAK	10/15/2021	9097-02-INC-73	6001546	23.7	Pound	Dry Ton	51840	6.14	RI-PR-00INC-0-NETC-
750000 PROV SOIL-BUCKUN POINT 9097 02 BUCKUN POINT WWTP CAK 10/12/021 9097-02-INC-73 6003406 22.59 Pound Dy Ton 55/260 7.42 750000 PROV SOIL-BUCKUN POINT 9097 02 BUCKUN POINT WWTP CAK 10/22/2021 9097-02-INC-73 6003406 22.59 Pound Dy Ton 55/260 5.45 750000 PROV SOIL-BUCKUN POINT 9097 02 BUCKUN POINT WWTP CAK 10/22/2021 9097-02-INC-73 6003416 21.81 Pound Dy Ton 55/260 5.65 750000 PROV SOIL-BUCKUN POINT 9097 02 BUCKUN POINT WWTP CAK 10/22/2021 9097-02-INC-73 6003416 21.81 Pound Dy Ton 55/260 5.65 750000 PROV SOIL-BUCKUN POINT 9097 02 BUCKUN POINT WWTP CAK 10/22/2021 9097-02-INC-73 6003416 21.81 Pound Dy Ton 65146 5.95 750000 PROV SOIL-BUCKUN POINT 9097 02 BUCKUN POINT WWTP CAK 10/22/2021 9097-02-INC-73 6003416 21.81 Pound Dy Ton 65146 5.95 750000 PROV SOIL-BUCKUN POINT 9097 02 BUCKUN POINT WWTP CAK 10/22/2021-INC-73 6003416 21.81 Pound Dy Ton 65140 5.95 750000 PROV SOIL-BUCKUN POINT 9097 02 BUCKUN POINT WWTP CAK 10/22/2021 9097-02-INC-73 6003416 21.81 Pound Dy Ton 65140 5.95 750000 PROV SOIL-BUCKUN POINT 9097 02 BUCKUN POINT WWTP CAK 10/11/2021 9097-02-INC-73 6003416 21.81 Pound Dy Ton 65140 5.95 75000 PROV SOIL-BUCKUN POINT 9097 02 BUCKUN POINT WWTP CAK 10/11/2021 9097-02-INC-73 6003416 21.92 Pound Dy Ton 65140 5.95 75000 PROV SOIL-BUCKUN POINT 9097 02 BUCKUN POINT WWTP CAK 10/11/2021 9097-02-INC-73 6003416 21.92 Pound Dy Ton 65340 7.05 75000 PROV SOIL-BUCKUN POINT 9097 02 BUCKUN POINT WWTP CAK 10/11/2021 9097-02-INC-73 6003416 21.92 Pound Dy Ton 65340 6.55 757 75000 PROV SOIL-BUCKUN POINT 9097 02 BUCKUN POINT WWTP CAK 10/11/2021 9097-02-INC-71 601079 23.32 Pound Dy Ton 65360 7.05 7057 75000 PROV SOIL-BUCKUN POINT 9097 02 INC-73 600341 22.33 Pound Dy Ton 65360 7.05 755 75000 PROV SOIL-BUCKUN POINT 9097 02 INC-71 601079 23.32 Pound Dy Ton 65360 7.05 755 75000 PROV SOIL-BUCKUN POINT 9097 92 BUCKUN POINT WWTP CAK 10/11/2021 9097-02-INC-71 601079 23.32 Pound Dy Ton 65360 6.56 7.75 75000 PROV SOIL-BUCKUN POINT 9097 92 INC-71 601079 23.32 Pound Dy Ton 65360 6.56 7.05 7550 7.55 75000 PROV SOIL-BUCKUN POINT 9097 92 INC-7	492332	750000 PROV SOIL-BUCKLIN POINT	2606	02	BUCKLIN POINT WWTP	CAK	10/18/2021	9097-02-INC-73	6001549	23.06	Pound	Dry Ton	59760	6.89	RI-PR-00INC-0-NETC-
750000         PROV SOIL-BUCKLIN POINT         9097         02         BUCKLIN POINT         PUCKLIN POINT         PUCKLIN POINT         PUCKLIN POINT         PUCKLIN POINT         PUCKLIN P	494856	750000 PROV SOIL-BUCKLIN POINT	2606	02	BUCKLIN POINT WWTP	CAK	10/19/2021	9097-02-INC-73	6003403	23.69	Pound	Dry Ton	62660	7.42	RI-PR-00INC-0-NETC-
750000         PROV SOIL-BUCKLIN POINT         9997         02         BUCKLIN POINT         9997         022         BUCKLIN POINT         9997         02         PUINT         9977         9977         9997         997         9997         9997         9997         9997         9997         9997         99977         9997         9997	494852	750000 PROV SOIL-BUCKLIN POINT	2606	02	BUCKLIN POINT WWTP	CAK	10/21/2021	9097-02-INC-73	6003406	22.79	Pound	Dry Ton	55720	6.35	RI-PR-00INC-0-NETC-
750000 PROV SOIL-BUCKLIN POINT         9097         02         BUCKLIN POINT         9007         02         9007         02         9007         02         9007         02         9007         02         9007         02         9007         02         9007         02         9007         02         9007         02         9007	501723	750000 PROV SOIL-BUCKLIN POINT	2606	02	BUCKLIN POINT WWTP	CAK	10/22/2021	9097-02-INC-73	6003408	22.23	Pound	Dry Ton	58260	6.48	RI-PR-00INC-0-NETC-
750000 PROV SOIL-BUCKLIN POINT         9097         02         BUCKLIN POINT         9097	494872	750000 PROV SOIL-BUCKLIN POINT	2097	02	BUCKLIN POINT WWTP	CAK	10/23/2021	9097-02-INC-73	6003411	22.58	Pound	Dry Ton	51680	5.84	RI-PR-00INC-0-NETC-
750000 PROV SOLL-BUCKLIN POINT         9097         02         BUCKLIN POINT         PUCKLIN POINT         PUCKLIN POINT         PUCKLIN POINT         PUCKLIN POINT         PUCKLIN POINT	497302	750000 PROV SOIL-BUCKLIN POINT	2606	02	BUCKLIN POINT WWTP	CAK	10/25/2021	9097-02-INC-73	6003414	21.81	Pound	Dry Ton	61060	6.66	RI-PR-00INC-0-NETC-
750000 PROV SOIL-BUCKLIN POINT         9097         02         BUCKLIN POINT WWTP         CAK         10/21/201         9097-02-INC-73         6003431         22.02         Pound         Dyt Ton         63500         7.25           750000 PROV SOIL-BUCKLIN POINT         9097         02         BUCKLIN POINT WWTP         CAK         10/31/2021         9097-02-INC-73         6003513         21.8         Pound         Dyt Ton         63500         7.25           750000 PROV SOIL-BUCKLIN POINT         9097         02         BUCKLIN POINT WWTP         CAK         10/11/2021         9097-02-INC-71         6001523         23.92         Pound         Dyt Ton         63600         7.25           750000 PROV SOIL-BUCKLIN POINT         9097         02         BUCKLIN POINT WWTP         CAK         10/11/2021         9097-02-INC-71         6001623         23.92         Pound         Dyt Ton         63800         7.70           750000 PROV SOIL-BUCKLIN POINT         9097-02-INC-71         6001672         23.92	501726	750000 PROV SOIL-BUCKLIN POINT	2606	02	BUCKLIN POINT WWTP	CAK	10/26/2021	9097-02-INC-73	6003416	21.81	Pound	Dry Ton	64140	6.99	RI-PR-00INC-0-NETC-
750000         PROV SOIL-BUCKLIN POINT         9097         02         BUCKLIN POINT WWTP         CAK         10/28/2021         9097-02-INC-73         6003343         21.8         Pound         Dry Ton         63480         7.05           750000         PROV SOIL-BUCKLIN POINT         9097         02         BUCKLIN POINT WWTP         CAK         10/31/2021         9097-02-INC-73         6003513         21.8         Pound         Dry Ton         66300         7.23.54           750000         PROV SOIL-BUCKLIN POINT         9097         02         BUCKLIN POINT WWTP         CAK         10/11/2021         9097-02-INC-71         6001523         23.32         Pound         Dry Ton         44500         5.32           750000         PROV SOIL-BUCKLIN POINT         9097         02         BUCKLIN POINT WWTP         CAK         10/11/2021         9097-02-INC-71         601079         23.32         Pound         Dry Ton         44500         5.32           750000         PROV SOIL-BUCKLIN POINT         9097         02         BUCKLIN POINT WWTP         CAK         10/11/2021         9097-02-INC-71         601079         23.32         Pound         Dry Ton         4500         5.32           750000         PROV SOIL-BUCKLIN POINT         9097-02-INC-71         6007526<	501727	750000 PROV SOIL-BUCKLIN POINT	2007	02	BUCKLIN POINT WWTP	CAK	10/27/2021	9097-02-INC-73	6003419	22.02	Pound	Dry Ton	63160	6.95	RI-PR-00INC-0-NETC-
750000 PROV SOIL-BUCKLIN POINT         9097         0.2         BUCKLIN POINT WWTP         CAK         10/31/2021         9097-02-INC-73         6003513         2.1.8         Pound         Diy Ton         66500         7.25           750000 PROV SOIL-BUCKLIN POINT         9097         02         BUCKLIN POINT WWTP         CAK         10/11/2021         9097-02-INC-71         6001523         23.92         Pound         Diy Ton         44500         5.32           750000 PROV SOIL-BUCKLIN POINT         9097         02         BUCKLIN POINT WWTP         CAK         10/11/2021         9097-02-INC-71         6010079         23.32         Pound         Diy Ton         4360         4.77           750000 PROV SOIL-BUCKLIN POINT         9097         02         BUCKLIN POINT WWTP         CAK         10/11/2021         9097-02-INC-71         6010079         23.32         Pound         Diy Ton         4360         6.32           750000 PROV SOIL-BUCKLIN POINT         9097         02         BUCKLIN POINT WWTP         CAK         10/11/2021         9097-02-INC-71         6010079         23.33         Pound         Diy Ton         6.630         5.42           750000 PROV SOIL-BUCKLIN POINT         9097         02         BUCKLIN POINT WWTP         CAK         10/11/2021         9097-02-INC-71	501728	750000 PROV SOIL-BUCKLIN POINT	2007	02	BUCKLIN POINT WWTP	CAK	10/28/2021	9097-02-INC-73	6003421	22.22	Pound	Dry Ton	63480	7.05	RI-PR-00INC-0-NETC-
19 LOADS · WOONSOCKET · TOTALS:       1086000 FROV SOIL-BUCKLIN POINT       9097       02       BUCKLIN POINT WWTP       CAK       10/11/2021       9097-02-INC-71       6001523       23.92       Pound       Dry Ton       44500       5.32         750000 PROV SOIL-BUCKLIN POINT       9097       02       BUCKLIN POINT WWTP       CAK       10/11/2021       9097-02-INC-71       6001523       23.92       Pound       Dry Ton       44500       5.32         750000 PROV SOIL-BUCKLIN POINT       9097       02       BUCKLIN POINT WWTP       CAK       10/11/2021       9097-02-INC-71       6001525       23.37       Pound       Dry Ton       44300       5.32         750000 PROV SOIL-BUCKLIN POINT       9097       02       BUCKLIN POINT WWTP       CAK       10/13/2021       9097-02-INSP2       6001526       23.77       Pound       Dry Ton       58160       6.92         750000 PROV SOIL-BUCKLIN POINT       9097       02       BUCKLIN POINT WWTP       CAK       10/13/2021       9097-02-DISP2       6001526       23.77       Pound       Dry Ton       58160       6.92       5.42         750000 PROV SOIL-BUCKLIN POINT       9097       02       BUCKLIN POINT WWTP       CAK       10/13/2021       9097-02-DISP2       6001526       23.78       Pound <td>501730</td> <td>750000 PROV SOIL-BUCKLIN POINT</td> <td>2606</td> <td>02</td> <td>BUCKLIN POINT WWTP</td> <td>CAK</td> <td>10/31/2021</td> <td>9097-02-INC-73</td> <td>6003513</td> <td>21.8</td> <td>Pound</td> <td>Dry Ton</td> <td>66500</td> <td>7.25</td> <td>RI-PR-00INC-0-NETC-</td>	501730	750000 PROV SOIL-BUCKLIN POINT	2606	02	BUCKLIN POINT WWTP	CAK	10/31/2021	9097-02-INC-73	6003513	21.8	Pound	Dry Ton	66500	7.25	RI-PR-00INC-0-NETC-
750000 PROV SOIL-BUCKLIN POINT       9097       02       BUCKLIN POINT WWTP       CAK       10/11/2021       9097-02-INC-71       601523       23.32       Pound       Dry Ton       44500       5.32         750000 PROV SOIL-BUCKLIN POINT       9097       02       BUCKLIN POINT WWTP       CAK       10/11/2021       9097-02-INC-71       601079       23.32       Pound       Dry Ton       44500       5.32         750000 PROV SOIL-BUCKLIN POINT       9097       02       BUCKLIN POINT WWTP       CAK       10/11/2021       9097-02-INC-71       601079       23.32       Pound       Dry Ton       58160       6.92         750000 PROV SOIL-BUCKLIN POINT       9097       02       BUCKLIN POINT WWTP       CAK       10/13/2021       9097-02-DISP2       6001526       23.77       Pound       Dry Ton       53520       6.36         750000 PROV SOIL-BUCKLIN POINT       9097       02       BUCKLIN POINT WWTP       CAK       10/13/2021       9097-02-DISP2       6001526       23.77       Pound       Dry Ton       53520       6.36         750000 PROV SOIL-BUCKLIN POINT       9097-02-DISP2       6001526       23.77       Pound       Dry Ton       53520       6.36       536       2.36       2.36       2.36       2.36       2.36		19 LOADS - WOONSOCKET - TOTALS:											1086000	123.54	
750000 PROV SOIL-BUCKLIN POINT       997       02       BUCKLIN POINT WWTP       CAK       10/11/2021       9097-02-INC-71       6010079       23.92       Pound       Dry Ton       39380       4.77         2 LOADS WATERBURY - TOTALS:       2       BUCKLIN POINT WWTP       CAK       10/11/2021       9097-02-INC-71       6010079       23.92       Pound       Dry Ton       39380       4.77         7 60000 PROV SOIL-BUCKLIN POINT       9097       02       BUCKLIN POINT WWTP       CAK       10/13/2021       9097-02-DISP2       6001526       23.77       Pound       Dry Ton       58160       6.92         7 60000 PROV SOIL-BUCKLIN POINT       9097       02       BUCKLIN POINT WWTP       CAK       10/13/2021       9097-02-DISP2       6001526       23.77       Pound       Dry Ton       58160       6.92         7 60000 PROV SOIL-BUCKLIN POINT       9097       02       BUCKLIN POINT WWTP       CAK       10/13/2021       9097-02-DISP2       6001526       23.77       Pound       Dry Ton       58160       5.92         7 60000 PROV SOIL-BUCKLIN POINT       9097-02-DISP2       6001526       23.77       Pound       Dry Ton       5460       5.42         7 60000 PROV SOIL-BUCKLIN POINT       9097-02-DISP2       6001568       23.35	499546	750000 PROV SOIL-BUCKLIN POINT	2606	02	BUCKLIN POINT WWTP	CAK	10/11/2021	9097-02-INC-71	6001523	23.92	Pound	Dry Ton	44500	5.32	CT-NH-00INC-0-WATB-
2 LOADS - WATERBURY - TOTALS:       84380       10.09         2 LOADS - WATERBURY - TOTALS:       8097       02       BUCKLIN POINT       9097       02       BUCKLIN POINT       046460       5.42       046460       5.42       04040       Dry Ton       5.460       5.42       04040       07       02       5.42       04040       07       02       5.42       04040       07       02       5.460       6.84       05       5.40 <t< td=""><td>495827</td><td>750000 PROV SOIL-BUCKLIN POINT</td><td>2606</td><td>02</td><td>BUCKLIN POINT WWTP</td><td>CAK</td><td>10/11/2021</td><td>9097-02-INC-71</td><td>6010079</td><td>23.92</td><td>Pound</td><td>Dry Ton</td><td>39880</td><td>4.77</td><td>CT-NH-00INC-0-WATB-</td></t<>	495827	750000 PROV SOIL-BUCKLIN POINT	2606	02	BUCKLIN POINT WWTP	CAK	10/11/2021	9097-02-INC-71	6010079	23.92	Pound	Dry Ton	39880	4.77	CT-NH-00INC-0-WATB-
750000 PROV SOIL-BUCKLIN POINT       9097       02       BUCKLIN POINT WWTP       CAK       10/12/2021       9097-02-DISP2       6001525       23.78       Pound       Dry Ton       58160       6.92         750000 PROV SOIL-BUCKLIN POINT       9097       02       BUCKLIN POINT WWTP       CAK       10/13/2021       9097-02-DISP2       6001526       23.77       Pound       Dry Ton       53520       6.36         750000 PROV SOIL-BUCKLIN POINT       9097       02       BUCKLIN POINT WWTP       CAK       10/13/2021       9097-02-DISP2       6001568       23.35       Pound       Dry Ton       5460       5.42         750000 PROV SOIL-BUCKLIN POINT       9097       02       BUCKLIN POINT WWTP       CAK       10/30/2021       9097-02-DISP2       6001558       23.35       Pound       Dry Ton       63460       5.42         750000 PROV SOIL-BUCKLIN POINT       9097       02       BUCKLIN POINT WWTP       CAK       10/30/2021       9097-02-DISP2       6003559       21.81       Pound       Dry Ton       62460       6.421         70000 PROV SOIL-BUCKLIN POINT       9097-02-DISP2       6003559       21.81       Pound       Dry Ton       25.450       25.45       25.450       25.450       25.450       25.450       25.420	CN .	2 LOADS - WATERBURY - TOTALS:											84380	10.09	
760000 PROV SOIL-BUCKLIN POINT 9097 02 BUCKLIN POINT WWTP CAK 10/13/2021 9097-02-DISP2 60015/26 23.77 Pound Dry Ton 535/20 6.36 750000 PROV SOIL-BUCKLIN POINT 9097 02 BUCKLIN POINT WWTP CAK 10/30/2021 9097-02-DISP2 6001568 23.35 Pound Dry Ton 66460 5.42 750000 PROV SOIL-BUCKLIN POINT 9097 02 BUCKLIN POINT WWTP CAK 10/30/2021 9097-02-DISP2 6003559 21.81 Pound Dry Ton 62460 5.81 4 LOADS - OUTSIDE DISPOSAL - RIRC - TOTALS: 25 LOADS TOTAL 25 LOADS TOTAL	498050	750000 PROV SOIL-BUCKLIN POINT	2007	02	BUCKLIN POINT WWTP	CAK	10/12/2021	9097-02-DISP2	6001525	23.78	Pound	Dry Ton	58160	6.92	RI-PR-OLFIL-0-RIRC-
750000 PROV SOIL-BUCKLIN POINT 9097 02 BUCKLIN POINT WWTP CAK 10/20/2021 9097-02-DISP2 6001568 23.35 Pound Dry Ton 46460 5.42 750000 PROV SOIL-BUCKLIN POINT 9097 02 BUCKLIN POINT WWTP CAK 10/30/2021 9097-02-DISP2 6003559 21.81 Pound Dry Ton 62460 6.81 4 LOADS - OUTSIDE DISPOSAL - RIRC - TOTALS: 25 LOADS TOTAL 25 LOADS TOTAL	498054	750000 PROV SOIL-BUCKLIN POINT	2606	02	BUCKLIN POINT WWTP	CAK	10/13/2021	9097-02-DISP2	6001526	23.77	Pound	Dry Ton	53520	6.36	RI-PR-OLFIL-0-RIRC-
750000 PROV SOIL-BUCKLIN POINT 9097 02 BUCKLIN POINT WWTP CAK 10/30/2021 9097-02-DISP2 6003559 21.81 Pound Dry Ton 62460 6.81 220600 25.51 4 LOADS - OUTSIDE DISPOSAL - RIRC - TOTALS: 220600 25.51 25 LOADS TOTAL Bry Ton 52460 25.51 769.15 750 150 150 150 150 150 150 150 150 150 1	494857	750000 PROV SOIL-BUCKLIN POINT	2606	02	BUCKLIN POINT WWTP	CAK	10/20/2021	9097-02-DISP2	6001568	23.35	Pound	Dry Ton	46460	5.42	RI-PR-OLFIL-O-RIRC-
% SOLIDS AVG: 22.95 TOTAL DT'S:	504059 4	75000 PROV SOIL-BUCKLIN POINT LOADS - OUTSIDE DISPOSAL - RIRC -	9097 TOTALS:	02	BUCKLIN POINT WWTP	CAK	10/30/2021	9097-02-DISP2	6003559	21.81	Pound	Dry Ton	62460 220600	6.81 25.51	RI-PR-OL.FIL-0-RIRC-
		251 OADS TOTAL						% SOL	DS AVG:	22.95		TOTA	L DT'S:	159.15	
							Line Lines of the line of the								



435 Williams Ct, Suite 100 Baltimore, MD 21220

١

ED

# INVOICE

Customer	Date	Doc No.
70-NBC110	11/5/2021	25802

Bill To Narragansett Attn: A/P De One Service I Providence R	Road			Gn	1:430	0952	
Terms	Due Date	PO	#	Project			
Net 30	12/5/2021	37312	21 (OCT 2021)	008364 759097 PRO	OV SOILS-FIE	LDS POINT	
Plant	Q	uantity	Description	State of the second state of the	UOM	Rate	Amount
FIELDS POINT	WWTP	538.2	FEILDS POINT - DISI	POSAL - WOONSOCKET	Dry Ton	0.00	0.00
FIELDS POINT	WWTP	41.1	FIELDS POINT - DISI	POSAL - WATERBURY	Dry Ton	0.00	0.00
FIELDS POINT	WWTP	39.22	FIELDS POINT - OUT	ISIDE DISPOSAL - RIRC	Dry Ton	0.00	0.00
FIELDS POINT	T WWTP	618.52	TOTAL OCTOBER DI	RY TONS	Dry Ton	504.92	312,303.12
FIELDS POINT	TWWTP	17.09	FEILDS POINT - SCU	IM - WOONSOCKET	Dry Ton	504.92	8,629.08

46/53480

.

Invoice Total

\$320,932.20

Please note new remittance info below:

Remit To	
Synagro Technologies, Inc PO BOX 1367 Albany, NY 12201-1367	÷



Finance Charges will be applied to Past Due Invoices, For more information please contact Tonya Hoffman at 410-537-6154 or email

Account Statement					
Current	1-30 Days	31-60 Days	61-90 Days	Over 90 Days	Acct Balance
397,851.71	0.00	0.00	0.00	0.00	\$397,851.71

NBC - FIELDS POINT PROJ: 759097

OCTOBER 2021 LOAD REPORT

CUST #: 70-NBC110 IIV #: 25802

Inter         Teat Mate         T	Gilan Cose         Tubusi         % Solid Actual           -01-INC-73         6000860         18.62           -01-INC-73         6000861         18.62           -01-INC-73         6000863         18.62           -01-INC-73         6000863         18.62           -01-INC-73         6000863         18.62           -01-INC-73         6000863         18.27           -01-INC-73         6000863         17.64           -01-INC-73         6000863         17.64           -01-INC-73         6000865         17.64           -01-INC-73         6000865         25.95           -01-INC-73         6000866         25.95           -01-INC-73         6000867         25.95           -01-INC-73         6000867         25.95           -01-INC-73         6000867         23.15           -01-INC-73         6000870         23.15           -01-INC-73         6000881         24.69           -01-INC-73         6000881         24.69           -01-INC-73         6000881         23.12           -01-INC-73         6000881         23.12           -01-INC-73         6000881         23.12           -01-INC-73	Mat         Total         Total           Pound         Dry Ton	New Weinght 627/60 57580 660160 55660 399580 43780 67320 67320 67320 67320 67320 67320 67320 67320 67320 67320 67320 67320 67460 57600 57600 57860 66450 66450 57860 57860 57860 57860 57860 57860 57860 57860 57860 57760 57860 57770 57760 57770 57760 57760 57760 57760 57760 57760 57770 57760 57770 577000 577000 577000 57700000000	Stand Guantly S. S. A. S. S. A. S. S. O. S. S. O. S. S. O. S. S. O. S. S. A. S. S. S. A. S. S. S. A. S. S. S. A. S. S. S. S. A. S. S. S. A. S. S. S. S. S. S. S. S. S. S. S. S. S. S	When Applied A
759037         PROV SOLS-FILLS FOINT         OSE         FILLS FOINT WWTP         C.K.         10/1/2021         9937-01-MC 73           759037         PROV SOLS-FILLS FOINT         9037         14/1021         9937-01-MC 73           759037         PROV SOLS-FILLS FOINT         PROV PILLS FOINT         PROV PILLS FOINT         9937-01-MC 73           759037         P	6000860 6000861 6000862 6000863 6000865 6000865 6000865 6000866 6000870 6000881 6000883 6000883 6000883 6000883 6000883	Pound Pound			PR-00INC-0-NETC PR-00I
750077         7007         7017         <	6000861 6000862 6000864 6000864 6000864 6000865 6000865 6000865 6000881 6000881 6000883 6000883 6000883	Pound bruuoq bruuo bru			PR-DOINC-O-NETC PR-DR-DOINC-O-NETC PR-DR-DOINC-O-NETC PR-DR-DOINC-O-NETC PR-DR-DOINC-O-NETC PR-DR-DOINC-O-NETC PR-DR-DR-DOINC-O-NETC PR-DR-DR-DOINC-O-NETC PR-DR-DR-DR-DR-DR-DR-DR-DR-DR-DR-DR-DR-DR
739997 PROV SOILS-FELLS FONT         997         0         FELLS FONT WATP         C.K.         103/2021         997-01-INC-73           759997 PROV SOILS-FELLS FONT         997         0         FELLS FONT WATP         C.K.         103/2021         997-01-INC-73           759997 PROV SOILS-FELLS FONT         997         0         FELLS FONT WATP         C.K.         103/2021         997-01-INC-73           759997 PROV SOILS-FELLS FONT         997         0         FELLS FONT WATP         C.K.         103/2021         997-01-INC-73           759997 PROV SOILS-FELLS FONT         997         0         FELLS FONT WATP         C.K.         103/2021         997-01-INC-73           759997 PROV SOILS-FELLS FONT         997         0         FELLS FONT WATP         C.K.         103/2021         997-01-INC-73           759997 PROV SOILS-FELLS FONT         997         0         FELLS FONT WATP         C.K.         103/2021         997-01-INC-73           759997 PROV SOILS-FELLS FONT         997         0         FELLS FONT WATP         C.K.         103/2021         997-01-INC-73           759997 PROV SOILS-FELLS FONT         997         0         FELLS FONT WATP         C.K.         103/2021         997-01-INC-73           759997 PROV SOILS-FELLS FONT         997         0 </td <td>6000862 6000863 6000864 60019800010AD 6000866 6000867 6000867 6000863 6000881 6000881 6000883 6000883 6000883</td> <td>Pound Pound</td> <td></td> <td></td> <td>PR-ODINC-O-NETC PR-ODI</td>	6000862 6000863 6000864 60019800010AD 6000866 6000867 6000867 6000863 6000881 6000881 6000883 6000883 6000883	Pound Pound			PR-ODINC-O-NETC PR-ODI
750077 FROM SOILS-FELLIS FONT         907         1110         907         907         1140           750077 FROM SOILS-FELLIS FONT         907         1110         907         907         1140           750077 FROM SOILS-FELLIS FONT         907         1110         907         907         1140           750077 FROM SOILS-FELLIS FONT         907         1110         907         907         1140           750077 FROM SOILS-FELLIS FONT         907         1110         907         907         1140           750077 FROM SOILS-FELLIS FONT         907         1110         907         907         1140           750077 FROM SOILS-FELLIS FONT         907         1110	6000863 6000864 60013900010.0AD 6000866 6000867 6000867 6000867 6000881 6000881 6000883 6000883 6000883	Pound Pound			PR-001NC-0-NETC PR-001
730907         PROV SILJE FELUS POINT         PRUS PENUV         C.K.         10/7/2021         997-01-MC-73           759097         PROV SILJE FELUS POINT         997         1         11/2         997-01-MC-73           759097         PROV SILJE FELUS POINT         997         1         11/2         997-01-MC-73           759097         PROV SILJE FELUS POINT         997         1         11/2         997-01-MC-73           759097         PROV SILJE FELUS POINT         997         1         11/2         1         997-01-MC-73           759097         PROV SILJE FELUS POINT         997         1 </td <td>6000864 6000865 6000865 6000867 6000867 6000868 6000870 6000881 6000883 6000883 6000883</td> <td>bruuoq bruuoq bruuoq bruuoq bruuoq bruuoq bruuoq bruuoq bruuoq bruuoq bruuoq bruuoq bruuoq bruuoq bruuoq bruuoq</td> <td></td> <td></td> <td>PR-00INC-0-NETC PR-00I</td>	6000864 6000865 6000865 6000867 6000867 6000868 6000870 6000881 6000883 6000883 6000883	bruuoq bruuoq bruuoq bruuoq bruuoq bruuoq bruuoq bruuoq bruuoq bruuoq bruuoq bruuoq bruuoq bruuoq bruuoq bruuoq			PR-00INC-0-NETC PR-00I
73997 FROV SOLL-FILLS FOINT         997         01         FILLS FOINT WWTP         CK         10/7/2021         997/01-INC 73           73997 FROV SOLL-FILLS FOINT         997         01         FILLS FOINT WWTP         CK         10/9/2021         997/01-INC 73           73997 FROV SOLL-FILLS FOINT         997         01         FILLS FOINT WWTP         CK         10/9/2021         997/01-INC 73           73997 FROV SOLL-FILLS FOINT         997         01         FILLS FOINT WWTP         CK         10/9/2021         997/01-INC 73           73997 FROV SOLL-FILLS FOINT         997         01         FILLS FOINT WWTP         CK         10/9/2021         997/01-INC 73           73997 FROV SOLLS-FILLS FOINT         997         01         FILLS FOINT WWTP         CK         10/1/4/2021         997/01-INC 73           73997 FROV SOLLS-FILLS FOINT         997         01         FILLS FOINT WWTP         CK         10/1/4/2021         997/01-INC 73           73997 FROV SOLLS-FILLS FOINT         997         01         FILLS FOINT WWTP         CK         10/1/4/2021         997/01-INC 73           73997 FRUS SOLLS-FILLS FOINT         997         01         FILLS FOINT WWTP         CK         10/1/4/2021         997/01-INC 73           739997 FRUS SOLLS-FILLS FOINT         997	6000865 6001980NOLDAD 6000867 6000867 6000863 6000863 6000881 6000883 6000883 6000883 6000883	hounof bounof bounof bounof bounof bounof bounof bounof bounof bounof bounof bounof bounof bounof bounof			PR-00INC-0-NETC PR-00I
739937 FROM SOLIS-FILLIS FOINT         997         01         91115         997	6001980NOLOAD 6000867 6000868 6000869 6000881 6000881 6000883 6000883 6000883	Pound Pound Pound Pound Pound Pound Pound Pound Pound Pound Pound Pound Pound Pound Pound Pound			PR-00INC-0-NETC -PR-00INC-0-N
759997         PROV SOLIS-HILLS POINT         997         01         HELSS POINT WWTP         CK         10/3/2021         9977-01-IKC-73           759997         PROV SOLIS-HILLSS POINT         997         01         HELSS POINT WWTP         CK         10/3/2021         9977-01-IKC-73           759997         PROV SOLIS-HILLSS POINT         997         01         HELSS POINT WWTP         CK         10/3/2021         9977-01-IKC-73           759997         PROV SOLIS-HILLSS POINT         997         01         HELSS POINT WWTP         CK         10/3/2021         9977-01-IKC-73           759997         PROV SOLIS-HILLSS POINT         997         01         HELSS POINT WWTP         CK         10/3/2021         9977-01-IKC-73           759997         PROV SOLIS-HILLSS POINT         997         01         HELSS POINT WWTP         CK         10/3/2021         9977-01-IKC-73           759997         PROV SOLIS-HILLSS POINT         997         01         HELSS POINT WWTP         CK         10/3/2021         9977-01-IKC-73           759997         PROV SOLIS-HILLSS POINT         997         01         HELSS POINT WWTP         CK         10/3/2021         9977-01-IKC-73           759997         PROV SOLIS-HILLSS POINT         9977         11/3/2021         9977-0	6000866 6000867 6000869 6000881 6000881 6000883 6000883 6000883	Pound Pound Pound Pound Pound Pound Pound Pound Pound Pound Pound Pound Pound Pound			PR-001NG-0-NETC -PR-001NG-0-N
75997         PROV SOLS-HILDS POINT         907         01         HELDS FOINT WWTP         CK         10/9/2021         907<01-14KC-73	6000867 6000868 6000881 6000881 6000882 6000882 6000883 6000883	hound pound pound pound bound bound bound bound bound bound bound bound bound bound bound bound			PR-001NC-0-NETC -PR-001NC-0-N
759997 PROV SOLS-FILES POINT         901         IELES POINT WWTP         CK         10/14/2021         9079 01-14KC-73           759997 PROV SOLS-FILES POINT         907         IELES POINT WWTP         CK         10/14/2021         9079 01-14KC-73           759997 PROV SOLS-FILES POINT         907         IELES POINT WWTP         CK         10/14/2021         9079 01-14KC-73           759997 PROV SOLS-FILES POINT         907         IELES FOINT WWTP         CK         10/14/2021         9079 01-14KC-73           759997 PROV SOLS-FILES POINT         907         IELES FOINT WWTP         CK         10/14/2021         9079 01-14KC-73           759997 PROV SOLS-FILES POINT         907         IELES FOINT WWTP         CK         10/15/2021         9079 01-14KC-73           759997 PROV SOLS-FILES POINT         907         IELES FOINT WWTP         CK         10/15/2021         9079 01-14KC-73           759997 PROV SOLS-FILES POINT         907         IELES FOINT WWTP         CK         10/15/2021         9079 01-14KC-73           759997 PROV SOLS-FILES FOINT         907         IELES FOINT WWTP         CK         10/15/2021         9079 01-14KC-73           759997 PROV SOLS-FILES FOINT         907         IELES FOINT WWTP         CK         10/15/2021         9079 01-14KC-73           759997 PROV S	6000868 6000869 6000881 6000881 6000882 6000883 6000883	Pound Pound Pound Pound Pound Pound Pound Pound Pound Pound Pound			PR-001NC-0-NETC PR-001
79997 PROV SOLS-FILES POINT         997         1         1         1         997         1 <t< td=""><td>6000869 6000870 6000881 6000882 6000883 6000883</td><td>Pound Pound Pound Pound Pound Pound Pound Pound Pound Pound Pound</td><td></td><td></td><td>PR-001NC-0-NETC PR-001</td></t<>	6000869 6000870 6000881 6000882 6000883 6000883	Pound Pound Pound Pound Pound Pound Pound Pound Pound Pound Pound			PR-001NC-0-NETC PR-001
759097 PROV SOLIS-FIELDS POINT         9007         1         1007 <t< td=""><td>6000870 6000881 6000882 6000884 6000883 6000883</td><td>Pound Pound Pound Pound Pound Pound Pound Pound Pound Pound</td><td></td><td></td><td>-PR-001NC-0-NETC -PR-00</td></t<>	6000870 6000881 6000882 6000884 6000883 6000883	Pound Pound Pound Pound Pound Pound Pound Pound Pound Pound			-PR-001NC-0-NETC -PR-00
759097 PRIOV SOILS-FIELDS POINT         9097         01         FIELDS POINT         9097         01         FIELDS POINT         9097         01         FIELDS POINT         9097         01         FIELDS         9097         9097 <t< td=""><td>6000881 6000882 6000884 6000883 6000883</td><td>Pound Pound Pound Pound Pound Pound Pound Pound Pound</td><td></td><td></td><td>-PR-001NC-0-NETC -PR-001NC-0-NETC -PR-001NC-0-NETC -PR-001NC-0-NETC -PR-001NC-0-NETC -PR-001NC-0-NETC -PR-001NC-0-NETC -PR-001NC-0-NETC -PR-001NC-0-NETC -PR-001NC-0-NETC -PR-001NC-0-NETC -PR-001NC-0-NETC -PR-001NC-0-NETC -PR-001NC-0-NETC -PR-001NC-0-NETC -PR-001NC-0-NETC -PR-001NC-0-NETC -PR-001NC-0-NETC -PR-001NC-0-NETC</td></t<>	6000881 6000882 6000884 6000883 6000883	Pound Pound Pound Pound Pound Pound Pound Pound Pound			-PR-001NC-0-NETC -PR-001NC-0-NETC -PR-001NC-0-NETC -PR-001NC-0-NETC -PR-001NC-0-NETC -PR-001NC-0-NETC -PR-001NC-0-NETC -PR-001NC-0-NETC -PR-001NC-0-NETC -PR-001NC-0-NETC -PR-001NC-0-NETC -PR-001NC-0-NETC -PR-001NC-0-NETC -PR-001NC-0-NETC -PR-001NC-0-NETC -PR-001NC-0-NETC -PR-001NC-0-NETC -PR-001NC-0-NETC -PR-001NC-0-NETC
79007 FRON SOILS FIELDS FOINT         9007         1         ELLDS FOINT         9007         1         10175/2021         9007-01-140C-73           790097 FRON SOILS FIELDS FOINT         9007         1         FIELDS FOINT         9007         1         10175/2021         9077-01-140C-73           790097 FRON SOILS FIELDS FOINT         9007         1         FIELDS FOINT         9007         1         10175/2021         9077-01-140C-73           790097 FRON SOILS FIELDS FOINT         9007         1         FIELDS FOINT         9007         1         10075/2021         9077-01-140C-73           790097 FRON SOILS FIELDS FOINT         9007         1         FIELDS FOINT         VMTP         CAX         10175/2021         9077-01-140C-73           790097 FRON SOILS FIELDS FOINT         9007         1         FIELDS FOINT         VMTP         CAX         10175/2021         9077-01-140C-73           790097 FRON SOILS FIELDS FOINT         9007         1         FIELDS FOINT         VMTP         CAX         10173/2021         9077-01-140C-73           790097 FRON SOILS FIELDS FOINT         9007         1         FIELDS FOINT         VMTP         CAX         10173/2021         9077-01-140C-73           790097 FRON SOILS FIELDS FOINT         FIELDS FOINT WWTP         CAX	6000882 6000884 6000883 6000833	Pound Pound Pound Pound Pound Pound Pound Pound			-PR-001NC-0-NETC -PR-001NC-0-NETC -PR-001NC-0-NETC -PR-001NC-0-NETC -PR-001NC-0-NETC -PR-001NC-0-NETC -PR-001NC-0-NETC -PR-001NC-0-NETC -PR-001NC-0-NETC -PR-001NC-0-NETC -PR-001NC-0-NETC -PR-001NC-0-NETC -PR-001NC-0-NETC -PR-001NC-0-NETC -PR-001NC-0-NETC -PR-001NC-0-NETC -PR-001NC-0-NETC
759037         PROV SOILS-FIELUS POINT         9037         01         HELDS FOINT WWTP         CXX         10/15/2021         9037-01-1NC-73           759037         PROV SOILS-FIELUS POINT         9037         01         HELDS FOINT WWTP         CXX         10/15/2021         9037-01-1NC-73           759037         PROV SOILS-FIELUS POINT         9037         01         HELDS FOINT WWTP         CXX         10/15/2021         9037-01-1NC-73           759037         PROV SOILS-FIELUS POINT         9037         01         HELDS FOINT WWTP         CXX         10/17/2021         9037-01-1NC-73           759037         PROV SOILS-FIELUS POINT         9037         01         HELDS FOINT WWTP         CXX         10/17/2021         9037-01-1NC-73           759037         PROV SOILS-FIELUS POINT         9037         01         HELDS FOINT WWTP         CXX         10/17/2021         9037-01-1NC-73           759037         PROV SOILS-FIELUS POINT         9037         01         HELDS FOINT WWTP         CXX         10/17/2021         9037-01-1NC-73           759037         PROV SOILS-FIELUS POINT         9037         01         HELDS FOINT WWTP         CXX         10/17/2021         9037-01-1NC-73           759037         PROV SOILS-FIELUS FOINT         9037         11	6000884 6000883 60008738	Pound bund bunoq bunoq pound cound onuoq			PR-001NC-0-NETC PR-001
759037 PROV SOILS-FIELUS POINT         9097         01         FIELUS POINT         9097         01	6000883 6008238	punod punod punod punod			PR-00INC-0-NETC -PR-00INC-0-N
759037 PROV SOILS-FIELUS POINT         0097         11         FIELUS FOINT WWTP         C.X.         10/16/2021         9097-01-1NC-73           759037 PROV SOILS-FIELUS POINT         9097         11         FIELUS FOINT WWTP         C.X.         10/15/2021         9097-01-1NC-73           759037 PROV SOILS-FIELUS FOINT         9097         11         FIELUS FOINT WWTP         C.X.         10/15/2021         9097-01-1NC-73           759037 PROV SOILS-FIELUS FOINT         9097         11         FIELUS FOINT WWTP         C.X.         10/17/2021         9097-01-1NC-73           759037 PROV SOILS-FIELUS FOINT         9097         11         FIELUS FOINT WWTP         C.X.         10/17/2021         9097-01-1NC-73           759037 PROV SOILS-FIELUS FOINT         9097         11         FIELUS FOINT WWTP         C.X.         10/17/2021         9097-01-1NC-73           759037 PROV SOILS-FIELUS FOINT         9097         11         FIELUS FOINT WWTP         C.X.         10/17/2021         9097-01-1NC-73           759037 PROV SOILS-FIELUS FOINT         9097         11         FIELUS FOINT WWTP         C.X.         10/17/2021         9097-01-1NC-73           759037 PROV SOILS-FIELUS FOINT         9097         11         FIELUS FOINT WWTP         C.X.         10/17/2021         9097-01-1NC-73	6008738	punod punod punod punod			PR-00INC-0-NETC -PR-00INC-0-N
759097         PROV SOILS-FIELIS POINT         9097         01         FIELIS POINT WMTP         C/K         10/17/2021         9097-01-INC-73           759097         PROV SOILS-FIELIS POINT         9097         01         FIELIS POINT WMTP         C/K         10/17/2021         9097-01-INC-73           759097         PROV SOILS-FIELIS POINT         9097         01         FIELIS POINT WMTP         C/K         10/17/2021         9097-01-INC-73           759097         PROV SOILS-FIELIS POINT         9097         01         FIELIS POINT WMTP         C/K         10/17/2021         9097-01-INC-73           759097         PROV SOILS-FIELIS POINT         9097         01         FIELIS POINT WMTP         C/K         10/17/2021         9097-01-INC-73           759097         PROV SOILS-FIELIS POINT         9097         01         FIELIS POINT WMTP         C/K         10/17/2021         9097-01-INC-73           759097         PROV SOILS-FIELIS POINT         9097         01         FIELIS POINT WMTP         C/K         10/17/2021         9097-01-INC-73           759097         PROV SOILS-FIELIS POINT         9097         01         FIELIS POINT WMTP         C/K         10/17/2021         9097-01-INC-73           759097         PROV SOILS-FIELIS POINT         9097	000000	punod punod punod punod			PR-001NC-0-NETC PR-001NC-0-NETC PR-001NC-0-NETC PR-001NC-0-NETC PR-001NC-0-NETC PR-001NC-0-NETC PR-001NC-0-NETC PR-001NC-0-NETC PR-001NC-0-NETC PR-001NC-0-NETC PR-001NC-0-NETC
759897         PROV SOILS-FIELIS POINT         997         01         FIELIS POINT         997         01         117/2021         997-01-1NC-73           759897         PROV SOILS-FIELIS POINT         997         01         FIELIS POINT         997         01         117/2021         997-01-1NC-73           759897         PROV SOILS-FIELIS POINT         997         01         FIELIS POINT         997         01         117/2021         997-01-1NC-73           759897         PROV SOILS-FIELIS POINT         997         01         FIELIS POINT         997         01-1NC-73           759897         PROV SOILS-FIELIS POINT         997         01         FIELIS POINT         997         01         117/2021         997-01-1NC-73           759897         PROV SOILS-FIELIS POINT         997         01         FIELIS POINT         997         01         118/2021         997-01-1NC-73           759897         PROV SOILS-FIELIS POINT         997         01         FIELIS POINT WWTP         C/K         10/13/2021         997-01-1NC-73           759897         PROV SOILS-FIELIS POINT         997         01         FIELIS POINT WWTP         C/K         10/13/2021         997-01-1NC-73           759897         PROV SOILS-FIELIS POINT         997	01-INC-73 6000886 22.95	pound pound pound			PR-001NC-0-NETC -PR-001NC-0-NETC -PR-001NC-0-NETC -PR-001NC-0-NETC -PR-001NC-0-NETC -PR-001NC-0-NETC -PR-001NC-0-NETC -PR-001NC-0-NETC -PR-001NC-0-NETC -PR-001NC-0-NETC
75907         PROV SOILS-FIELDS POINT         9071         01         FIELDS POINT WWTP         CM         10/17/2021         9077-01-INC-73           759097         PROV SOILS-FIELDS POINT         9097         01         FIELDS POINT WWTP         CM         10/17/2021         9077-01-INC-73           759097         PROV SOILS-FIELDS POINT         9097         01         FIELDS POINT WWTP         CM         10/17/2021         9077-01-INC-73           759097         PROV SOILS-FIELDS POINT         9097         01         FIELDS POINT WWTP         CM         10/17/2021         9077-01-INC-73           759097         PROV SOILS-FIELDS POINT         9097         01         FIELDS POINT WWTP         CM         10/17/2021         9077-01-INC-73           759097         PROV SOILS-FIELDS POINT         9097         01         FIELDS POINT WWTP         CM         10/17/2021         9077-01-INC-73           759097         PROV SOILS-FIELDS POINT         9097         01         FIELDS POINT WWTP         CM         10/17/2021         9077-01-INC-73           759097         PROV SOILS-FIELDS POINT         9097         01         FIELDS POINT WWTP         CM         10/17/2021         9077-01-INC-73           759097         PROV SOILS-FIELDS POINT         9097         01	6000885	Pound Pound Pound			-PR-GOINC-0-NETC -PR-GOINC-0-NETC -PR-GOINC-0-NETC -PR-GOINC-0-NETC -PR-GOINC-0-NETC -PR-GOINC-0-NETC -PR-GOINC-0-NETC -PR-GOINC-0-NETC
75997         PROV SOILS-FIELDS POINT         9077         01         FIELDS POINT         PA	6008237	punod Pound			-PR-00INC-0-NETC -PR-00INC-0-NETC -PR-00INC-0-NETC -PR-00INC-0-NETC -PR-00INC-0-NETC -PR-00INC-0-NETC -PR-00INC-0-NETC
759037 PROV SOILS-FIELDS POINT         9037         01         FIELDS POINT         9037         01         FIELDS POINT WWTP         CXX         10/11/2021         9037-01-INC-73           759037 PROV SOILS-FIELDS POINT         9037         01         FIELDS POINT         9037         01         FIELDS POINT         9037         01         FIELDS POINT         9037-01-INC-73	6000888	puno <sub>6</sub>			-PR-00INC-0-NETC -PR-00INC-0-NETC -PR-00INC-0-NETC -PR-00INC-0-NETC -PR-00INC-0-NETC -PR-00INC-0-NETC
759097 PROV SOILS-FIELDS POINT         9097         01         FIELDS POINT WWTP         CAX         10/17/2021         9097-01-INC-73           759097 PROV SOILS-FIELDS POINT         9097         01         FIELDS POINT WWTP         CAX         10/18/2021         9097-01-INC-73           759097 PROV SOILS-FIELDS POINT         9097         01         FIELDS POINT WWTP         CAX         10/18/2021         9097-01-INC-73           759097 PROV SOILS-FIELDS POINT         9097         01         FIELDS POINT WWTP         CAX         10/18/2021         9097-01-INC-73           759097 PROV SOILS-FIELDS POINT         9097         01         FIELDS POINT WWTP         CAX         10/19/2021         9097-01-INC-73           759097 PROV SOILS-FIELDS POINT         9097         01         FIELDS POINT WWTP         CAX         10/19/2021         9097-01-INC-73           759097 PROV SOILS-FIELDS POINT         9097         01         FIELDS POINT WWTP         CAX         10/19/2021         9097-01-INC-73           759097 PROV SOILS-FIELDS POINT         9097         01         FIELDS POINT WWTP         CAX         10/19/2021         9097-01-INC-73           759097 PROV SOILS-FIELDS POINT         9097         01         FIELDS POINT WWTP         CAX         10/20/2021         9097-01-INC-73 <t< td=""><td>6000887</td><td>punod</td><td></td><td></td><td>-PR-00INC-0-NET( -PR-00INC-0-NET( -PR-00INC-0-NET( -PR-00INC-0-NET( -PR-00INC-0-NET(</td></t<>	6000887	punod			-PR-00INC-0-NET( -PR-00INC-0-NET( -PR-00INC-0-NET( -PR-00INC-0-NET( -PR-00INC-0-NET(
759037 PROV SOILS-FELDS POINT         903         01         FELDS POINT WWTP         CAK         10/18/2021         9037-01-INC-73           759037 PROV SOILS-FELDS POINT         9037         01         FELDS POINT WWTP         CAK         10/18/2021         9037-01-INC-73           759037 PROV SOILS-FELDS POINT         9037         01         FELDS POINT WWTP         CAK         10/18/2021         9037-01-INC-73           759037 PROV SOILS-FELDS POINT         9037         01         FELDS POINT WWTP         CAK         10/18/2021         9037-01-INC-73           759037 PROV SOILS-FELDS POINT         9037         01         FELDS POINT WWTP         CAK         10/18/2021         9037-01-INC-73           759037 PROV SOILS-FELDS POINT         9037         01         FELDS POINT WWTP         CAK         10/19/2021         9037-01-INC-73           759037 PROV SOILS-FELDS POINT         9037         01         FELDS POINT WWTP         CAK         10/19/2021         9037-01-INC-73           759037 PROV SOILS-FELDS POINT         9037         01         FELDS POINT WWTP         CAK         10/19/2021         9037-01-INC-73           759037 PROV SOILS-FELDS POINT         9037         01         FELDS POINT WWTP         CAK         10/20/2021         9037-01-INC-73           759037 PROV SOILS	6000889				-PR-00INC-0-NET -PR-00INC-0-NET -PR-00INC-0-NET -PR-00INC-0-NET
759037 PROV SOILS-FIELDS POINT         903         01         FIELDS POINT WWTP         C/K         10/18/2021         9037-01-INC-73           759037 PROV SOILS-FIELDS POINT         9037         01         FIELDS POINT WWTP         C/K         10/18/2021         9037-01-INC-73           759037 PROV SOILS-FIELDS POINT         9037         01         FIELDS POINT WWTP         C/K         10/18/2021         9037-01-INC-73           759037 PROV SOILS-FIELDS POINT         9037         01         FIELDS POINT WWTP         C/K         10/18/2021         9037-01-INC-73           759037 PROV SOILS-FIELDS POINT         9037         01         FIELDS POINT WWTP         C/K         10/19/2021         9037-01-INC-73           759037 PROV SOILS-FIELDS POINT         9037         01         FIELDS POINT WWTP         C/K         10/19/2021         9037-01-INC-73           759037 PROV SOILS-FIELDS POINT         9037         01         FIELDS POINT WWTP         C/K         10/19/2021         9037-01-INC-73           759037 PROV SOILS-FIELDS POINT         9037         01         FIELDS POINT WWTP         C/K         10/12/2021         9037-01-INC-73           759037 PROV SOILS-FIELDS POINT         9037         01         FIELDS POINT WWTP         C/K         10/12/2021         9037-01-INC-73 <td< td=""><td>6000890</td><td>punoc</td><td></td><td></td><td>-PR-00INC-0-NETC -PR-00INC-0-NETC -PR-00INC-0-NETC</td></td<>	6000890	punoc			-PR-00INC-0-NETC -PR-00INC-0-NETC -PR-00INC-0-NETC
75907         PROV SOILS-FIELDS POINT         9097         01         FIELDS POINT WWTP         CM         10/18/2021         9097-01-INC-73           759097         PROV SOILS-FIELDS POINT         9097         01         FIELDS POINT WWTP         CM         10/18/2021         9097-01-INC-73           759097         PROV SOILS-FIELDS POINT         9097         01         FIELDS POINT WWTP         CM         10/19/2021         9097-01-INC-73           759097         PROV SOILS-FIELDS POINT         9097         01         FIELDS POINT WWTP         CM         10/19/2021         9097-01-INC-73           759097         PROV SOILS-FIELDS POINT         9097         01         FIELDS POINT WWTP         CM         10/19/2021         9097-01-INC-73           759097         PROV SOILS-FIELDS POINT         9097         01         FIELDS POINT WWTP         CM         10/12/2021         9097-01-INC-73           759097         PROV SOILS-FIELDS POINT         9097         01         FIELDS POINT WWTP         CM         10/22/2021         9097-01-INC-73           759097         PROV SOILS-FIELDS POINT         9097         01         FIELDS POINT WWTP         CM         10/22/2021         9097-01-INC-73           759097         PROV SOILS-FIELDS POINT         9097         01	6000891	punod			-PR-00INC-0-NETC
759037 PROV SOILS-FIELDS POINT         9097         01         FIELDS POINT WWTP         CMX         10/13/2021         9097-01-INC-73           759037 PROV SOILS-FIELDS POINT         9097         01         FIELDS POINT         9097-01-INC-73         9097-0	6000894	Pound			-PIK-UUINC-U-INET C
759037 PROV SOILS-FIELDS POINT         9037         01         FIELDS POINT WWTP         CXX         10/19/2021         9037-01-INC-73           759037 PROV SOILS-FIELDS POINT         9037         01         FIELDS POINT WWTP         CXX         10/19/2021         9037-01-INC-73           759037 PROV SOILS-FIELDS POINT         9037         01         FIELDS POINT WWTP         CXX         10/19/2021         9037-01-INC-73           759037 PROV SOILS-FIELDS POINT         9037         01         FIELDS POINT WWTP         CXX         10/12/2021         9037-01-INC-73           759037 PROV SOILS-FIELDS POINT         9037         01         FIELDS POINT WWTP         CAX         10/12/2021         9037-01-INC-73           759037 PROV SOILS-FIELDS POINT         9037         01         FIELDS POINT WWTP         CAX         10/22/2021         9037-01-INC-73           759037 PROV SOILS-FIELDS POINT         9037         01         FIELDS POINT WWTP         CAX         10/22/2021         9037-01-INC-73           759037 PROV SOILS-FIELDS POINT         9037         01         FIELDS POINT WWTP         CAX         10/22/2021         9037-01-INC-73           759037 PROV SOILS-FIELDS POINT         9037         01         FIELDS POINT WWTP         CAX         10/22/2021         9037-01-INC-73 <t< td=""><td>6000893</td><td>Pound</td><td></td><td>200</td><td>DO COMP O METC</td></t<>	6000893	Pound		200	DO COMP O METC
759037 PROV SOILS-FIELDS POINT         9037         01         FIELDS POINT WWTP         C.K.         10/19/2021         9037-01-INC-73           759037 PROV SOILS-FIELDS POINT         9097         01         FIELDS POINT WWTP         C.K.         10/19/2021         9097-01-INC-73           759037 PROV SOILS-FIELDS POINT         9097         01         FIELDS POINT WWTP         C.K.         10/19/2021         9097-01-INC-73           759037 PROV SOILS-FIELDS POINT         9097         01         FIELDS POINT WWTP         C.K.         10/20/2021         9097-01-INC-73           759037 PROV SOILS-FIELDS POINT         9097         01         FIELDS POINT WWTP         C.K.         10/20/2021         9097-01-INC-73           759037 PROV SOILS-FIELDS POINT         9097         01         FIELDS POINT WWTP         C.K.         10/22/2021         9097-01-INC-73           759037 PROV SOILS-FIELDS POINT         9097         01         FIELDS POINT WWTP         C.K.         10/22/2021         9097-01-INC-73           759037 PROV SOILS-FIELDS POINT         9097         01         FIELDS POINT WWTP         C.K.         10/22/2021         9097-01-INC-73           759037 PROV SOILS-FIELDS POINT         9097         01         FIELDS POINT WWTP         C.K.         10/22/2021         9097-01-INC-73	6000892				RI-PR-CUINC-U-IVETC
759097 PROV SOILS-FIELDS POINT         9097         01         FIELDS POINT WWTP         CAX         10/19/2021         9097-01-INC-73           759097 PROV SOILS-FIELDS POINT         9097         01         FIELDS POINT WWTP         CAX         10/29/2021         9097-01-INC-73           759097 PROV SOILS-FIELDS POINT         9097         01         FIELDS POINT WWTP         CAX         10/20/2021         9097-01-INC-73           759097 PROV SOILS-FIELDS POINT         9097         01         FIELDS POINT WWTP         CAX         10/20/2021         9097-01-INC-73           759097 PROV SOILS-FIELDS POINT         9097         01         FIELDS POINT WWTP         CAX         10/22/2021         9097-01-INC-73           759097 PROV SOILS-FIELDS POINT         9097         01         FIELDS POINT WWTP         CAX         10/22/2021         9097-01-INC-73           759097 PROV SOILS-FIELDS POINT         9097         01         FIELDS POINT WWTP         CAX         10/22/2021         9097-01-INC-73           759097 PROV SOILS-FIELDS POINT         9097         01         FIELDS POINT WWTP         CAX         10/22/2021         9097-01-INC-73           759097 PROV SOILS-FIELDS POINT         9097         01         FIELDS POINT WWTP         CAX         10/22/2021         9097-01-INC-73 <t< td=""><td>6000896</td><td>DUNOY</td><td>00.000 00</td><td>1710 F0 5</td><td>PL-PR-DOINC-0-NETC-</td></t<>	6000896	DUNOY	00.000 00	1710 F0 5	PL-PR-DOINC-0-NETC-
759097 RROV SOILS-FIELDS POINT         9097         01         FIELDS POINT WWTP         CAX         10/20/2021         9097-01-INC-73           759097 RROV SOILS-FIELDS POINT         9097         01         FIELDS POINT WWTP         CAX         10/20/2021         9097-01-INC-73           759097 PROV SOILS-FIELDS POINT         9097         01         FIELDS POINT WWTP         CAX         10/20/2021         9097-01-INC-73           759097 PROV SOILS-FIELDS POINT         9097         01         FIELDS POINT WWTP         CAX         10/20/2021         9097-01-INC-73           759097 PROV SOILS-FIELDS POINT         9097         01         FIELDS POINT WWTP         CAX         10/22/2021         9097-01-INC-73           759097 PROV SOILS-FIELDS POINT         9097         01         FIELDS POINT WWTP         CAX         10/22/2021         9097-01-INC-73           759097 PROV SOILS-FIELDS POINT         9097         01         FIELDS POINT WWTP         CAX         10/22/2021         9097-01-INC-73           759097 PROV SOILS-FIELDS POINT         9097         01         FIELDS POINT WWTP         CAX         10/22/2021         9097-01-INC-73           759097 PROV SOILS-FIELDS POINT         9097         01         FIELDS POINT WWTP         CAX         10/22/2021         9097-01-INC-73 <t< td=""><td></td><td>Bound DarTon</td><td></td><td></td><td>RI-PR-DOINC-0-NETC-</td></t<>		Bound DarTon			RI-PR-DOINC-0-NETC-
759097 PROV SOILS-FELUS POINT         9097         01         FIELUS POINT WWTP         CAX         10/20/2021         9097-01-INC-73           759097 PROV SOILS-FELUS POINT         9097         01         FIELUS POINT WWTP         CAX         10/20/2021         9097-01-INC-73           759097 PROV SOILS-FELUS POINT         9097         01         FIELUS POINT WWTP         CAX         10/20/2021         9097-01-INC-73           759097 PROV SOILS-FELUS POINT         9097         01         FIELUS POINT WWTP         CAX         10/22/2021         9097-01-INC-73           759097 PROV SOILS-FELUS POINT         9097         01         FIELUS POINT WWTP         CAX         10/22/2021         9097-01-INC-73           759097 PROV SOILS-FELUS POINT         9097         01         FIELUS POINT WWTP         CAX         10/22/2021         9097-01-INC-73           759097 PROV SOILS-FELUS POINT         9097         01         FIELUS POINT WWTP         CAX         10/22/2021         9097-01-INC-73           759097 PROV SOILS-FELUS POINT         9097         01         FIELUS POINT WWTP         CAX         10/22/2021         9097-01-INC-73           759097 PROV SOILS-FELUS POINT         9097         01         FIELUS POINT WWTP         CAX         10/22/2021         9097-01-INC-73           759097	0000000	Dound		145	RI-PR-DOINC-0-NETC-
759037 PROV SOILS-FIELDS POINT         9097         01         FIELDS FONIT         9077         01         FIELDS FONIT         WWTP         CAK         10/22/2021         9097         01-1NC-73           759097 PROV SOILS-FIELDS POINT         9097         01         FIELDS FONIT         WWTP         CAK         10/22/2021         9097-01-INC-73           759097 PROV SOILS-FIELDS POINT         9097         01         FIELDS FONIT         WWTP         CAK         10/22/2021         9097-01-INC-73           759097 PROV SOILS-FIELDS POINT         9097         01         FIELDS FONIT         WWTP         CAK         10/22/2021         9097-01-I	100000	Pound			RI-PR-DOINC-0-NETC-
759037         PROV SOILS-FIELDS POINT         9097         01         FIELDS FOINT WWYTP         CAX         10/20/2021         9097-01-INC-73           759037         PROV SOILS-FIELDS POINT         9097         01         FIELDS FOINT WWYTP         CAX         10/21/2021         9097-01-INC-73           759037         PROV SOILS-FIELDS POINT         9097         01         FIELDS POINT WWTP         CAX         10/21/2021         9097-01-INC-73           759097         PROV SOILS-FIELDS POINT         9097         01         FIELDS POINT WWTP         CAX         10/21/2021         9097-01-INC-73           759097         PROV SOILS-FIELDS POINT         9097         01         FIELDS POINT WWTP         CAX         10/21/2021         9097-01-INC-73           759097         PROV SOILS-FIELDS POINT         9097         01         FIELDS POINT WWTP         CAX         10/22/2021         9097-01-INC-73           759097         PROV SOILS-FIELDS POINT         9097         01         FIELDS POINT WWTP         CAX         10/22/2021         9097-01-INC-73           759097         PROV SOILS-FIELDS POINT         9097         01         FIELDS POINT WWTP         CAX         10/22/2021         9097-01-INC-73           759097         PROV SOILS-FIELDS POINT         9097 <t< td=""><td>600000</td><td>Pound</td><td></td><td></td><td>RI-PR-00INC-0-NETC-</td></t<>	600000	Pound			RI-PR-00INC-0-NETC-
759097 PROV SOIGS-FIELDS POINT         907         01         FIELDS POINT WWTP         CAX         10/20/2021         9097-01-INC-73           759097 PROV SOIGS-FIELDS POINT         9097         01         FIELDS POINT WWTP         CAX         10/21/2021         9097-01-INC-73           759097 PROV SOIGS-FIELDS POINT         9097         01         FIELDS POINT WWTP         CAX         10/21/2021         9097-01-INC-73           759097 PROV SOIGS-FIELDS POINT         9097         01         FIELDS POINT WWTP         CAX         10/21/2021         9097-01-INC-73           759097 PROV SOIGS-FIELDS POINT         9097         01         FIELDS POINT WWTP         CAX         10/22/2021         9097-01-INC-73           759097 PROV SOIGS-FIELDS POINT         9097         01         FIELDS POINT WWTP         CAX         10/22/2021         9097-01-INC-73           759097 PROV SOIGS-FIELDS POINT         9097         01         FIELDS POINT WWTP         CAX         10/22/2021         9097-01-INC-73           759097 PROV SOIGS-FIELDS POINT         9097         01         FIELDS POINT WWTP         CAX         10/22/2021         9097-01-INC-73           759097 PROV SOIGS-FIELDS POINT         9097         01         FIELDS POINT WWTP         CAX         10/22/2021         9097-01-INC-73 <td< td=""><td>1060009</td><td>Pound</td><td></td><td></td><td>RI-PR-00INC-0-NETC-</td></td<>	1060009	Pound			RI-PR-00INC-0-NETC-
759097 PROV SOILS-FIELDS POINT         9097         01         FIELDS POINT WWTP         CAX         10/21/2021         9097-01-INC-73           759097 PROV SOILS-FIELDS POINT         9097         01         FIELDS POINT WWTP         CAX         10/21/2021         9097-01-INC-73           759097 PROV SOILS-FIELDS POINT         9097         01         FIELDS POINT WWTP         CAX         10/21/2021         9097-01-INC-73           759097 PROV SOILS-FIELDS POINT         9097         01         FIELDS POINT WWTP         CAX         10/22/2021         9097-01-INC-73           759097 PROV SOILS-FIELDS POINT         9097         01         FIELDS POINT WWTP         CAX         10/22/2021         9097-01-INC-73           759097 PROV SOILS-FIELDS POINT         9097         01         FIELDS POINT WWTP         CAX         10/22/2021         9097-01-INC-73           759097 PROV SOILS-FIELDS POINT         9097         01         FIELDS POINT WWTP         CAX         10/22/2021         9097-01-INC-73           759097 PROV SOILS-FIELDS POINT         9097         01         FIELDS POINT WWTP         CAX         10/22/2021         9097-01-INC-73           759097 PROV SOILS-FIELDS POINT         9097         01         FIELDS POINT WWTP         CAX         10/22/2021         9097-01-INC-73 <t< td=""><td>0060009</td><td>Pound</td><td>on 51340</td><td>4.95 RI-I</td><td>RI-PR-DOINC-0-NETC-</td></t<>	0060009	Pound	on 51340	4.95 RI-I	RI-PR-DOINC-0-NETC-
759097         PROV SOILS-FIELDS POINT         9097         01         FIELDS POINT WWTP         C/K         10/21/2021         9097-01-INC-73           759097         PROV SOILS-FIELDS POINT         9097         01         FIELDS POINT WWTP         C/K         10/21/2021         9097-01-INC-73           759097         PROV SOILS-FIELDS POINT         9097         01         FIELDS POINT WWTP         C/K         10/22/2021         9097-01-INC-73           759097         PROV SOILS-FIELDS POINT         9097         01         FIELDS POINT WWTP         C/K         10/22/2021         9097-01-INC-73           759097         PROV SOILS-FIELDS POINT         9097         01         FIELDS POINT WWTP         C/K         10/22/2021         9097-01-INC-73           759097         PROV SOILS-FIELDS POINT         9097         01         FIELDS POINT WWTP         C/K         10/22/2021         9097-01-INC-73           759097         PROV SOILS-FIELDS POINT         9097         01         FIELDS POINT WWTP         C/K         10/22/2021         9097-01-INC-73           759097         PROV SOILS-FIELDS POINT         9097         01         FIELDS POINT WWTP         C/K         10/22/2021         9097-01-INC-73           759097         PROV SOILS-FIELDS POINT         9097		Pound	on 59860	5.11 RI-I	RI-PR-00INC-0-NETC-
759097         PROV SOILS-FIELDS         9097         01         FIELDS         9097         9097         01         FIELDS         9097         9097         9097         9097         9097         9097         9097         FIELDS	7-01-INC-73 6000906 17.07	Pound Dry Ton	9772) 63	5.48 RI-I	RI-PR-00INC-0-NETC-
759097         PROV SOILS-FIELDS         9097         01         FIELDS         9097         9097         9097 </td <td>6000907</td> <td>Pound Dry Ton</td> <td>on 56742</td> <td>4.84 RI-I</td> <td>RI-PR-00INC-0-NETC-</td>	6000907	Pound Dry Ton	on 56742	4.84 RI-I	RI-PR-00INC-0-NETC-
759097         PROV SOILS-FIELDS POINT         9097         01         FIELDS POINT WWTP         CAK         10/22/2021         9097-01-INC-73           759097         PROV SOILS-FIELDS POINT         9097         01         FIELDS POINT WWTP         CAK         10/22/2021         9097-01-INC-73           759097         PROV SOILS-FIELDS POINT         9097         01         FIELDS POINT WWTP         CAK         10/22/2021         9097-01-INC-73           759097         PROV SOILS-FIELDS POINT         9097         01         FIELDS POINT         9097-01-INC-73           759097         PROV SOILS-FIELDS POINT         9097         01         FIELDS POINT         9097-01-INC-73           759097         PROV SOILS-FIELDS POINT         9097         01         FIELDS POINT WWTP         CAK         10/22/2021         9097-01-INC-73           759097         PROV SOILS-FIELDS POINT         9097         01         FIELDS POINT WWTP         CAK         10/22/2021         9097-01-INC-73           759097         PROV SOILS-FIELDS POINT         9097         01         FIELDS POINT WWTP         CAK         10/22/2021         9097-01-INC-73           759097         PROV SOILS-FIELDS POINT         9097         01         FIELDS POINT WWTP         CAK         10/22/2021         9097	7-01-INC-73 6000904 17.07	Pound Dry Ton	on 59280	5.06 RI-I	RI-PR-00INC-0-NETC-
759037 PROV SOILS-FIELDS POINT         9097         01         FIELDS POINT WWTP         CAK         10/22/2021         9097-01-INC-73           759097 PROV SOILS-FIELDS POINT         9097         01         FIELDS POINT WWTP         CAK         10/22/2021         9097-01-INC-73           759097 PROV SOILS-FIELDS POINT         9097         01         FIELDS POINT WWTP         CAK         10/22/2021         9097-01-INC-73           759097 PROV SOILS-FIELDS POINT         9097         01         FIELDS POINT WWTP         CAK         10/22/2021         9097-01-INC-73           759097 PROV SOILS-FIELDS POINT         9097         01         FIELDS POINT WWTP         CAK         10/22/2021         9097-01-INC-73           759097 PROV SOILS-FIELDS POINT         9097         01         FIELDS POINT WWTP         CAK         10/23/2021         9097-01-INC-73           759097 PROV SOILS-FIELDS POINT         9097         01         FIELDS POINT WWTP         CAK         10/23/2021         9097-01-INC-73           759097 PROV SOILS-FIELDS POINT         9097         01         FIELDS POINT WWTP         CAK         10/23/2021         9097-01-INC-73           759097 PROV SOILS-FIELDS POINT         9097         01         FIELDS POINT WWTP         CAK         10/23/2021         9097-01-INC-73 <t< td=""><td>6060009</td><td>Pound Dry Ton</td><td></td><td></td><td>RI-PR-00INC-0-NETC-</td></t<>	6060009	Pound Dry Ton			RI-PR-00INC-0-NETC-
759037 PROV SOILS-FIELDS POINT         9037         01         FIELDS POINT WWTP         CAK         10/22/2021         9097-01-INC-73           759097 PROV SOILS-FIELDS POINT         9037         01         FIELDS POINT WWTP         CAK         10/22/2021         9097-01-INC-73           759097 PROV SOILS-FIELDS POINT         9037         01         FIELDS POINT WWTP         CAK         10/22/2021         9097-01-INC-73           759097 PROV SOILS-FIELDS POINT         9037         01         FIELDS POINT WWTP         CAK         10/23/2021         9097-01-INC-73           759097 PROV SOILS-FIELDS POINT         9037         01         FIELDS POINT WWTP         CAK         10/23/2021         9097-01-INC-73           759097 PROV SOILS-FIELDS POINT         9037         01         FIELDS POINT WWTP         CAK         10/23/2021         9097-01-INC-73           759097 PROV SOILS-FIELDS POINT         9097         01         FIELDS POINT WWTP         CAK         10/23/2021         9097-01-INC-73           759097 PROV SOILS-FIELDS POINT         9097         01         FIELDS POINT WWTP         CAK         10/23/2021         9097-01-INC-73           759097 PROV SOILS-FIELDS POINT         9097         01         FIELDS POINT WWTP         CAK         10/23/2021         9097-01-INC-73 <t< td=""><td>6000912</td><td>Pound Dry Ton</td><td></td><td></td><td>RI-PR-00INC-0-NETC-</td></t<>	6000912	Pound Dry Ton			RI-PR-00INC-0-NETC-
759037 PROV SOILS-FIELDS POINT         9097         01         FIELDS POINT WWTP         CAK         10/22/2021         9097-01-INC-73           759097 PROV SOILS-FIELDS POINT         9097         01         FIELDS POINT WWTP         CAK         10/23/2021         9097-01-INC-73           759097 PROV SOILS-FIELDS POINT         9097         01         FIELDS POINT WWTP         CAK         10/23/2021         9097-01-INC-73           759097 PROV SOILS-FIELDS POINT         9097         01         FIELDS POINT WWTP         CAK         10/23/2021         9097-01-INC-73           759097 PROV SOILS-FIELDS POINT         9097         01         FIELDS POINT WWTP         CAK         10/23/2021         9097-01-INC-73           759097 PROV SOILS-FIELDS POINT         9097         01         FIELDS POINT WWTP         CAK         10/23/2021         9097-01-INC-73           759097 PROV SOILS-FIELDS POINT         9097         01         FIELDS POINT WWTP         CAK         10/23/2021         9097-01-INC-73           759097 PROV SOILS-FIELDS POINT         9097         01         FIELDS POINT WWTP         CAK         10/23/2021         9097-01-INC-73           759097 PROV SOILS-FIELDS POINT         9097         01         FIELDS POINT WWTP         CAK         10/23/2021         9097-01-INC-73 <t< td=""><td>6000911</td><td>Pound</td><td></td><td></td><td>RI-PR-00INC-0-NETC-</td></t<>	6000911	Pound			RI-PR-00INC-0-NETC-
759037         PROV SOILS-FIELDS POINT         9097         01         FIELDS POINT WWTP         CAK         10/23/2021         9097-01-INC-73           759097         PROV SOILS-FIELDS POINT         9097         01         FIELDS POINT WWTP         CAK         10/23/2021         9097-01-INC-73           759097         PROV SOILS-FIELDS POINT         9097         01         FIELDS POINT WWTP         CAK         10/23/2021         9097-01-INC-73           759097         PROV SOILS-FIELDS POINT         9097         01         FIELDS POINT         9097         01         FIELDS POINT         9097-01-INC-73           759097         PROV SOILS-FIELDS POINT         9097         01         FIELDS POINT         9097-01-INC-73           759097         PROV SOILS-FIELDS POINT         9097         01         FIELDS POINT         9097-01-INC-73           759097         PROV SOILS-FIELDS POINT         9097         01         FIELDS POINT WWTP         CAK         10/24/2021         9097-01-INC-73           759097         PROV SOILS-FIELDS POINT         9097         01         FIELDS POINT WWTP         CAK         10/24/2021         9097-01-INC-73           759097         PROV SOILS-FIELDS POINT         9097         01         FIELDS POINT WWTP         CAK         10/24/2021 <td>6000910</td> <td>Pound</td> <td></td> <td></td> <td>RI-PR-00INC-0-NETC</td>	6000910	Pound			RI-PR-00INC-0-NETC
759097 PROV SOILS-FIELDS POINT         9097         01         FIELDS POINT WWTP         CAK         10/23/2021         9097-01-INC-73           759097 PROV SOILS-FIELDS POINT         9097         01         FIELDS POINT WWTP         CAK         10/23/2021         9097-01-INC-73           759097 PROV SOILS-FIELDS POINT         9097         01         FIELDS POINT WWTP         CAK         10/23/2021         9097-01-INC-73           759097 PROV SOILS-FIELDS POINT         9097         01         FIELDS POINT         WWTP         CAK         10/24/2021         9097-01-INC-73           759097 PROV SOILS-FIELDS POINT         9097         01         FIELDS POINT         WWTP         CAK         10/24/2021         9097-01-INC-73           759097 PROV SOILS-FIELDS POINT         9097         01         FIELDS POINT WWTP         CAK         10/24/2021         9097-01-INC-73           759097 PROV SOILS-FIELDS POINT         9097         01         FIELDS POINT WWTP         CAK         10/24/2021         9097-01-INC-73           759097 PROV SOILS-FIELDS POINT         9097         01         FIELDS POINT WWTP         CAK         10/24/2021         9097-01-INC-73           759097 PROV SOILS-FIELDS POINT         9097         01         FIELDS POINT WWTP         CAK         10/24/2021         9097-01-INC-73<	6000913	Found			RI-PR-00INC-0-NETC
759097 PROV SOILS-FIELDS POINT 9097 01 FIELDS POINT WWTP CAK 10/23/2021 9097-01-INC-73 759097 PROV SOILS-FIELDS POINT 9097 01 FIELDS POINT WWTP CAK 10/23/2021 9097-01-INC-73 759097 PROV SOILS-FIELDS POINT 9097 01 FIELDS POINT WWTP CAK 10/24/2021 9097-01-INC-73 759097 PROV SOILS-FIELDS POINT 9097 01 FIELDS POINT WWTP CAK 10/24/2021 9097-01-INC-73 759097 PROV SOILS-FIELDS POINT 9097 01 FIELDS POINT WWTP CAK 10/24/2021 9097-01-INC-73 759097 PROV SOILS-FIELDS POINT 9097 01 FIELDS POINT WWTP CAK 10/24/2021 9097-01-INC-73 759097 PROV SOILS-FIELDS POINT 9097 01 FIELDS POINT WWTP CAK 10/24/2021 9097-01-INC-73	6000914	Pound			RI-PR-UOINC-O-NETC
759097 PROV SOILS-FIELDS POINT 9097 01 FIELDS POINT WWTP CAK 10/23/2021 9097-01-INC-73 759097 PROV SOILS-FIELDS POINT 9097 01 FIELDS POINT WWTP CAK 10/24/2021 9097-01-INC-73 759097 PROV SOILS-FIELDS POINT 9097 01 FIELDS POINT WWTP CAK 10/24/2021 9097-01-INC-73 759097 PROV SOILS-FIELDS POINT 9097 01 FIELDS POINT WWTP CAK 10/24/2021 9097-01-INC-73 759097 PROV SOILS-FIELDS POINT 9097 01 FIELDS POINT WWTP CAK 10/24/2021 9097-01-INC-73	6000917	Pound			M-PR-UDINC-U-NETC
759097 PROV SOILS-FIELDS POINT 9097 01 FIELDS POINT WWTP CAK 10/24/2021 9097-01-INC-73 759097 PROV SOILS-FIELDS POINT 9097 01 FIELDS POINT WWTP CAK 10/24/2021 9097-01-INC-73 759097 PROV SOILS-FIELDS POINT 9097 01 FIELDS POINT WWTP CAK 10/24/2021 9097-01-INC-73 759097 PROV SOILS-FIELDS POINT 9097 01 FIELDS POINT WWTP CAK 10/24/2021 9097-01-INC-73	6000915	Pound	00 61360	-14 PT-1	RI-PR-UDINC-U-NETC- DE-DD-DDINC-0-NETC-
759097 PROV SOILS-FIELDS POINT 9097 01 FIELDS POINT WWIP CAK 10/24/2021 9097-01-1NL-73 759097 PROV SOILS-FIELDS POINT 9097 01 FIELDS POINT WWTP CAK 10/24/2021 9097-01-INC-73 759097 PROV SOILS-FIELDS POINT 9097 01 FIELDS POINT WWTP CAK 10/24/2021 9097-01-INC-73	7-01-INC-/3 6000916 24.24	Pound Dry ton			RI-PR-DDINC-0-NETC-
759097 PROV SOILS-FIELDS POINT 9097 01 FIELDS POINT WWTP CAK 10/24/2021 9097-01-INC-73 759097 PROV SOILS-FIELDS POINT 9097 01 FIELDS POINT WWTP CAK 10/24/2021 9097-01-INC-73 1	OTENNO	Downd			RI-PR-DDINC-0-NETC-
12202/ LKON 2012-LIELDS FUIL 303/ AT LIELDS FUIL AND A THE CALL TO THE AND A THE STATE AND A T	6000919	Pound			RI-PR-00INC-0-NETC-
7EGA07 0D/VV 6/VI 6. ELELING D/VINT 9/097 01 ELELING D/VINT P/V/WTP CAK 10/25/2021 9/097-01-INC-73	6000923	Pound	on 65940	. =	RI-PR-00INC-0-NETC-
1 FILL TO THE TANK THE TANK THE TANK TO THE TO THE TANK T	6000925	Pound			RI-PR-00INC-0-NETC-

	50'/T		IOIA		08.34	% SULIDS AVG:	8						2 SCUM LOADS TOTAL	
	17 00	TOTAL COLING.	TOTA		66.00	COLLOG ALCO.								Ĺ
RI-PR-00INC-0-NETC- RI-PR-00INC-0-NETC-	8.63 8.46 17.09	3000 6000	Dry Ton Dry Ton	Gallon Gallon	69.02 67.62	102 103	9097-01-INC-SCUM 9097-01-INC-SCUM	10/13/2021 10/29/2021	Ц	FIELDS POINT WWTP FIELDS POINT WWTP	01 01	76097	759097 PROV SOILS-FIELDS POINT 900 759097 PROV SOILS-FIELDS POINT 900	487537 501704
	618.52	TOTAL CAKE:	TOT		22.121	% SOLIDS AVG:	*						98 CAKE LOADS TOTAL	$\square$
	39.22	359640								S	TOTAL	RIRC -	7 CAKE LOADS - OUTSIDE DISPOSAL - RIRC - TOTAI	
RI-PR-OLFIL-O-RIRC-	6,15	54260		Pound	22.66	6000943	9097-01-DISP	10/29/2021	CAK	FIELDS POINT WWTP		2606	759097 PROV SOILS-FIELDS POINT	202105
RI-PR-OLFIL-O-RIRC-	3,09	45660		Pound	13.52	600920	9097-01-DISP	10/25/2021	CAK	FIELDS POINT WWTP		2606	759097 PROV SOILS-FIELDS POINT	006565
RI-PR-OLFIL-O-RIRC-	4.84 7.56	56720 63800	Dry Ton	Pound	23.69	6000903 6000908	9097-01-DISP ana7-01-DISP	10/21/2021	CAK	FIELDS POINT WWTP	5 8	2000		494899
RI-PR-OLFIL-O-RIRC- BI DD ALCIL A DIDC	6.30	48660		Pound	25.89	6000878	9097-01-DISP	10/13/2021	CAK	FIELDS POINT WWTP		2606		492326
RI-PR-OLFIL-O-RIRC- RI-PR-OLFIL-O-RIRC-	4,44 6.86	35580 54960	I Dry Ton I Dry Ton	Pound	24.96 24.96	6000875 6000876	9097-01-DISP 9097-01-DISP	10/12/2021 10/12/2021	CAK	FIELDS POINT WWTP FIELDS POINT WWTP	10	7606	759097 PROV SOILS-FIELDS POINT 759097 PROV SOILS-FIELDS POINT	487534
	41.10	329080										S:	2	
CT-NH-DDINC-0-WATB-	5 77	48580	Dry Ton	Pound	24.69	6000880	17-201-10-709	10/14/2021	CAK	FIELDS POINT WWTP	5 5	7909	759097 PROV SOILS-FIELDS POINT	4.95804
CT-NH-00INC-0-WATB-	5.38	41560		Pound	25.89	6000877	9097-01-INC-71	10/13/2021	CAK	FIELDS POINT WWTP		2606		196987
CT-NH-00INC-0-WATB-	5.87	47020	Dry Ton	Pound	24.96	6000874	TZ-201-T0-7806	10/12/2021	CAK CAK	FIELDS POINT WWTP	10	1606	759097 PROV SOILS-FIELUS POINT 759097 PROV SOILS-FIELDS POINT	096987
CT-NH-00INC-0-WATB-	5.59	44920		Pound	24.9	6000871	17-2NI-10-720	10/11/2021	CAK	FIELDS POINT WWTP		2007		2.95816
CT-NH-DOINC-0-WATB-	6.45	51820	Dry Ton	Pound	24.9	6000872	9097-01-INC-71	10/11/2021	CAK	FIFI DS POINT WWTP	5	9097		105010
KI-PK-MJINC-U-INETC-	538.20	4895484	Dry Ion	Pound	17.84	6000951	9097-01-INC-73	10/31/2021	CAK	FIELDS POINT WWTP	01	9097	759097 PROV SOILS-FIELDS POINT 909	501802
RI-PR-00INC-0-NETC-	5.73	64240		Pound	17.84	6000953	9097-01-INC-73	10/31/2021	CK	FIELDS POINT WWTP		2606		501809
RI-PR-00INC-0-NETC-	7.27	58800	Drv Ton	Pound	24.71	6000947	909/-01-INC-73 9097-01-INC-73	10/30/2021	CAK	FIELDS POINT WWTP	5 5	7000	759097 PROV SOILS-FIELDS POINT	501800
RI-PR-DOINC-O-NETC-	6.27	50760		Pound	24.71	6000955	9097-01-INC-73	10/30/2021	CAK	FIELDS POINT WWTP		1606		501812
RI-PR-00INC-0-NETC-	7.22	58460		Pound	24.71	6000952	6097-01-INC-73	10/30/2021	GAK S	FIELDS POINT WWTP	5 5	1606	759097 PROV SOILS-FIELDS POINT	501803
RI-PR-00INC-0-NETC- RI-PR-00INC-0-NETC-	6.94 8.33	56140	Dry Ton	punod	24.71	6000948	9097-01-INC-73	10/30/2021	CAK	FIELDS POINT WWTP	01	7606		501798
RI-PR-DOINC-0-NETC-	7.57	61300	Dry Ton	punod	24.71	6000945	9097-01-INC-73	10/30/2021	CAK	FIELDS POINT WWTP	0	2606		501795
RI-PR-00INC-0-NETC-	7,19	63460		punod	22.66	6000944	9097-01-INC-73	10/29/2021	ŠŠ	FIELDS POINT WWITP	5 10	1606	759097 PROV SOILS-FIELDS POINT	501789
RI-PR-00INC-0-NETC- RI-PR-00INC-0-NETC-	7.96	70220	Dry Ton Dry Ton	punod	22.66	6000339 6000033	9097-01-INC-73	10/29/2021	CAK	FIELDS POINT WWTP	10 10	7606		501776
RI-PR-00INC-0-NETC-	7,41	65380		punoc	22.66	6000946	6097-01-INC-73	10/29/2021	CAK	FIELDS POINT WWTP	5 5	1606 1606	759097 PROV SOILS-FIELDS POINT	501796
RI-PR-DDINC-U-NETC- RI-PR-DDINC-0-NETC-	7.34	64740	Dry Ton Dry Ton	punod	22.66	6000942	9097-01-INC-73	10/29/2021	CAK	FIELDS POINT WWTP		2606		501782
RI-PR-DOINC-0-NETC-	7.81	62540		punod	24.97	600035	9097-01-INC-73	10/28/2021	CAK	FIELDS POINT WWTP		7606		501767
RI-PR-DOINC-0-NETC-	8.14 6.23	49900	Dry Ton Drv Ton	puno <sup>c</sup>	24.97	600038 600038	9097-01-INC-73	10/28/2021	CAK	FIELDS POINT WWTP	5 5	7606	759097 PROV SOILS-FIELDS POINT	501775
RI-PR-DOINC-O-NETC-	7.55	60480		punod	24.97	600034	9097-01-INC-73	10/28/2021	CAK	FIELDS POINT WWTP	6	2606		201766
RI-PR-00INC-0-NETC-	6.15	49260		pound	24.97	600037	9097-01-INC-73	10/28/201	CAK CAK	FIELUS POINT WWIP	5 5	1606	759097 PROV SOILS-FIELUS POINT	49/312
RI-PR-DOINC-O-NETC-	9.31 7.06	66340 50320	Dry Ton Drv Ton	punod	28.06	6000929 6000921	9097-01-INC-73	10/27/2021	CAK	FIELDS POINT WWTP	5 5	7000		497310
RI-PR-00INC-0-NETC-	7,85	55940		punod	28.06	600032	9097-01-INC-73	10/27/2021	CAK	FIELDS POINT WWTP	01	2606		497313
RI-PR-00INC-0-NETC-	9.05	64500		punod	28.06	600033	9097-01-INC-73	10/27/2021	CAK	FIELDS POINT WWTP	10	2606		501764
RI-PR-00INC-0-NETC-	9.75	69480	Dry Ton	bound	28.06	6000330	9097-01-INC-73	10/2//2021	CAK	FIELDS POINT WWTP	5 5	7909	759097 PROV SOILS-FIELDS POINT	497307
RI-PR-00INC-0-NETC- BLPD-00INC-0-NETC-	4.71	53260		punod	17.68	6000928	9097-01-INC-73	10/26/2021	CAK	FIELDS POINT WWTP		2606		497309
RI-PR-00INC-0-NETC-	5.34	60360		Pound	17.68	6000324	9097-01-INC-73	10/26/2021	CAK	FIELDS POINT WWTP		1606		497305
RI-PR-00INC-0-NETC-	5.52 5.85	62440 66180	Dry Ton Dry Ton	Pound	17.68	6000921 6000927	9097-01-INC-73	10/26/2021	CAK	FIELDS POINT WWTP	10 10	7000	759097 PROV SOILS-FIELDS POINT	497304
BUDD DOMES O NETC		0110												



435 Williams Ct, Suite 100 Baltimore, MD 21220

# INVOICE

Customer	Date	Doc No.
70-NBC110	12/8/2021	26489

Narragansett Attn: A/P De One Service I Providence R	Road			Gri.	43109	5	
Terms	Due Date	PO	#	Project			
Net 30	1/7/2022	37312	21 (NOV 2021)	008364 759097 PRO	OV SOILS-FIE	LDS POINT	
Plant	Qua	intity	Description		UOM	Rate	Amount
FIELDS POINT	WWTP	768.9	FEILDS POINT - DISPOS	SAL - WOONSOCKET	Dry Ton	0.00	0.00
FIELDS POINT	WWTP	23.43	FIELDS POINT - OUTSII	DE DISPOSAL - RIRC	Dry Ton	0.00	0.00
FIELDS POINT	WWTP	792.33	TOTAL OCTOBER DRY	TONS	Dry Ton	504.92	400,063.26
		-					



Invoice Total	\$400,063.26	
Invoice Total	\$400,063.26	

T

ſ

Please note new remittance info below:



ا م	PF			P
A	DEC	28	2021	A
h				b
RY.				_

Finance Charges will be applied to Past Due Invoices, For more information please contact Tonya Hoffman at 410-537-6154 or email

Account Statement					
Current	1-30 Days	31-60 Days	61-90 Days	Over 90 Days	Acct Balance
480,719.18	0.0	0.00	0.00	0.00	\$480,719.18

NBC - FIELDS POINT PROJ: 759097				NON	VEMBER 2	NOVEMBER 2021 LOAD REPORT					CUST #: INV #:	70-NBC110 26489
Internal In Busiant	#SMG	Diant	Diant Name	Sludge	Date Loaded	Billing frem Code Ticket#	% Solid Actual	Ticket	(Billing)	Net Weight	Billing Quantity	Where Applied
504070 759097 PROV SOII S-FIFI DS POINT	1606	01	FIELDS POINT WWTF	CAK	11/1/2021	0		Pound	Dry Ton	58520	7.56	RI-PR-00INC-0-NETC-
	9097	01	FIELDS POINT WWTF	CAK	11/1/2021			Pound	_	58660	7.57	RI-PR-DOINC-O-NETC-
1000	1606	5	FIELDS POINT WWTF	CAK	11/1/2021	9097-01-INC-73 6000958	3 25.82 1 10.6	Pound	Dry Ton	67300 47860	8,69 4 69	RI-PR-UUINC-U-NETC- RI-PR-DDINC-D-NETC-
504076 759097 PROV SOILS-FIELDS POINT	19097	5 6	FIELUS POINT WW IF	CAK	1202/2/11			Pound		60480	5.93	RI-PR-00INC-0-NETC-
504074 739097 PROV SOILS-FIELDS FOINT 504077 759097 PROV SOILS-FIELDS POINT	1606	5 6	FIELDS POINT WWTF	CAK	11/2/2021	-		Pound		64020	6.27	RI-PR-00INC-0-NETC-
1	9097	6	FIELDS POINT WWTF	CAK	11/2/2021	9097-01-INC-73 6000964		Pound	_	62380	6.11	RI-PR-00INC-0-NETC-
	1606	10	FIELDS POINT WWTF	CAK	11/2/2021	-		Pound		59580	5.84	RI-PR-00INC-0-NETC-
	9097	01	FIELDS POINT WWTF	CAK	11/3/2021	-		Pound		62980	7.48	RI-PR-00INC-0-NETC-
	1606	6	FIELDS POINT WWTF	CAK	11/3/2021	9097-01-INC-/3 6000963	23.74	Pound		60000	50 2	RI-PR-DOINC-D-NETC-
504083 759097 PROV SOILS-FIELDS POINT EDADES 750007 PROV SOILS-FIELDS POINT	9097	5 6	FIELDS POINT WW IF	CAK	11/3/2021			Pound		59720	7.09	RI-PR-00INC-0-NETC-
	9097	010	FIELDS POINT WWTF	CAK	11/3/2021			Pound		67340	7.99	RI-PR-00INC-0-NETC-
	1606	01	FIELDS POINT WWTF	CAK	11/3/2021		2.2	Pound		62500	7,42	RI-PR-00INC-0-NETC-
	2606	01	FIELDS POINT WWTF	CAK	11/4/2021	9097-01-INC-73 6000972	2 17.82	Pound	Dry Ion	02200	2.9.4 2.08	RI-PR-DUINC-0-NETC-
	9097	5 6	FIELDS POINT WWIT	CAR	1202/4/11	9097-01-INC-73 6000974		Pound		64000	5.70	RI-PR-00INC-0-NETC-
5/04868 / 59/9/ PROV SOILS-FIELDS FUINT 5/04864 759/97 PROV SOILS-FIELDS POINT	1606	5 6	FIELDS POINT WW IF	CAK	11/4/2021			Pound		57080	5.09	RI-PR-00INC-0-NETC-
	9097	6	FIELDS POINT WWTF	CAK	11/4/2021	9097-01-INC-73 6000970		Pound		61800	5.51	RI-PR-00INC-0-NETC-
	9097	01	FIELDS POINT WWTF	CAK	11/5/2021	-		Pound		66340	8.41	RI-PR-00INC-0-NETC-
	1606	6	FIELDS POINT WWTF	CAK	11/5/2021		5 25.34	Pound	Dry Ton	56140 60700	7.60	RI-PR-00INC-0-NETC.
	9097	6	FIELDS POINT WW IF	CAK	1202/0/11	9097-01-INC-73 6000970		Pound		43080	5.57	RI-PR-00INC-0-NETC-
504873 759097 PROV SOILS-FIELUS PUINT 507695 759097 PROV SOILS-FIELUS POINT	1606	5 6	FIELDS POINT WW IF	CAK	11/6/2021			Pound		52420	6.78	RI-PR-00INC-0-NETC-
	2606	6	FIELDS POINT WWTF	CAK	11/6/2021			Pound		49880	6.45	RI-PR-00INC-0-NETC-
	2007	01	FIELDS POINT WWTF	CAK	11/6/2021	-	0398 0783	Pound	-	58454	7.56	RI-PR-00INC-0-NETC-
	2007	01	FIELDS POINT WWTF	CAK	11/7/2021	-		Pound		63960	8.24	RI-PR-00INC-0-NETC
	7000	6	FIELDS POINT WWTF	CAK	11/7/2021	909/-01-INC-/3 6000986	77.36 2	Pound	Div Ton	02020	8.16 8.16	RI-PR-00INC-0-NETC-
507697 759097 PROV SOILS-FIELDS POINT	1606	50	FIFLUS POINT WW IF	CAK	11/7/2021			Pound		53140	6.85	RI-PR-00INC-0-NETC-
	2606	6	FIELDS POINT WWTF	CAK	11/8/2021	-		Pound		53140	6.06	RI-PR-00INC-0-NETC-
	9097	01	FIELDS POINT WWTF	CAK	11/8/2021			Pound		53320	6.08	RI-PR-00INC-0-NETC-
	1606	5 6	FIELDS POINT WWTF	CAK	11/8/2021	9097-01-INC-73 6000990	0 22.82 3 25.43	Pound	Dov Ton	66300 45120	10.1	RI-PR-00INC-0-NETC-
50/698 /5909/ PROV SOILS-FIELUS POINT COTES 70001	1606	5 6	FIELDS POINT WWTF	CAK	11/9/2021			Pound		44180	5.62	RI-PR-00INC-0-NETC-
	1000	50	FIELDS POINT WWTF	CAK	11/9/2021	100		Pound		58260	7,41	RI-PR-00INC-0-NETC-
759097 PROV SOILS-FIELDS		01	FIELDS POINT WWTF	CAK	11/9/2021	-		Pound		54160	6.89	RI-PR-00INC-0-NETC-
		6	FIELDS POINT WWIF	CAK	12/02/01/11	909/-01-INC-73 600099/	5 27 38	Pound	Dry Ton	54400	7.45	RI-PR-00INC-0-NETC-
50/702 759097 PROV SOILS-FIELDS POINT 607702 759097 PROV SOILS-FIELDS POINT	1606	5 6	FIELDS POINT WWTF	CAK	11/10/2021			Pound		53560	7.33	RI-PR-00INC-0-NETC-
	2606	0	FIELDS POINT WWTF	CAK	11/10/2021			Pound	_	61340	8.40	RI-PR-00INC-0-NETC-
	7000	10	FIELDS POINT WWTF	CAK	11/11/2021	9097-01-INC-73 6010602	2 26.81	Pound	Dry Ton	66780 51880	8.95 6 96	RI-PR-00INC-0-NETC- RI-PR-00INC-0-NETC-
507706 759097 PROV SOILS-FIELDS POINT 507705 759097 PROV SOILS-FIELDS POINT	7606	10	FIELDS POINT WW IF	CAK	11/11/2021	9097-01-INC-73 6001000		Pound		60260	8.08	RI-PR-00INC-0-NETC-

	RI-PR-00INC-0-NETC- RI-PR-00INC-0-NETC- RI-PR-00INC-0-NETC- RI-PR-00INC-0-NETC- RI-PR-00INC-0-NETC-
	7.73 7.91 7.85 6.11 7.96
	65780 62720 62260 48460 67860
	<ul> <li>Dry Ton</li> <li>Dry Ton</li> <li>Dry Ton</li> <li>Dry Ton</li> <li>Dry Ton</li> </ul>
Pound Pound	Pound Pound Pound Pound
26.81 27.26 27.26 27.26 27.26 27.26 29.31 29.31 29.31 29.31 29.31 29.31 29.31 29.31 29.31 26.19 26.19 26.19 26.33 27.33 26.33 26.33 26.33 26.33 26.33 26.33 26.33 26.33 26.33 26.33 26.33 26.33 26.33 27.33 26.33 26.33 27.33 27.33 27.33 27.33 27.33 26.33 27.33 27.33 26.33 27.33 27.33 26.33 27.33 26.33 27.333 27.332 27.432 27.432 27.432 27.432 27.432 27.432 27.432 27.432 27.432 27.432 27.432 27.432 27.432 27.432 27.432 27.432 27.432 27.532 27.532 27.532 27.532 27.532 27.5322 27.5322 27.5322 27.5322 27.53222 27.53222 27.532222 27.5322222222222222222222222222222222222	23.49 25.23 25.23 25.23 25.23 25.23 25.23 25.23
9097-01-INC-73 9097-01-INC-73	21 9097-01-INC-73 6010645 21 9097-01-INC-73 6010648 21 9097-01-INC-73 6010647 21 9097-01-INC-73 6010649 21 9097-01-INC-73 6010652 21 9097-01-INC-73 6010652
	11/24/2021 11/26/2021 11/26/2021 11/26/2021 11/27/2021
	F CAK F CAK F CAK F CAK
FIELDS FIELDS	01 FIELDS POINT WWTF 01 FIELDS POINT WWTF 01 FIELDS POINT WWTF 01 FIELDS POINT WWTF 01 FIELDS POINT WWTF
	7606 7606 7606 7606
<ul> <li>759097 PROV SOILS-FIELDS</li> &lt;</ul>	<ul> <li>519420 759097 PROV SOILS-FIELDS POINT</li> <li>519425 759097 PROV SOILS-FIELDS POINT</li> <li>519427 759097 PROV SOILS-FIELDS POINT</li> <li>519432 759097 PROV SOILS-FIELDS POINT</li> </ul>

51944 759097 PROV SOII S-FIFI DS POINT 9097	01	FIELDS POINT WWTF	CAK	11/27/2021	9097-01-INC-73 6010653	6010653	23.46	Pound	Dry Ton	58940	6.91	RI-PR-00INC-0-NETC-
			CAK	11/27/2021	9097-01-INC-73	6010651	23.46	Pound	Dry Ton	56120	6.58	RI-PR-00INC-0-NETC-
	01	FIELDS POINT WWTF	CAK	11/27/2021	9097-01-INC-73	6010650	23.46	Pound	Dry Ton	61620	7.23	RI-PR-00INC-0-NETC-
	01	FIELDS POINT WWTF	CAK	11/28/2021	9097-01-INC-73	6010655	27.71	Pound	Dry Ton	47300	6.55	RI-PR-00INC-0-NETC-
	7 01	FIELDS POINT WWTF	CAK	11/28/2021	9097-01-INC-73	6010654	27.71	Pound	Dry Ton	53960	7.48	RI-PR-00INC-0-NETC-
	7 01	FIELDS POINT WWTF	CAK	11/29/2021	9097-01-INC-73	6010657	25.91	Pound	Dry Ton	49040	6.35	RI-PR-00INC-0-NETC-
521529 759097 PROV SOILS-FIELDS POINT 9097	7 01	FIELDS POINT WWTF	CAK	11/29/2021	9097-01-INC-73	6010656	25.91	Pound	Dry Ton	46240	5,99	RI-PR-00INC-0-NETC-
521532 759097 PROV SOILS-FIELDS POINT 9097	01	FIELDS POINT WWTF	CAK	11/29/2021	9097-01-INC-73 6010658	6010658	25.91	Pound	Dry Ton	59440	7.70	RI-PR-00INC-0-NETC-
521534 759097 PROV SOILS-FIELDS POINT 9097	01	FIELDS POINT WWTF	CAK	11/30/2021	9097-01-INC-73	6010660	27.28	Pound	Dry Ton	57760	7.88	RI-PR-00INC-0-NETC-
	01	FIELDS POINT WWTF	CAK	11/30/2021	9097-01-INC-73	6010662	27.28	Pound	Dry Ton	54080	7.38	RI-PR-DOINC-O-NETC-
	, 01	FIELDS POINT WWTF	CAK	11/30/2021	9097-01-INC-73	6010661	27.28	Pound	Dry Ton	59220	8.08	RI-PR-00INC-0-NETC-
521533 759097 PROV SOILS-FIELDS POINT 9097	01	FIELDS POINT WWTF	CAK	11/30/2021	9097-01-INC-73 6010659	6010659	27.28	Pound	Dry Ton	59900	8.17	RI-PR-00INC-0-NETC-
105 LOADS - WOONSOCKET - TOTALS:										6129274	768.90	
504063 759097 PROV SOILS-FIELDS POINT 9097	01	FIELDS POINT WWTF	CAK	11/1/2021	9097-01-DISP	6000954	25.82	Pound	Dry Ton	62620	8.08	RI-PR-0LFIL-0-RIRC-
504842 759097 PROV SOILS-FIELDS POINT 9097	.01	FIELDS POINT WWTF	CAK	11/5/2021	9097-01-DISP	6000976	25.34	Pound	Dry Ton	65560	8.31	RI-PR-OLFIL-0-RIRC-
504843 759097 PROV SOILS-FIELDS POINT 9097	01	FIELDS POINT WWTF	CAK	11/5/2021	9097-01-DISP	6000977	25,34	Pound	Dry Ton	55480	7.03	RI-PR-OLFIL-O-RIRC-
3 LOADS - OUTSIDE DISPOSAL - RIRRC - TOTALS:	TOTAL	S:								183660	23.43	1
108 LOADS TOTAL					% SOLIDS AVG:	S AVG:	25.12		TOT	TOTAL DT'S:	792.33	



435 Williams Ct, Suite 100 Baltimore, MD 21220

# INVOICE

Customer	Date	Doc No.
70-NBC110	12/8/2021	26488

Bill To Narragansett Attn: A/P De One Service Providence R	Road			Gr	N: 4311	01	
Terms	Due Date	PO #		Project			
Net 30	1/7/2022	373793	(NOV 2021)	008365 75000	00 PROV SOIL-BUCK	LIN POINT	
Plant BUCKLIN POI		and which the party states	Description VOONSOCKET CAKE I	DISPOSAL	UOM Dry Ton	Rate 504.92	Amount 80,655.92
	Joyce E-MAILED 12/8/21			47/3	Invoid 5348D	ce Total	\$80,655.92
Please note no Remit To Synagro Techr PO BOX 1367 Albany, NY 12	ew remittance info b nologies, Inc 201-1367	elow:		PA DE BY:	<b>AID</b> 2 8 2021		

Finance Charges will be applied to Past Due Invoices, For more information please contact Tonya Hoffman at 410-537-6154 or email at thoffman@synagro.com. Any notice of change in payment instructions must be verified by telephone by calling the Accounting Manager, Jessica Murray (Stahl) at +1-443-917-6971 (or any update thereto provided by Synagro in writing).

Account Statement					
Current	1-30 Days	31-60 Days	61-90 Days	Over 90 Days	Acct Balance
80,655.92	0.00	0.00	0.00	0.00	\$80,655.92

		-	10 C	- 53		% Solid		122	Statistics in	Build	Salar Salar Salar
ID Project RMS# P	Plant Plant Name	Type I	Date Loaded Bi	Billing Item Code T	Ticket# /	Actual	) WON	Billing)	Net Weight	Quantity	Where Applied
504067 750000 PROV SOIL-BUCKLIN POINT 9097	02 BUCKLIN POINT WWTF	CAK	11/1/2021 90	9097-02-INC-73 60	6003561	21.68 F	Pound D	Jry Ton	61360	6.65	RI-PR-00INC-0-NETC-
750000 PROV SOIL-BUCKLIN POINT 9097	02 BUCKLIN POINT WWTF		11/2/2021 90	9097-02-INC-73 60	6001576	21.88 1	Pound D	Dry Ton	68200	7.46	RI-PR-00INC-0-NETC-
750000 PROV SOIL-BUCKLIN POINT 9097			11/3/2021 90	9097-02-INC-73 60	6003437		Pound D	Dry Ton	62280	6.76	RI-PR-00INC-0-NETC-
750000 PROV SOIL-BUCKLIN POINT 9097				9097-02-INC-73 60	6001578	21.86 F	Pound D	Dry Ton	65640	7.17	RI-PR-00INC-0-NETC-
750000 PROV SOIL-BUCKLIN POINT 9097			11/5/2021 90		6009366	22.02 F	Pound D	Dry Ton	60260	6.64	RI-PR-00INC-0-NETC-
750000 PROV SOIL-BUCKLIN POINT 9097			11/6/2021 90	9097-02-INC-73 60	6003568	22.26 F	Pound D	Dry Ton	61620	6.86	RI-PR-00INC-0-NETC-
750000 PROV SOIL-BUCKLIN POINT 9097			11/9/2021 90	9097-02-INC-73 60	6001582	22.52	Pound L	Dry Ton	58980	6.64	RI-PR-00INC-0-NETC-
750000 PROV SOIL-BUCKLIN POINT 9097				9097-02-INC-73 60	6001584		Pound D	Dry Ton	59240	6.67	RI-PR-00INC-0-NETC-
750000 PROV SOIL-BUCKLIN POINT 9097			11/10/2021 90	9097-02-INC-73 6(	6009329	22.3	Pound [	Dry Ton	51360	5.73	RI-PR-00INC-0-NETC-
750000 PROV SOIL-BUCKLIN POINT 9097			11/11/2021 90	-	6001587		Pound [	Dry Ton	55800	6.30	RI-PR-00INC-0-NETC-
750000 PROV SOIL-BUCKLIN POINT 9097			11/13/2021 90	9097-02-INC-73 6(	6001589		Pound [	Dry Ton	63560	7.23	RI-PR-00INC-0-NETC-
750000 PROV SOIL-BUCKLIN POINT 9097		0.000	11/15/2021 90	9097-02-INC-73 60	6002633	_	Pound [	Dry Ton	59800	7.03	RI-PR-00INC-0-NETC-
750000 PROV SOIL-BUCKLIN POINT 9097			11/16/2021 90	9097-02-INC-73 60	6002636	22.05	Dound L	Dry Ton	60140	6,63	RI-PR-00INC-0-NETC-
750000 PROV SOIL-BUCKLIN POINT 9097			11/17/2021 90	9097-02-INC-73 6(	6002638	22.01	Pound [	Dry Ton	62440	6.87	RI-PR-00INC-0-NETC-
750000 PROV SOIL-BUCKLIN POINT 9097			11/18/2021 90	9097-02-INC-73 6(	6002641	22.3	Pound [	Dry Ton	59840	6.67	RI-PR-00INC-0-NETC-
750000 PROV SOIL-BUCKLIN POINT 9097	-		11/19/2021 90	9097-02-INC-73 6(	6002643	22,66	Pound [	Dry Ton	51560	5.84	RI-PR-00INC-0-NETC-
750000 PROV SOIL-BUCKLIN POINT 9097	02 BUCKLIN POINT WWTF		11/20/2021 90	9097-02-INC-73 6(	6002646	22.83	Pound [	Dry Ton	62040	7.08	RI-PR-00INC-0-NETC-
750000 PROV SOIL-BUCKLIN POINT 9097			11/22/2021 90	9097-02-INC-73 6(	6009948	22.01	Pound E	Dry Ton	66060	7.27	RI-PR-00INC-0-NETC-
750000 PROV SOIL-BUCKLIN POINT 9097				-	0366008	22.25	Pound [	Dry Ton	60020	6.68	RI-PR-00INC-0-NETC-
750000 PROV SOIL-BUCKLIN POINT 9097	-		11/24/2021 90	_	6009953	22.64	] punoc	Dry Ton	57800	6.54	RI-PR-00INC-0-NETC-
750000 PROV SOIL-BUCKLIN POINT 9097			11/26/2021 90	9097-02-INC-73 6(	6009955	22.38	Pound [	Dry Ton	57300	6.41	RI-PR-00INC-0-NETC-
750000 PROV SOIL-BUCKLIN POINT 9097	-	-	11/27/2021 90	9097-02-INC-73 6(	6009958		Pound [	Dry Ton	52120	5.83	RI-PR-00INC-0-NETC-
750000 PROV SOIL -RUCKLIN POINT 9097			11/29/2021 90	9097-02-INC-73 6(	6002790		Pound [	Dry Ton	55840	6.27	RI-PR-00INC-0-NETC-
750000 PROV SOIL-BLICKLIN POINT 9097		Ŭ		_	6002793	23.8	] puno	Dry Ton	54740	6.51	RI-PR-00INC-0-NETC-
24 LOADS - WOONSOCKET - TOTALS:								1	1428000	159.74	
24 LOADS TOTAL				% SOLIDS AVG:		22.39					



435 Williams Ct, Suite 100 Baltimore, MD 21220

### INVOICE

Customer	Date	Doc No.
70-NBC110	1/11/2022	27127

Bill To Narragansett Attn: A/P D One Service Providence F	Road		Bo#	373	793 38	
Terms	Due Date	PO #	Project			
Net 30	2/10/2022	373793 (DEC 2021)	008365 750000 PRC	V SOIL-BUCK	LIN POINT	
Plant BUCKLIN POI		antity Description 163.15 WOONSOCKET CAKE I	DISPOSAL	UOM Dry Ton	Rate 504.92	Amount 82,377.70
-11/ 12.	)040 3 E-MAIL	e ED 2 A By:	PAID EB 01 2022	Invoic	e Total	\$82,377.70
Please note no Remit To Synagro Techr PO BOX 1367 Albany, NY 12	ew remittance info b nologies, Inc 201-1367	pelow:		47/5	3480	

Finance Charges will be applied to Past Due Invoices, For more information please contact Tonya Hoffman at 410-537-6154 or email at thoffman@synagro.com. Any notice of change in payment instructions must be verified by telephone by calling the Accounting Manager, Jessica Murray (Stahl) at +1-443-917-6971 (or any update thereto provided by Synagro in writing).

Account Stateme	nt					
Current	1-30 E	Days	31-60 Days	61-90 Days	Over 90 Days	Acct Balance
82,377.7	0	0.00	0.00	0.00	0.00	\$82,377.70

#### NBC - BUCKLIN POINT PROJ: 750000

# DECEMBER 2021 LOAD REPORT

25 LOADS TOTAL

% SOLIDS AVG: 22.66



435 Williams Ct, Suite 100 Baltimore, MD 21220

# INVOICE

Customer	Date	Doc No.
70-NBC110	1/11/2022	27128

Attn: A/P I One Service Providence	e Řoad RI 02905		Gras	631241	
Terms	Due Date		Project		
Net 30	2/10/2022	373121 (DEC 2021)	008364 759097 PR	OV SOILS-FIELDS POIN	Т
FIELDS POINT	r wwtp	antity Description 600.76 FEILDS POINT - DISP 27.07 FEILDS POINT - SCU	POSAL - WOONSOCKET IM - WOONSOCKET		Amount 504.92 303,335.74 504.92 13,668.18
	E-M	indsey V		Invoice Total	\$317,003.92
lease note ne	ew remittance info be	He 5348	105		
Remit To Synagro Techn O BOX 1367 Ibany, NY 122	ologies, Inc 201-1367		PA FEB 01 BY:	2022 <b>A</b>	

Finance Charges will be applied to Past Due Invoices, For more information please contact Tonya Hoffman at 410-537-6154 or email at thoffman@synagro.com. Any notice of change in payment instructions must be verified by telephone by calling the Accounting Manager, Jessica Murray (Stahl) at +1-443-917-6971 (or any update thereto provided by Synagro in writing).

Account Statement					
Current	1-30 Days	31-60 Days	61-90 Days	Over 90 Days	Appl D-1
399,381.62	0.00	0.00			
			0.00	0.00	\$399,381.62

#### **NBC - FIELDS POINT** PROJ: 759097

### DECEMBER 2021 LOAD REPORT


interna	1											
D		Project	RMS#	Plant	Plant Name	Studge		and the second second second		% Solid	Ticket	UOM
523622	2 759097	PROV SOILS-FIELDS POIN	T 9097	01	FIELDS POINT WWTF	Type	Date Loaded	and the second se	Ticket#	Actual	UOM	(Billing
523621	759097	PROV SOILS-FIELDS POIN	T 9097	01	FIELDS POINT WWTP		12/1/2021	9097-01-INC-73	6010664	27.48	Pound	
523623	759097	PROV SOILS-FIELDS POIN	T 9097	01		CAK	12/1/2021	9097-01-INC-73	6010663	27.48	Pound	
524499	759097	PROV SOILS-FIELDS POIN	T 9097	01	FIELDS POINT WWTF	CAK	12/1/2021	9097-01-INC-73	6010665	27.48	Pound	
524500	759097	PROV SOILS-FIELDS POIN	T 9097		FIELDS POINT WWTF	CAK	12/2/2021	9097-01-INC-73	6010666	25.87	Pound	
524503	759097	PROV SOILS-FIELDS POIN	T 9097	01	FIELDS POINT WWTF	CAK	12/2/2021	9097-01-INC-73	6010667	25.87	Pound	Dry Ton
524502	759097	PROV SOILS-FIELDS POIN	1 9097	01	FIELDS POINT WWTF	CAK	12/3/2021	9097-01-INC-73	6010670	27.44	Pound	Dry Ton
524501	750007	PROV SOILS-FIELDS POIN	F 9097	01	FIELDS POINT WWTF	CAK	12/3/2021	9097-01-INC-73	6010669	27.44	Pound	Dry Ton
524505		PROV SOILS-FIELDS POIN	F 9097	01	FIELDS POINT WWTF	CAK	12/3/2021	9097-01-INC-73	6010668	27.44	Pound	Dry Ton
		PROV SOILS-FIELDS POINT	9097	01	FIELDS POINT WWTF	CAK	12/4/2021	9097-01-INC-73	6010672	27.08	Pound	
524506	750007	PROV SOILS-FIELDS POIN	F 9097	01	FIELDS POINT WWTF	CAK	12/4/2021	9097-01-INC-73	6010671	27.08		Dry Ton
	750007	PROV SOILS-FIELDS POINT	9097	01	FIELDS POINT WWTF	CAK	12/4/2021	9097-01-INC-73	6010673	27.08	Pound	Dry Ton
524508	750007	PROV SOILS-FIELDS POINT	9097	01	FIELDS POINT WWTF	CAK	12/5/2021	9097-01-INC-73	6010674	the second se	Pound	Dry Ton
	750007	PROV SOILS-FIELDS POINT		01	FIELDS POINT WWTF	CAK	12/5/2021	9097-01-INC-73	6010675	26.73	Pound	Dry Ton
525710	7590971	PROV SOILS-FIELDS POINT	9097		FIELDS POINT WWTF	CAK	12/6/2021	9097-01-INC-73	Value of the second sec	26.73	Pound	Dry Ton
525709	7590971	PROV SOILS-FIELDS POINT	9097	01	FIELDS POINT WWTF	CAK	12/6/2021	9097-01-INC-73	6010677	30.1	Pound	Dry Ton
525711	7590971	PROV SOILS-FIELDS POINT	9097	01	FIELDS POINT WWTF	CAK	12/6/2021	9097-01-INC-73	6010676 6010678	30.1	Pound	Dry Ton
526438	7590971	PROV SOILS-FIELDS POINT	9097	01	FIELDS POINT WWTF	CAK	12/7/2021	9097-01-INC-73		30.1	Pound	Dry Ton
525713	7590971	PROV SOILS-FIELDS POINT	9097	01	FIELDS POINT WWTP	CAK	12/7/2021	9097-01-INC-73	6010683	28.65	Pound	Dry Ton
525712	7590971	PROV SOILS-FIELDS POINT	9097		FIELDS POINT WWTF	CAK	12/7/2021	9097-01-INC-73	6010680	28.65	Pound	Dry Ton
020/15	759097 1	ROV SOILS-FIELDS POINT	9097	01	FIELDS POINT WWTF	CAK	12/7/2021	9097-01-INC-73	6010679	28.65	Pound	Dry Ton
525714	7590971	ROV SOILS-FIELDS POINT	9097	01	FIELDS POINT WWTF	CAK	12/7/2021	9097-01-INC-73	6010682	28.65	Pound	Dry Ton
526440	759097 F	ROV SOILS-FIELDS POINT	9097		FIELDS POINT WWTF	CAK	12/8/2021	9097-01-INC-73	6010681	28.65	Pound	Dry Ton
526441	759097 F	ROV SOILS-FIELDS POINT	9097	01	FIELDS POINT WWTF	CAK	12/8/2021	9097-01-INC-73	6010685	28.42	Pound	Dry Ton
526439	7590971	ROV SOILS-FIELDS POINT	9097	01	FIELDS POINT WWTF	CAK	12/8/2021	9097-01-INC-73	6010686	28.42	Pound	Dry Ton
527680	759097 F	ROV SOILS-FIELDS POINT	9097	01	FIELDS POINT WWTF	CAK	12/9/2021	9097-01-INC-73	6010684	28.42	Pound	Dry Ton
527001	759097 -	ROV SOILS-FIELDS POINT		01	FIELDS POINT WWTF	CAK	12/9/2021	9097-01-INC-73	8010887 6010688	26.17		Dry Ton
02/002	759097 F	ROV SOILS-FIELDS POINT	9097	01 1	FIELDS POINT WWTF	CAK	12/10/2021	9097-01-INC-73	6010689	26.17	the second se	Dry Ton
02/083	759097 P	ROV SOILS-FIELDS POINT	9097	01 1	FIELDS POINT WWTF	CAK	12/10/2021	9097-01-INC-73		26.59		Dry Ton
542427	/59097 P	ROV SOILS-FIELDS POINT	9097	01 I	and the second state and the second state of t	CAK	12/10/2021	9097-01-INC-73	6010690	26.59		Dry Ton
542429 527684	759097 P	ROV SOILS-FIELDS POINT	9097	01 F	IELDS POINT WWTF	CAK	12/11/2021	9097-01-INC-73	6010691	26.59		Dry Ton
527695	709097 P	ROV SOILS-FIELDS POINT	9097	01 F	CARDEN AND AND AND AND AND AND AND AND AND AN	CAK	12/12/2021	9097-01-INC-73	6010692	26.03	and the second se	Dry Ton
530487	759097 P	ROV SOILS-FIELDS POINT	9097	01 F	FIELDS POINT WWTF	CAK	12/12/2021	9097-01-INC-73	6010694NOLOAD	29.78		Dry Ton
520407	750007 P	ROV SOILS-FIELDS POINT	9097	01 F	IELDS POINT WWTF	CAK	12/13/2021	9097-01-INC-73	6010695	29.78	All of the local division of the local divis	Dry Ton
530488	750007 0	ROV SOILS-FIELDS POINT	9097		IELDS POINT WWTF	CAK	12/13/2021	9097-01-INC-73	6003275NOLOAD	27.04	-	Dry Ton
530489	750007 0	ROV SOILS-FIELDS POINT	9097	01 F	IELDS POINT WWTF	CAK	12/13/2021	9097-01-INC-73	6010696			Dry Ton
530401	750007 0	ROV SOILS-FIELDS POINT ROV SOILS-FIELDS POINT	9097	01 F	IELDS POINT WWTF	CAK	12/14/2021	9097-01-INC-73	6010697			Dry Ton
530490	750007 D	ROV SOILS-FIELDS POINT	9097	01 F	IELDS POINT WWTF	CAK	12/14/2021	9097-01-INC-73	6010699	· · · · · · · · · · · · · · · · · · ·	-	Dry Ton
530492	750007 P	ROV SOILS-FIELDS POINT	9097	01 F	IELDS POINT WWTF	-	12/14/2021	9097-01-INC-73		1 A. S.		Dry Ton
530492	759097 P	ROV SOILS-FIELDS POINT	9097	01 F	IELDS POINT WWTF	The second s	12/15/2021	9097-01-INC-73	6010698			Dry Ton
500490	759097 P	ROV SOILS-FIELDS POINT	9097	01 F			12/15/2021	9097-01-INC-73	6010700			Dry Ton
530493	759097 P	ROV SOILS-FIELDS POINT	9097	01 F	IPI DO DOULINE CONTRACTOR		12/15/2021	9097-01-INC-73	6010703			Dry Ton
530494	159097 P	ROV SOILS-FIELDS POINT	9097				12/15/2021		6010701		Pound I	Dry Ton
532395	/59097 PI	ROV SOILS-FIELDS POINT	9097	01 F	A REAL PROPERTY AND A REAL	The second s	12/16/2021	9097-01-INC-73	6010702			Dry Ton
532394	159097 PI	ROV SOILS-FIELDS POINT	9097	01 F			12/16/2021	9097-01-INC-73	6010706		Pound I	Dry Ton
532393	759097 PI	ROV SOILS-FIELDS POINT	9097	01 F			12/16/2021	9097-01-INC-73	6010705		Pound I	Dry Ton
532397	/59097 PI	ROV SOILS-FIELDS POINT	9097	01 F			12/16/2021	9097-01-INC-73	6010704		Pound [	Dry Ton
532400	759097 PI	ROV SOILS-FIELDS POINT	9097	01 F			12/17/2021	9097-01-INC-73	6010707		Pound [	Dry Ton
	(59097 PF	ROV SOILS-FIELDS POINT	9097	01 F				9097-01-INC-73	6010710	26.21	Pound [	Dry Ton
532399		The select increase of out	2021	<b>UI F</b>	IELUS PUINT WWITE /	CAK ·	12/17/2021	9097-01-INC-73	6010709		ound b	

50000											
53239		9097	01	FIELDS POINT WWT	CAK	12/17/202	0007 04 100 70				
53240	1 759097 PROV SOILS-FIELDS POINT	9097	01		CAK			6010708	26.21		
53240		9097	01	FIELDS POINT WWTF	CAK			6010711	26.21		
54079	7 759097 PROV SOILS-FIELDS POINT	9097	01		CAK	12/19/202		6010712	24.96		
540798	THE THE TOTAL OF TELDS FOR	9097	01		CAK	12/19/202		6010713	26.47		Dry To
534380	I TO	9097	01		CAK	12/20/202		6010714	26.47		
534378	759097 PROV SOILS-FIELDS POINT	9097	01		CAK			6010717	26.03		
534379		9097	01			12/20/202		6010715	26.03	Pound	Dry To
	759097 PROV SOILS-FIELDS POINT	9097	01	FIELDS POINT WWTF	CAK	12/21/202		6010716	26.03	Pound	
534381	LEDG FOILD	9097	01	FIELDS POINT WWTF	CAK	12/21/202		6010719	26.17	Pound	Dry To
540802	COLOT ILLOG TONI	9097	01	FIELDS POINT WWTF	CAK			8010718	26.17	Pound	
540805		9097	01	FIELDS POINT WWTF	CAK	12/21/202		6010720	26.17	Pound	Dry To
540808	759097 PROV SOILS-FIELDS POINT	9097	01	FIELDS POINT WWTF		12/22/202		6010722	24.2	Pound	Dry To
540804		9097	01	FIELDS POINT WWTF	CAK	12/22/202		6010723	24.2	Pound	
540810	759097 PROV SOILS-FIELDS POINT	9097	01	FIELDS POINT WWTF		12/22/202		6010721	24.2	Pound	
540811	759097 PROV SOILS-FIELDS POINT	9097	01	FIELDS POINT WWTP	CAK	12/23/202		6010725	27.61	Pound	
540809	759097 PROV SOILS-FIELDS POINT	9097	01	FIELDS POINT WWTF	CAK	12/23/202		6010726	27.61	Pound	Dry Tor
540812	759097 PROV SOILS-FIELDS POINT	9097	01	FIELDS POINT WWTP	CAK	12/23/2021		6010724	27.61	Pound	Dry To
540817	759097 PROV SOILS-FIELDS POINT	9097	01	FIELDS POINT WWTF	CAK	12/23/2021		6010727	27.61	Pound	
540818	759097 PROV SOILS-FIELDS POINT	9097	01	FIELDS POINT WWTP	CAK	12/24/2021	0001 01 110-10	6010728	26.66	Pound	Dry Tor
540819	759097 PROV SOILS-FIELDS POINT	9097	01	FIELDS POINT WWTF	CAK	12/24/2021		6010729	26.66	Pound	Dry Tor
540820	759097 PROV SOILS-FIELDS POINT	9097	01	FIELDS POINT WWTF		12/26/2021		6010730	26.86	Pound	Dry Tor
540823	759097 PROV SOILS-FIELDS POINT	9097	01	FIELDS POINT WWTF	GAN	12/26/2021		6010731	26.86	Pound	Dry Tor
540828		9097	01	FIELDS POINT WWTF	CAK	12/27/2021		6010732	26.85	Pound	Dry Tor
540827	759097 PROV SOILS-FIELDS POINT	9097	01	FIELDS POINT WWTF	CAK	12/27/2021		6010734	26.85	Pound	Dry Ton
540829	759097 PROV SOILS-FIELDS POINT	9097	01	FIELDS POINT WWTF	CAK	12/27/2021		6010733	26.85	Pound	Dry Ton
540831	759097 PROV SOILS-FIELDS POINT	9097	01	FIELDS POINT WWTF	CAK	12/28/2021		6010735	26.13	Pound	Dry Ton
540832	759097 PROV SOILS-FIELDS POINT	9097	01	FIELDS POINT WWTF	CAK	12/28/2021		6010737	26.13	Pound	Dry Ton
540830	759097 PROV SOILS-FIELDS POINT	9097	01	FIELDS POINT WWTF	CAK	12/28/2021	0001 01-1100-10	6010738	26.13	Pound	Dry Ton
40837	759097 PROV SOILS-FIELDS POINT	9097	01	FIELDS POINT WWTF	CAK	12/28/2021		6010736	26.13	Pound	Dry Ton
540833	759097 PROV SOILS-FIELDS POINT	9097	01	FIELDS POINT WWTF	CAK	12/29/2021	9097-01-INC-73	6010741	26.73	Pound	Dry Ton
540836	759097 PROV SOILS-FIELDS POINT	9097	01	FIELDS POINT WWTF	CAK	12/29/2021	9097-01-INC-73	6010739	26.73	Pound	Dry Ton
540838	759097 PROV SOILS-FIELDS POINT	9097	01	FIELDS POINT WWTF	CAK	12/29/2021	9097-01-INC-73	6010740	26.73	Pound	Dry Ton
40843	759097 PROV SOILS-FIELDS POINT	9097	01	FIELDS POINT WWTF	CAK	12/29/2021	9097-01-INC-73	6010742	26.73	Pound	Dry Ton
40841	759097 PROV SOILS-FIELDS POINT	9097	01	FIELDS POINT WWTF		12/30/2021	9097-01-INC-73	6010745	25	Pound	Dry Ton
40842	759097 PROV SOILS-FIELDS POINT	9097	01	FIELDS POINT WWTF	CAK	12/30/2021	9097-01-INC-73	6010743	25	Pound	Dry Ton
40846	759097 PROV SOILS-FIELDS POINT	9097	01	FIELDS POINT WWTF	CAK	12/30/2021	9097-01-INC-73	6010744	25	Pound	Dry Ton
640844	759097 PROV SOILS-FIELDS POINT	9097	01	FIELDS POINT WWTF	CAK	12/31/2021	9097-01-INC-73	6010747	27.25	Pound	Dry Ton
	86 CAKE LOADS - WOONSOCKET - T	OTALS:		· · · · · · · · · · · · · · · · · · ·	UAR	12/31/2021	9097-01-INC-73	6010746	27.25	Pound	Dry Ton
	86 CAKE LOADS		_				0/	001100			
04880	770007 77001 0000 -						70	SOLIDS AVG:	26.86		
24550	759097 PROV SOILS-FIELDS POINT	9097	01	FIELDS POINT WWTF	LIQ	12/3/2021	0007.01.000.000	10.			
40922	759097 PROV SOILS-FIELDS POINT	9097	01	FIELDS POINT WWTF	LIQ	12/22/2021	9097-01-INC-SCUM 9097-01-INC-SCUM	104	75.09		Dry Ton
1	2 SCUM LOADS - WOONSOCKET - TO	DTALS:			a rog		SOBA-01-IMC-SCOM	105	69.16	Gallon	Dry Ton
	2 SCUM LOADS										
							Vn.	SOLIDS AVC:	79 49		

% SOLIDS AVG: 72.13



435 Williams Ct, Suite 100 Baltimore, MD 21220



# INVOICE

Customer	Date	Doc No.
70-NBC110	2/4/2022	27596

Bill To Narragansett B Attn: A/P Dep One Service R Providence RI	oad	. 631371				
Terms	Due Date	PO#	Project	ulion (153 per		
Net 30	3/6/2022	373793 (JAN 2022)	008365 750000 PR	ROV SOIL-BUCK	LIN POINT	
Plant BUCKLIN POINT	Qua r wwtp	ntity Description 139.01 WOONSOCKET CAK	E DISPOSAL	UOM Dry Ton	Rate 533.65	Amount 74,182.69

Invoice Tota		
	Invoice Total \$7	4,182.69
110162441)	117/K21/KD	

Please note new remittance info below:

Remit To Synagro Technologies, Inc PO BOX 1367 Albany, NY 12201-1367

Finance Charges will be applied to Past Due Invoices, For more information please contact Tonya Hoffman at 410-537-6154 or email at thoffman@synagro.com.

Account Statement						
Current	1-30 Days		31-60 Days	61-90 Days	Over 90 Days	Acct Balance
74,182.69		0.00	0.00	0.00	0.00	\$74,182.69

NBC - BUCKIN POINT PROJ: 750000				JAN	JUARY 20	JANUARY 2022 LOAD REPORT	RT					CUST #: INV #:	70-NBC110 27596
Internal		Control of		Sludge	Uate			-		MOU		Builted	
In Drugert	RMS#	Plant	Plant Name	Type	Loaded	Billing Item Code Tic	Ticket# A	Actual	) WON	Billing)	Net Weight	Quantity	where Applied
1000 00002E	2000	6	RIJCKI	CAK	1/2/2022	9097-02-INC-73 601	6014060 2	23.35 F	Pound D	Dry Ton	52460	6.13	RI-PR-00INC-0-NETC-
	1000	3 5	BLICKIN DOINT WWTE	CAK	1/3/2022		6013201 2	- Color	Dound D	Dry Ton	54200	6.50	RI-PR-00INC-0-NETC-
	1606	200	BUCKLIN CINT WWTE	CAK	CCUC/011					Dry Ton	56000	6.57	RI-PR-00INC-0-NETC-
	1808	20	BUCKLIN FOINT WWITE		1/5/2022					Dry Ton	53640	6.31	RI-PR-00INC-0-NETC-
	1606	2 2	BUCKLIN POINT WWIT	CAK	16/2022					Dry Ton	53140	6,10	RI-PR-00INC-0-NETC-
	1808	20	DUCKLIN FOINT WWITE	NAC	18/2022				- 393	Dry Ton	52740	6.11	RI-PR-00INC-0-NETC-
		200	BLICKLIN FOINT WWTF	CAK	1/9/2022				257	Dry Ton	53480	6.22	RI-PR-00INC-0-NETC-
		20	BLICKIN DOINT WWTE	CAK	1/10/2022				Pound E	Dry Ton	49760	5.75	RI-PR-00INC-0-NETC-
		20	BUCKLIN DOINT WWTE	CAK	1/12/2022					Dry Ton	55060	6.33	RI-PR-00INC-0-NETC-
		2 2	BUCKLIN FOINT WWTF	CAK	1/13/2022					Dry Ton	62760	7.02	RI-PR-00INC-0-NETC-
	80. JA	2 2	BUCKLIN FOINT WWTF	CAK	1/14/2022					Dry Ton	53820	6.14	RI-PR-00INC-0-NETC-
		202	BUCKLIN FOINT WWTF	CAK	1/15/2022					Dry Ton	26680	3.01	RI-PR-00INC-0-NETC-
		20	BLICKLIN POINT WWTF	CAK	1/17/2022					Dry Ton	57840	6.41	RI-PR-00INC-0-NETC-
		20	BUCKLIN FOINT WWTF	CAK	1/18/2022					Dry Ton	56260	6.46	RI-PR-00INC-0-NETC-
1.2.2.7		202	BUCKLIN FOINT WWTF	CAK	1/19/2022					Dry Ton	48240	5.32	RI-PR-00INC-0-NETC-
			BUCKLIN FOURT WWTE	CAK	1/21/2022					Dry Ton	61660	5.84	RI-PR-00INC-0-NETC-
		20	BLICKLIN FOINT WWTF	CAK	112212022					Dry Ton	57180	6.19	RI-PR-00INC-0-NETC-
		20	BLICKLIN POINT WWTF	CAK	1/24/2022	-	6014797		Pound [	Dry Ton	61800	6.89	RI-PR-00INC-0-NETC-
100/239 /20000 PROV SOIL-BUCKIN FUNT		20	BLICKLIN POINT WWTF	CAK	1/25/2022	-			_	Dry Ton	56720	6.21	RI-PR-00INC-0-NETC-
		100	BUCKIIN POINT WWTE	CAK	1/26/2022				-	Dry Ton	51500	5.68	RI-PR-00INC-0-NETC-
	82 8	20	DUCKLIN CINT WINTE	CAK	1/27/2022				] punod	Dry Ton	45900	5.07	RI-PR-00INC-0-NETC-
		202	DUCKLIN FOINT WWIT	CAK	1/30/2022					Dry Ton	60646	6.60	RI-PR-00INC-0-NETC-
559/91 /50000 PROV SOIL-BUCKLIN FOINT		20	BUCKLIN POINT WWTF	CAK	1/31/2022				Pound [	Dry Ton	56680	6.16	RI-PR-00INC-0-NETC-
23 LOADS - WOONSOCKET - TOTALS	~	40									1238166	139.01	
								00 00					
23 LOADS TOTAL						% OULIDO AVG.	- E -	64.7					



435 Williams Ct, Suite 100 Baltimore, MD 21220



### INVOICE

Customer	Date	Doc No.
70-NBC110	2/4/2022	27588

Bill To Narragansett Attn: A/P Do One Service Providence F	Road			Grn:	63/370	0	
Terms	Due Date	PO	#	Project			
Net 30	3/6/2022	37312	21 (JAN 2022)	008364 759097 PR	OV SOILS-FIE	LDS POINT	
Plant	Qua	intity	Description		UOM	Rate	Amount
FIELDS POINT	WWTP	611.31	FEILDS POINT - DISP	OSAL - WOONSOCKET	Dry Ton	533.65	326,225.58
FIELDS POINT	WWTP	22.38	FEILDS POINT - SCUI	M - WOONSOCKET	Dry Ton	533.65	11,943.09



Invoice Total \$338,168.67
----------------------------

Please note new remittance info below:

Remit To Synagro Technologies, Inc PO BOX 1367 Albany, NY 12201-1367

Finance Charges will be applied to Past Due Invoices, For more information please contact Tonya Hoffman at 410-537-6154 or email at thoffman@synagro.com.

Account Statement					
Current	1-30 Days	31-60 Days	61-90 Days	Over 90 Days	Acct Balance
338,168.67	0.0	0.00	0.00	0.00	\$338,168.67

NBC - FIELDS POINT PROJ: 759097					JANUARY	JANUARY 2022 LOAD LIST	IST					CUST #: INV #:	70-NBC110 27588
Internal	No. of Concession	1000		sludge	Date	Distantine in the contract of		% Solid	licket	MOU	0020200	Buing	
Project	RMS#	Plant	Plant Name	Type	Loaded	<b>Billing Item Code</b>	Ticket#	Actual	MOU	(Billing)	Net Weight	Quantity	Where Applied
544380 759097 PROV SOILS-FIELDS POINT	2606	01	FIELDS POINT WWTF	CAK	1/1/2022	9097-01-INC-73	6010750	25.46	Pound	Dry Ton	56680	7.22	RI-PR-00INC-0-NETC-
	2606	5 3	FIELDS POINT WWTF	CAK	1/1/2022	9097-01-INC-73	6010749	25.46 25.46	Pound	Dry Ton	52700	6.71	RI-PR-00INC-0-NETC-
5443/8 750007 PROV SOILS-FIELUS POINT 64/382 750007 PPOV SOILS-FIELUS POINT	1606	5 5	FIELDS POINT WW IF	CAK	1/1/2022	9097-01-INC-73	6010752	25.64	Poind	Dry Ton	56800	7.28	RI-PR-00INC-0-NETC-
	1000	5 6	FIELDS POINT WWTF	CAK	1/2/2022	9097-01-INC-73	6010751	25.64	Pound	Dry Ton	52240	6.70	RI-PR-00INC-0-NETC-
759097 PROV SOILS-FIELDS	2606	01	FIELDS POINT WWTF	CAK	1/3/2022	9097-01-INC-73	6010755	27.08	Pound	Dry Ton	53480	7.24	RI-PR-00INC-0-NETC-
	2606	01	FIELDS POINT WWTF	CAK	1/3/2022	9097-01-INC-73	6010753	27.08	Pound	Dry Ton	50060	6.78	RI-PR-00INC-0-NETC-
544365 759097 PROV SOILS-FIELDS POINT	7606	01	FIELDS POINT WWTF	CAK	1/3/2022	9097-01-INC-73	6010754	27.08	Pound	Dry Ton	43340	5.87	RI-PR-00INC-0-NETC-
	2606	01	FIELDS POINT WWTF	CAK	1/4/2022	9097-01-INC-73	6010757	26.44	Pound	Dry Ton	52160	6.90	RI-PR-00INC-0-NETC-
759097 PROV SOILS-FIELDS	2606	6	FIELDS POINT WWTF	CAK	1/4/2022	9097-01-INC-73	6010756	26.44	Pound	Dry Ton	58260	7.70	RI-PR-00INC-0-NETC-
759097 PROV SOILS-FIELDS	1606	61	FIELDS POINT WW IF	CAK	1/4/2022	909/-01-INC-/3	96/0109	20.44	Pound	Doi Ton	49300	20.0	RI-PR-UUINC-U-NETC
544390 759097 PROV SOILS-FIELDS POINT 54540 750007 PPOV SOILS FIELDS POINT	19097	5 5	FIELDS POINT WWIF	CAK	1/4/2022	9097-01-INC-73	86/0100 6010760	26.44	Pound	Dry Ton	54820	6.86	RI-PR-00INC-0-NETC-
759097 PROV SOILS-FIELDS	1606	5 6	FIFI DS POINT WWTF	CAK	1/5/2022	9097-01-INC-73	6010762	25.04	Pound	Dry Ton	46340	5.80	RI-PR-00INC-0-NETC-
759097 PROV SOILS-FIELDS	2606	010	FIELDS POINT WWTF	CAK	1/5/2022	9097-01-INC-73	6010763	25.04	Pound	Dry Ton	57860	7.24	RI-PR-00INC-0-NETC-
	9097	01	FIELDS POINT WWTF	CAK	1/5/2022	9097-01-INC-73	6010761	25.04	Pound	Dry Ton	47060	5.89	RI-PR-00INC-0-NETC-
	2097	01	FIELDS POINT WWTF	CAK	1/6/2022	9097-01-INC-73	6010765	26.72	Pound	Dry Ton	58560	7.82	RI-PR-00INC-0-NETC-
545655 759097 PROV SOILS-FIELDS POINT	2097	01	FIELDS POINT WWTF	CAK	1/6/2022	9097-01-INC-73	6010766	26.72	Pound	Dry Ton	52960	7.08	RI-PR-00INC-0-NETC-
545653 759097 PROV SOILS-FIELDS POINT	2606	01	FIELDS POINT WWTF	CAK	1/6/2022	9097-01-INC-73	6010764	26.72	Pound	Dry Ton	54900	7.34	RI-PR-00INC-0-NETC-
	2097	01	FIELDS POINT WWTF	CAK	1/6/2022	9097-01-INC-73	6010767	26.72	Pound	Dry Ton	56780	7.59	RI-PR-00INC-0-NETC-
	2606	01	FIELDS POINT WWTF	CAK	1/7/2022	9097-01-INC-73	6010768	25.71	Pound	Dry Ton	60900	7.83	RI-PR-00INC-0-NETC-
759097 PROV SOILS-FIELDS POINT	2007	01	FIELDS POINT WWTF	CAK	1/7/2022	9097-01-INC-73	6010769	25.71	Pound	Dry Ton	51180	6.58	RI-PR-00INC-0-NETC-
759097 PROV SOILS-FIELDS POINT	2606		FIELDS POINT WWTF	CAK	1/8/2022	9097-01-INC-73	6010770	25.6	Pound	Uny Ion	03200	01.8	KI-PR-UUINC-U-NETC
	2007		FIELDS POINT WWIT	CAK	7202/9/1	8087-01-INC-73	L1/0L09	0,02	Pound		04200	CC. /	RI-PR-UNINC-U-NETC
545661 759097 PROV SOILS-FIELDS POINT	19097	5 6	FIELUS POINT WWIF	CAK	ZZNZIRIL	809/-01-INC-73	21/01/08	20.20	Pound	Dev Ton	01200	7 54	RI-PR-DOINC-0-NETC-
POINT	9007	5 6	FIELDS FOINT WWITE	CAK	1/10/2022	9097-01-INC-73	6010775	26.34	Poind	Dry Ton	51520	6.79	RI-PR-00INC-0-NETC-
750007 DROV SOILS-FIELDS FOINT	1606	5 6	FIFI DS POINT WWTF	CAK	1/10/2022	9097-01-INC-73	6010773	26.34	Pound	Dry Ton	53800	7.09	RI-PR-00INC-0-NETC-
759097 PROV SOILS-FIELDS POINT	2606	5 5	FIELDS POINT WWTF	CAK	1/11/2022	9097-01-INC-73	6010777	26.01	Pound	Dry Ton	54360	7.07	RI-PR-00INC-0-NETC-
759097 PROV SOILS-FIELDS POINT	2606	01	FIELDS POINT WWTF	CAK	1/11/2022	9097-01-INC-73	6010778	26.01	Pound	Dry Ton	51220	6.66	RI-PR-00INC-0-NETC-
	7606	01	FIELDS POINT WWTF	CAK	1/11/2022	9097-01-INC-73	6010779	26.01	Pound	Dry Ton	53840	7,00	RI-PR-00INC-0-NETC-
759097 PROV SOILS-FIELDS	7606	01	FIELDS POINT WWTF	CAK	1/11/2022	9097-01-INC-73	6010776	26.01	Pound	Dry Ton	57020	7.42	RI-PR-00INC-0-NETC-
759097 PROV SOILS-FIELDS POINT	2606	61	FIELDS POINT WWTF	CAK	1/12/2022	9097-01-INC-73	6010782	25.07	Pound	Dry Ton	43220	5.42 70	KI-PR-00INC-0-NETC
759097 PROV SOILS-FIELDS POINT	9097	5 5	FIELDS POINT WWTF	CAK	1/12/2022	909/-01-INC-/3	6010781	25.07	Pound	Dry Ton	49820	6.75	RI-PR-DUINC-U-NETC-
5003/1 / 2303/ PROV SOILS-FIELDS POINT	9097 0007	5 5	FIELDS FOINT WWTF	CAK	1112/2022	9097-01-INC-73	6010783	25.07	Pound	Dry Ton	55100	6.91	RI-PR-00INC-0-NETC-
759097 PROV SOILS-FIELDS POINT	1606	5 5	FIELDS POINT WWTF	CAK	1/13/2022	9097-01-INC-73	6010784	24.92	Pound	Dry Ton	51880	6.46	RI-PR-00INC-0-NETC-
759097 PROV SOILS-FIELDS POINT	1606	01	FIELDS POINT WWTF	CAK	1/13/2022	9097-01-INC-73	6010786	24.92	Pound	Dry Ton	49360	6.15	RI-PR-00INC-0-NETC-
759097 PROV SOILS-FIELDS POINT	2097	01	FIELDS POINT WWTF	CAK	1/13/2022	9097-01-INC-73	6010785	24.92	Pound	Dry Ton	51220	6.38	RI-PR-00INC-0-NETC-
	2606		FIELDS POINT WWTF	CAK	1/14/2022	9097-01-INC-73	6010788	26.03	Pound	Dry Ton	52580	6.84	RI-PR-00INC-0-NETC-
759097 PROV SOILS-FIELDS POINT	2606		FIELDS POINT WWTF	CAK	1/14/2022	9097-01-INC-73	6010789	26.03	Pound	Dry Ton	58000	7.51	RI-PR-00INC-0-NETC
5503/9 75909/ PKOV SOILS-FIELDS POINT 550386 759097 PROV SOILS-FIELDS POINT	1606	5 8	FIELDS POINT WW IF	CAK	1/15/2022	9097-01-INC-73	6010790	25.77	Pound	Dry Ton	57820	7.45	RI-PR-00INC-0-NETC-
759097 PROV SOILS-FIELDS POINT	1606	55	FIELDS POINT WWTF	CAK	1/16/2022	9097-01-INC-73	6010792	26.91	Pound	Dry Ton	54840	7.38	RI-PR-00INC-0-NETC-
759097 PROV SOILS-FIELDS POINT	7000	53	FIELDS POINT WWTF	CAK	1/16/2022	9097-01-INC-73	6010791	26.91 25 10	Pound	Dry Ton	51520 50180	6.93 7.45	RI-PR-00INC-0-NETC-
554511 759097 PROV SOILS-FIELUS POINT	1606	5	FIELDS POINT WW IF	CAN	77071111	01-0NI-1 0-1202	CE/0100	61.67	puno_i		23100	7.	

RI-PR-00INC-0-NETC- RI-PR-00INC-0-NETC- RI-PR-00INC-0-NETC- RI-PR-00INC-0-NETC- RI-PR-00INC-0-NETC- RI-PR-00INC-0-NETC- RI-PR-00INC-0-NETC- RI-PR-00INC-0-NETC-	6.94 6.94 8.18 7.49 7.47 6.87 6.87 6.87 6.87 611.31 11.12 11.125 22.375	49600 54600 554600 56780 56780 56780 56780 4714120 4000 4500 8500				5 AVG: 5 AVG: 5 002033 5 00205 5 00505 5 000505 5 00505 5 00505 5 000505 5 000505 5 000505 5 000505 5 0	9097-01-INC-73 9097-01-INC-73 9097-01-INC-73 9097-01-INC-73 9097-01-INC-73 9097-01-INC-73 9097-01-INC-73 9097-01-INC-73 9097-01-INC-73 9097-01-INC-8CUM 9097-01-INC-8CUM	1/28/2022 1/28/2022 1/30/2022 1/31/2022 1/31/2022 1/31/2022 1/31/2022 1/31/2022 1/31/2022 1/31/2022	LIQ CAK CAK CAK CAK CAK CAK	FIELDS POINT WWTF FIELDS POINT WWTF		7 9097 7 9097	<ul> <li>557327 759097 PROV SOILS-FIELDS POINT 9097</li> <li>557328 759097 PROV SOILS-FIELDS POINT 9097</li> <li>557328 759097 PROV SOILS-FIELDS POINT 9097</li> <li>559097 PROV SOILS-FIELDS POINT 9097</li> <li>550426 759097 PROV SOILS-FIELDS POINT 9097</li> <li>550426 759097 PROV SOILS-FIELDS POINT 9097</li> <li>557376 759097 PROV SOILS-FIELDS POINT 9097</li> </ul>
RI-PR-00INC-0-NETC- RI-PR-00INC-0-NETC- RI-PR-00INC-0-NETC- RI-PR-00INC-0-NETC- RI-PR-00INC-0-NETC- RI-PR-00INC-0-NETC- RI-PR-00INC-0-NETC- RI-PR-00INC-0-NETC- RI-PR-00INC-0-NETC- RI-PR-00INC-0-NETC- RI-PR-00INC-0-NETC- RI-PR-00INC-0-NETC-	7.08 6.52 5.95 7.71 7.27 6.40 6.40 6.40 7.54 7.54 7.54	56740 50100 52260 47680 57860 57860 57860 57840 57840 57840 57840 57840 57840 57840 57840 5720 5840 58840 56900	<ul> <li>d Dry Ton</li> </ul>	Pound Pound	24.94 24.94 24.94 24.94 24.94 26.75 26.75 25.55 25.55 25.55 25.55 25.55 25.55 25.55 25.55 25.55 25.55 25.55 25.55 25.55 25.46	5002016 5002017 5002018 5002019 5002022 5002022 5002022 5002025 5002025 5002025 5002026 5002026 5002026 5002023 5002023 5002023	9097-01-INC-73 9097-01-INC-73 9097-01-INC-73 9097-01-INC-73 9097-01-INC-73 9097-01-INC-73 9097-01-INC-73 9097-01-INC-73 9097-01-INC-73 9097-01-INC-73	1/25/2022 1/25/2022 1/25/2022 1/26/2022 1/26/2022 1/26/2022 1/27/2022 1/27/2022 1/27/2022 1/27/2022 1/27/2022 1/28/2022	CAK CAK CAK CAK CAK CAK CAK CAK CAK CAK	FIELDS POINT WWTF FIELDS POINT WWTF			
RI-PR-00INC-0-NETC- RI-PR-00INC-0-NETC- RI-PR-00INC-0-NETC- RI-PR-00INC-0-NETC- RI-PR-00INC-0-NETC- RI-PR-00INC-0-NETC- RI-PR-00INC-0-NETC- RI-PR-00INC-0-NETC-	6.53 6.53 6.53 6.64 6.64	51500 57700 56700 51920 51920 51860 51860 51860		brunod brunod brunod brunod brunod brunod brunod brunod brunod brunod	25.26 25.26 25.54 25.54 25.54 25.14 25.57 25.57 25.57	5002007 5002008 5002009 5002010 5002011 5002011 5002015 5002015	9097-01-INC-73 9097-01-INC-73 9097-01-INC-73 9097-01-INC-73 9097-01-INC-73 9097-01-INC-73 9097-01-INC-73 9097-01-INC-73	1/21/2022 1/21/2022 1/22/2022 1/22/2022 1/23/2022 1/23/2022 1/24/2022	CAK CAK CAK CAK CAK CAK	FIELDS POINT WWTF FIELDS POINT WWTF FIELDS POINT WWTF FIELDS POINT WWTF FIELDS POINT WWTF FIELDS POINT WWTF FIELDS POINT WWTF	222222222	79097 79097 79097 79097 79097 79097 79097 79097	554523 759097 PROV SOILS-FIELDS POINT 554524 759097 PROV SOILS-FIELDS POINT 554525 759097 PROV SOILS-FIELDS POINT 554527 759097 PROV SOILS-FIELDS POINT 554527 759097 PROV SOILS-FIELDS POINT 554528 759097 PROV SOILS-FIELDS POINT 557309 759097 PROV SOILS-FIELDS POINT 556291 759097 PROV SOILS-FIELDS POINT
RI-PR-00INC-0-NETC- RI-PR-00INC-0-NETC- RI-PR-00INC-0-NETC- RI-PR-00INC-0-NETC- RI-PR-00INC-0-NETC- RI-PR-00INC-0-NETC- RI-PR-00INC-0-NETC- RI-PR-00INC-0-NETC- RI-PR-00INC-0-NETC- RI-PR-00INC-0-NETC- RI-PR-00INC-0-NETC- RI-PR-00INC-0-NETC- RI-PR-00INC-0-NETC- RI-PR-00INC-0-NETC- RI-PR-00INC-0-NETC-	7.58 6.48 7.89 8.18 8.18 8.18 8.18 7.77 7.77 7.77 7.47 7.47 7.47 7.47 7.4	51460 55880 55880 55880 558920 57940 53700 53420 58400 58400 58400 58160 50840 50320 57680 57680			25.19 25.19 25.19 28.23 28.23 28.23 28.62 26.62 26.62 26.62 26.62 26.62 26.52 25.7 25.7 25.7 25.7 25.7 25.7 25.7	6010793 6010794 6010799 6010799 6010797 6010798 6010800 6010800 6010800 6002002 6002003 60020003 60020003 60020003 6002002003 60020002003 60020002000 60020000000 600200000 600200000000	9097-01-INC-73 9097-01-INC-73 9097-01-INC-73 9097-01-INC-73 9097-01-INC-73 9097-01-INC-73 9097-01-INC-73 9097-01-INC-73 9097-01-INC-73 9097-01-INC-73 9097-01-INC-73	1/17/2022 1/17/2022 1/18/2022 1/18/2022 1/19/2022 1/19/2022 1/19/2022 1/19/2022 1/19/2022 1/120/2022 1/20/2022 1/20/2022 1/20/2022	CAK CAK CAK CAK CAK CAK CAK CAK	FIELDS POINT WWTF FIELDS POINT WWTF			
RI-PR-00INC-0-NETC-	7.38	58580			25.19	6010793		1/17/2022	CAK	FIELDS POINT WWTF	25.5		554509 759097 PROV SOILS-FIELDS POINT



435 Williams Ct, Suite 100 Baltimore, MD 21220

# INVOICE

Customer	Date	Doc No.
70-NBC110	3/7/2022	28332

Bill To Narragansett B Attn: A/P Dep One Service R Providence RI	oad			Gm	: 631	507	
Terms	Due Date	PO #		Project			1.000 (11.00 A
Net 30	4/6/2022	373793 (FEB	2022)	008365 750000 PROV	/ SOIL-BUCKI	LIN POINT	
Plant		antity Descri			UOM	Rate	Amount
BUCKLIN POINT	r wwtp	152.1 WOONS	OCKET CAKE DIS	SPOSAL	Dry Ton	533.65	81,168.17
	by ce E-MAI 380	IED 32			Invoid	e Total	\$81,168.17
	v remittance info l	below:	4	7/53480			
Remit To Synagro Techno PO BOX 1367 Albany, NY 1220	ologies, Inc 01-1367			P A I BY:	MAR 2 9 2022	P A I D	

Finance Charges will be applied to Past Due Invoices, For more information please contact Tonya Hoffman at 410-537-6154 or email at thoffman@synagro.com. Any notice of change in payment instructions must be verified by telephone by calling the Accounting Manager, Jessica Murray (Stahl) at +1-443-917-6971 (or any update thereto provided by Synagro in writing).

Account Statement						
Current	1-30 Days		31-60 Days	61-90 Days	Over 90 Days	Acct Balance
81,168.17		0.00	0.00	0.00	0.00	\$81,168.17

NBC - F PROJ:	NBC - BUCKLIN POINT PROJ: 750000					FEB 2022 LOAD REPORT					CUST #: INV #:	70-NBC110 28332
Internal	Project	RMS#	Plant	Plant Name	Type	Uate Loaded Billing Item Code Ticket#	% Solid Actual	UOM	UOM (Billing)	Net Weight	Billing Quantity	Where Applied
209033	750000 DDOV SOIL BLICK IN DOINT	79097		BUCKLIN POINT WWTF	CAK	2/2/2022 9097-02-INC-73 6014184	22.25	Pound	Dry Ton	52100	5.80	RI-PR-00INC-0-NEI C-
100700		1000	3 8	BLICKI IN POINT WWTF	CAK	2/2/2022 9097-02-INC-73 6002289	22.25	Pound	Dry Ton	49080	5.46	RI-PR-00INC-0-NETC-
563396		1606		BUCKLIN POINT WWTF	CAK	9097-02-INC-73	21.57	Pound	Dry Ton	51720	5.58	RI-PR-00INC-0-NETC-
8/7999		1606	20	BLICKI IN POINT WWTF	CAK	9097-02-INC-73	21.35	Pound	Dry Ton	56000	5.98	RI-PR-00INC-0-NETC-
5002/9	750000 PROV SOIL-BUCKLIN POINT	1606	20	BLICKLIN POINT WWTF	CAK	9097-02-INC-73	21.88	Pound	Dry Ton	45220	4.95	RI-PR-00INC-0-NETC-
566264	750000 PROV SOIL-BUCKLIN POINT	1606	20	BUCKLIN POINT WWTF	CAK	9097-02-INC-73	21.6	Pound	Dry Ton	47880	5.17	RI-PR-00INC-0-NETC-
192996		1000	30	BUCKLIN POINT WWTF	CAK		22.22	Pound	Dry Ton	61480	6.83	RI-PR-00INC-0-NETC-
202000	750000 PROV SOIL-BUCKLIN FOINT	2000	20	RLICKLIN POINT WWTF	CAK	~	22.35	Pound	Dry Ton	28940	3.23	RI-PR-00INC-0-NETC-
007000		2000	30	BLICKLIN POINT WWTF	CAK	2/11/2022 9097-02-INC-73 6010803	22.24	Pound	Dry Ton	43300	4.82	RI-PR-00INC-0-NETC-
102000		2000	5	BLICKLIN POINT WWTF	CAK	2/12/2022 9097-02-INC-73 6002297	23.04	Pound	Dry Ton	49800	5.74	RI-PR-00INC-0-NETC-
C07002	750000 PROV SOIL-BUCKLIN FOINT	1000	3 8	BUICKI IN POINT WWTF	CAK	9097-02-INC-73	22.48	Pound	Dry Ton	58960	6.63	RI-PR-00INC-0-NETC-
664439		1606	20	BLICKLIN POINT WWTF	CAK		22.6	Pound	Dry Ton	63300	7.15	RI-PR-00INC-0-NETC-
044600	750000 FROV SOIL-BUCKLIN FOINT	2000	10	BUCKLIN POINT WWTF	CAK		22.62	Pound	Dry Ton	57080	6.46	RI-PR-00INC-0-NETC-
0000022		2000	00	BLICKLIN POINT WWTF	CAK		22.6	Pound	Dry Ton	44780	5.06	RI-PR-00INC-0-NETC-
5/1908		1000	070	BUCKLIN POINT WWTF	CAK		22.27	Pound	Dry Ton	53800	5.99	RI-PR-00INC-0-NETC-
760170		2000	30	BLICKLIN POINT WWTF	CAK		22.27	Pound	Dry Ton	56980	6.35	RI-PR-00INC-0-NETC-
5/1593		1606	20	BLICKLIN POINT WWTF	CAK	9097-02-INC-73	22.59	Pound	Dry Ton	64040	7.23	RI-PR-00INC-0-NETC-
5/0910		1606	3 60	BLICKLIN POINT WWTF	CAK	9097-02-INC-73	23,36	Pound	Dry Ton	55400	6.47	RI-PR-00INC-0-NETC-
5/331/		1606	20	BLICKLIN POINT WWTF	CAK		23.4	Pound	Dry Ton	49020	5.74	RI-PR-00INC-0-NETC-
010010		1000	0	BUCKI IN POINT WWTF	CAK		23.84	Pound	Dry Ton	61540	7.34	RI-PR-00INC-0-NETC-
010010		2000	10	BUCKI IN POINT WWTF	CAK	2/24/2022 9097-02-INC-73 6002308	23.45	Pound	Dry Ton	57500	6.74	RI-PR-00INC-0-NETC-
114010		1000	3 8	BLICKLIN POINT WWTF	CAK	2/26/2022 9097-02-INC-73 6002310	21.32	Pound	Dry Ton	61100	6.51	RI-PR-00INC-0-NETC-
012410	750000 PROV SOIL-BUCKLIN FOINT	1000	3 6	BLICKI IN POINT WWTF	CAK		21.63	Pound	Dry Ton	67120	7.26	RI-PR-00INC-0-NETC-
B1 +C/C		7000	30	BLICKLIN POINT WWTF	CAK	2/28/2022 9097-02-INC-73 6002311	21.94	Pound	Dry Ton	65180	7.15	RI-PR-00INC-0-NETC-
0/0100		1000	20	BUCKLIN POINT WWTF	CAK	2/28/2022 9097-02-INC-73 6002312	21.94	Pound	Dry Ton	59120	6.49	RI-PR-00INC-0-NETC-
1100/0	25 LOADS - WOONSOCKET - TOTALS:		ł							1360440	1.52.10	
	001 6 180 800 11					-SVG SUI IDS %	22.36					
	25 LOADS TOTAL					······································	An rost of the					



435 Williams Ct, Suite 100 Baltimore, MD 21220

# INVOICE

Customer	Date	Doc No.
70-NBC110	3/8/2022	28334

PO# 373121

Narragansett Bay Commission Attn: A/P Department One Service Road Providence RI 02905

**Bill To** 

Terms	Due Date	PO	#	Project			-
Net 30	4/7/2022	37312	21 (FEB 2022)	008364 759097 PR	OV SOILS-FIE	LDS POINT	
Plant	Qı	antity	Description		UOM	Rate	Amount
FIELDS POIN	T WWTP	561.77	FEILDS POINT - DISP	POSAL - WOONSOCKET	Dry Ton	533.65	299,788.56
FIFT DS POIN	TWWTP	14 48	FEILDS POINT - SCU	M - WOONSOCKET	Dry Ton	533.65	7 727 25

FIELDS POINT WWTP	14.48	FEILDS POINT - SCUM - WOONSOCKET	Dry '	Fon	533.65	7,727.25	
Finds 383	2			Invoic	e Total	\$307,515.81	

-					
Please	note	new	remittance	INTO	below:

**Remit To** Synagro Technologies, Inc PO BOX 1367 Albany, NY 12201-1367

Hu/53480 p D Δ MAR 2 9 2022 Δ 8 D D BY:

Finance Charges will be applied to Past Due Invoices, For more information please contact Tonya Hoffman at 410-537-6154 or email

Account Statement						
Current	1-30 Days		31-60 Days	61-90 Days	Over 90 Days	Acct Balance
388,683.98		0.00	0.00	0.00	0.00	\$388,683.98

NBC - FIELDS PROJ: 759097	NBC - FIELDS POINT PROJ: 759097					FEB 2022	FEB 2022 LOAD REPORT	R				0	CUST #: INV #:	70-NBC110 28334
Internal	Project	RMS#	Plant	Plant Name	Type	Date Loaded	Billing Item Code	Ticket#	% Solid Actual	Ticket	UOM (Billing)	Net Weight	Billing Quantity	Where Applied
	759097 PROV SOILS-FIELDS POINT	8		FIELDS POINT WWTF	CAK	2/1/2022	9097-01-INC-73	6002037	26.46	Pound	Dry Ton	60560	8.01	RI-PR-00INC-0-NETC-
562695 7	759097 PROV SOILS-FIELDS POINT 750007 PROV SOILS-FIELDS POINT	9097 9097	2 2	FIELDS POINT WW IF	CAK	2/1/2022	9097-01-INC-73	6002035	26.46	Pound	Dry Ton	56100	7.42	RI-PR-00INC-0-NETC-
	759097 PROV SOILS-FIELDS POINT	1000		FIELDS POINT WWTF	CAK	2/1/2022	9097-01-INC-73	6002038	26.46		Dry Ton	63360	8.38	RI-PR-00INC-0-NETC-
	759097 PROV SOILS-FIELDS POINT	2007		FIELDS POINT WWTF	CAK	2/2/2022	9097-01-INC-73	6002042	26.64	Pound	Dry Ton	58480	7.79	RI-PR-00INC-0-NETC-
	759097 PROV SOILS-FIELDS POINT	1606		FIELDS POINT WWTF	CAK	2/2/2022	9097-01-INC-73	6002041	26.64 26.64		Dry Ton	48300	6.43 8.27	RI-PR-00INC-0-NETC-
	759097 PROV SOILS-FIELDS POINT	2000	2 9	FIELDS POINT WWIF	CAK	22021212	9097-01-INC-73	6002039	26.64	Pound	Dry Ton	60360	8.04	RI-PR-00INC-0-NETC-
1 192990 1	750097 PROV SOILS-FIELUS FOINT	1808		FIELDS FOINT WWIT	CAK	213/2022	9097-01-INC-73	6002044	26.59		Dry Ton	57100	7.59	RI-PR-00INC-0-NETC-
	759097 PROV SOILS-FIELDS POINT	1606		FIELDS POINT WWTF	CAK	2/3/2022	9097-01-INC-73	6002046	26.59	Pound	Dry Ton	57720	7.67	RI-PR-00INC-0-NETC-
	759097 PROV SOILS-FIELDS POINT	7606		FIELDS POINT WWTF	CAK	2/3/2022	9097-01-INC-73	6002045	26.59	Pound	Dry Ton	49560	6.59	RI-PR-00INC-0-NETC-
	759097 PROV SOILS-FIELDS POINT	79097		FIELDS POINT WWTF	CAK	2/3/2022	9097-01-INC-73	6002043	26.59	Pound	Dry Ton	56000	7.45	RI-PR-00INC-0-NETC-
	759097 PROV SOILS-FIELDS POINT	2606		FIELDS POINT WWTF	CAK	2/4/2022	909/-01-INC-/3	6002049	10.02	Pound	Day Ton	00800	7.61	N-PR-00INC-0-NETC-
566295 7	759097 PROV SOILS-FIELDS POINT	79097	5 6	FIELDS POINT WW IF	CAK	2/4/2022	9097-01-INC-73	6002047	26.01	Pound	Dry Ton	58540	7.61	RI-PR-00INC-0-NETC-
	759097 PROV SOILS-FIELDS FOINT	1606		FIELDS POINT WWTF	CAK	2/5/2022	9097-01-INC-73	6002052	28.74		Dry Ton	66940	9.62	RI-PR-00INC-0-NETC-
	759097 PROV SOILS-FIELDS POINT	2007		FIELDS POINT WWTF	CAK	2/5/2022	9097-01-INC-73	6002050	28.74	Pound	Dry Ton	54500	7.83	RI-PR-00INC-0-NETC-
	759097 PROV SOILS-FIELDS POINT	2606		FIELDS POINT WWTF	CAK	2/5/2022	9097-01-INC-73	6002051	28.74	Pound	Dry Ton	59240 66660	8.51	RI-PR-00INC-0-NETC-
	759097 PROV SOILS-FIELDS POINT	1909	210.5	FIELDS POINT WWTF	CAK	7707/0/7	9097-01-INC-73	6002000	24.42	Dound	Dry Ton	60640	8 46	RI-PR-00INC-0-NETC-
566299 /	759097 PROV SOILS-FIELDS POINT 759097 PROV SOILS-FIELDS POINT	1808	5 5	FIELDS POINT WWIT	CAK	2/7/2022	9097-01-INC-73	6002056	27.91	Pound	Dry Ton	61900	8.64	RI-PR-00INC-0-NETC-
	759097 PROV SOILS-FIELDS POINT	2606		FIELDS POINT WWTF	CAK	2/7/2022	9097-01-INC-73	6002055	27.91	Pound	Dry Ton	57380	8.01	RI-PR-00INC-0-NETC-
	759097 PROV SOILS-FIELDS POINT	7606		FIELDS POINT WWTF	CAK	2/7/2022	9097-01-INC-73	6002057	27.91	Pound	Dry Ton	56660	7.91	RI-PR-00INC-0-NETC-
	759097 PROV SOILS-FIELDS POINT	79097		FIELDS POINT WWTF	CAK	2/8/2022	9097-01-INC-73	6002059	24.28	Pound	Dry Ton	56840	6.90	RI-PR-00INC-0-NETC-
	759097 PROV SOILS-FIELDS POINT	79097		FIELDS POINT WWTF	CAK	2/8/2022	9097-01-INC-73	8602009	24.28 25.36	Dound	Dry Ton	0200C	7 96	RI-PR-00INC-0-NETC-
	759097 PROV SOILS-FIELDS POINT	19097	5 6	FIELDS POINT WW IF	CAK	2202/012	9097-01-INC-73	6002061	25.36	Pound	Dry Ton	52700	6.68	RI-PR-00INC-0-NETC-
566305 7	759097 PROV SOILS-FIELDS FOINT	1606		FIELDS POINT WWTF	CAK	2/9/2022	9097-01-INC-73	6002060	25.36	Pound	Dry Ton	62340	7.91	RI-PR-00INC-0-NETC-
	759097 PROV SOILS-FIELDS POINT	79097		FIELDS POINT WWTF	CAK	2/9/2022	9097-01-INC-73	6002063	25.36	Pound	Dry Ton	53560	6.79	RI-PR-00INC-0-NETC-
	759097 PROV SOILS-FIELDS POINT	2606		FIELDS POINT WWTF	CAK	2/10/2022	9097-01-INC-73	6002066	25.5 25		Dry Ton	60340	7.69	RI-PR-00INC-0-NETC-
	759097 PROV SOILS-FIELDS POINT	9097 ana7	5 9	FIELDS POINT WWTF	CAK	2/10/2022	9097-01-INC-73	6002064	25.5	Pound	Dry Ton	40300 54540	6.95	RI-PR-00INC-0-NETC-
566312 7	759097 PROV SOILS-FIELDS FOINT	1606		FIELDS POINT WWTF	CAK	2/11/2022	9097-01-INC-73	6002067	26.84	Pound	Dry Ton	55420	7.44	RI-PR-00INC-0-NETC-
	759097 PROV SOILS-FIELDS POINT	2606		FIELDS POINT WWTF	CAK	2/11/2022	9097-01-INC-73	6002068	26.84		Dry Ton	52360	7.03	RI-PR-00INC-0-NETC-
	759097 PROV SOILS-FIELDS POINT	2007		FIELDS POINT WWTF	CAK	2/13/2022	9097-01-INC-73	6002069	24.59		Dry Ton	55960	6.88	RI-PR-00INC-0-NETC-
	759097 PROV SOILS-FIELDS POINT	2000	5 2	FIELDS POINT WWTF	CAK	2/13/2022	9097-01-INC-73	6002070	24.59	Pound	Dry Ton	08116	0.29 7.18	RI-PR-00INC-0-NETC-
1 144800	750007 PPOV SOILS-FIELDS FOINT	0007		FIELDS FOINT WWTF	CAK	2/14/2022	9097-01-INC-73	6002072	23.99		Dry Ton	59540	7.14	RI-PR-00INC-0-NETC-
	759097 PROV SOILS-FIELDS POINT	1000		FIELDS POINT WWTF	CAK	2/14/2022	9097-01-INC-73	6002073	23.99		Dry Ton	58340	7.00	RI-PR-00INC-0-NETC-
	759097 PROV SOILS-FIELDS POINT	2007		FIELDS POINT WWTF	CAK	2/15/2022	9097-01-INC-73	6002074	26.05		Dry Ton	62320	8.12	RI-PR-00INC-0-NETC-
	759097 PROV SOILS-FIELDS POINT	2000	5 6	FIELDS POINT WWTF	CAK	2/15/2022	9097-01-INC-73	6002076 6002075	26.05	Pound	Dry Ton	5394U 61660	8.03	RI-PR-00INC-0-NETC-
570914 7	759097 PROV SOILS-FIELDS POINT 759097 PROV SOILS-FIELDS POINT	1606		FIELDS POINT WWIT	CAK	2/16/2022	9097-01-INC-73	6002078	25.83	Pound	Dry Ton	66720	8.62	RI-PR-00INC-0-NETC-
	759097 PROV SOILS-FIELDS POINT	2606		FIELDS POINT WWTF	CAK	2/16/2022	9097-01-INC-73	6002079	25.83	Pound	Dry Ton	60640	7.83	RI-PR-00INC-0-NETC-
570913	759097 PROV SOILS-FIELDS POINT	2606		FIELDS POINT WWIF	CAK	27/16/2022	808/-01-INC-/3	0002011	60.02	nunod		04000	CT./	

759097 PROV SOILS-FIELDS POINT	0		CAK	2/17/2022	9097-01-INC-73	6002080	26.77	Pound	Dry Ton	59260 61060	7.93	RI-PR-00INC-0-NETC-
570920 759097 PROV SOILS-FIELDS POINT 9097 570921 759097 PROV SOILS-FIELDS POINT 9097	5 6	1 FIELDS POINT WWIF	CAK	2/17/2022	9097-01-INC-73	6002082	26.77	Pound	Dry Ton	62540	8.37	RI-PR-00INC-0-NETC-
759097 PROV SOILS-FIELDS POINT	0		CAK	2/18/2022	9097-01-INC-73	6002085	27.45	Pound	Dry Ton	57060	7.83	RI-PR-00INC-0-NETC-
759097 PROV SOILS-FIELDS POINT	01		CAK	2/18/2022	9097-01-INC-73	6002084	27.45	Pound	Dry Ton	57700	7.92	RI-PR-00INC-0-NETC-
759097 PROV SOILS-FIELDS POINT	01	1 FIELDS POINT WWTF	CAK	2/18/2022	9097-01-INC-73	6002083	27.45	Pound	Dry Ton	62220	8.54	RI-PR-00INC-0-NETC-
759097 PROV SOILS-FIELDS POINT	01	1 FIELDS POINT WWTF	CAK	2/19/2022	9097-01-INC-73	6002086	27.45	Pound	Dry Ton	64400	8.84	RI-PR-00INC-0-NETC-
÷	01	1 FIELDS POINT WWTF	CAK	2/19/2022	9097-01-INC-73	6002087	27.45	Pound	Dry Ton	55360	7.60	RI-PR-00INC-0-NETC-
759097 PROV SOILS-FIELDS POINT	01	1 FIELDS POINT WWTF	CAK	2/21/2022	9097-01-INC-73	6002088	26.23	Pound	Dry Ton	67360	8.83	RI-PR-00INC-0-NETC-
759097 PROV SOILS-FIELDS POINT	01	1 FIELDS POINT WWTF	CAK	2/21/2022	9097-01-INC-73	6002091	26.23	Pound	Dry Ton	57700	7.57	RI-PR-00INC-0-NETC-
573321 759097 PROV SOILS-FIELDS POINT 9097	01	1 FIELDS POINT WWTF	CAK	2/21/2022	9097-01-INC-73	6002089	26.23	Pound	Dry Ton	61980	8.13	RI-PR-00INC-0-NETC-
759097 PROV SOILS-FIELDS POINT	01	1 FIELDS POINT WWTF	CAK	2/21/2022	9097-01-INC-73	6002090	26.23	Pound	Dry Ton	58700	7.70	RI-PR-00INC-0-NETC-
759097 PROV SOILS-FIELDS POINT	01		CAK	2/22/2022	9097-01-INC-73	6002093	26.18	Pound	Dry Ton	59960	7.85	RI-PR-00INC-0-NETC-
	01	1 FIELDS POINT WWTF	CAK	2/22/2022	9097-01-INC-73	6002092	26.18	Pound	Dry Ton	66660	8.73	RI-PR-00INC-0-NETC-
. A	0	1 FIELDS POINT WWTF	CAK	2/23/2022	9097-01-INC-73	6002096	25.94	Pound	Dry Ton	62360	8.09	RI-PR-00INC-0-NETC-
759097 PROV SOILS-FIELDS POINT	01	1 FIELDS POINT WWTF	CAK	2/23/2022	9097-01-INC-73	6002094	25.94	Pound	Dry Ton	57660	7.48	RI-PR-00INC-0-NETC-
759097 PROV SOILS-FIELDS POINT	01		CAK	2/23/2022	9097-01-INC-73	6002095	25.94	Pound	Dry Ton	54100	7.02	RI-PR-00INC-0-NETC-
759097 PROV SOILS-FIELDS POINT	01	1 FIELDS POINT WWTF	CAK	2/24/2022	9097-01-INC-73	6002097	25.72	Pound	Dry Ton	50100	6.44	RI-PR-00INC-0-NETC-
759097 PROV SOILS-FIELDS POINT	01	1 FIELDS POINT WWTF	CAK	2/24/2022	9097-01-INC-73	6002099	25.72	Pound	Dry Ton	58560	7.53	RI-PR-00INC-0-NETC-
÷.,	01	1 FIELDS POINT WWTF	CAK	2/24/2022	9097-01-INC-73	6002100	25.72	Pound	Dry Ton	52060	6.70	RI-PR-00INC-0-NETC-
10	01	1 FIELDS POINT WWTF	CAK	2/24/2022	9097-01-INC-73	6002098	25.72	Pound	Dry Ton	57040	7.34	RI-PR-00INC-0-NETC-
- C	01	1 FIELDS POINT WWTF	CAK	2/25/2022	9097-01-INC-73	6002101	24.7	Pound	Dry Ton	44620	5.51	RI-PR-00INC-0-NETC-
575427 759097 PROV SOILS-FIELDS POINT 9097	01	1 FIELDS POINT WWTF	CAK	2/25/2022	9097-01-INC-73	6002102	24.7	Pound	Dry Ton	65260	8.06	RI-PR-00INC-0-NETC-
10.00	0	1 FIELDS POINT WWTF	CAK	2/26/2022	9097-01-INC-73	6002103	23.98	Pound	Dry Ton	52320	6.27	RI-PR-00INC-0-NETC-
. S.	01	1 FIELDS POINT WWTF	CAK	2/27/2022	9097-01-INC-73	6002104	25.47	Pound	Dry Ton	52500	69.9	RI-PR-00INC-0-NETC-
	01		CAK	2/27/2022	9097-01-INC-73	6002105	25.47	Pound	Dry Ton	48120	6.13	RI-PR-00INC-0-NETC-
10.0	01	1 FIELDS POINT WWTF	CAK	2/28/2022	9097-01-INC-73	6002107	25.15	Pound	Dry Ton	44740	5.63	RI-PR-00INC-0-NETC-
	01	1 FIELDS POINT WWTF	CAK	2/28/2022	9097-01-INC-73	6002108	25.15	Pound	Dry Ton	56580	7.12	RI-PR-00INC-0-NETC-
	01	1 FIELDS POINT WWTF	CAK	2/28/2022	9097-01-INC-73	6002106	25.15	Pound	Dry Ton	62160	7.82	RI-PR-00INC-0-NETC-
	ŝ								2	4276820	561.77	
74 CAKE LOADS TOTAL					% SOLIDS AVG:	S AVG:	26.23					
FZ6195 Z59097 PROV SOII S-FIEL DS POINT 9097	01	1 FIELDS POINT WWTF	<b>LIQ</b>	2/28/2022	2/28/2022 9097-01-INC-SCIJM	108	77.15	Gallon	Dry Ton	4500	14.48	RI-PR-00INC-0-NETC-
1 SCUM LOAD - WOONSOCKET - TOTAL:										4500	14.48	I
1 SCUM LOAD TOTAL					% SOLIDS AVG:	S AVG:	77.15					



435 Williams Ct, Suite 100 Baltimore, MD 21220

# Invoice

70.NBC110 4/7/2022 20053	Customer	Date	Doc No.
	70-NBC110	4/7/2022	29053

Bill To Narraganset Attn: A/P D One Service Providence	Road		E Gru:	Jo E-M 4 4 1031	16210	
Terms	Due Date	PO#	Project			
Net 30	5/7/2022	373793 (MAR 2022)	008365 750000 PROV	SOIL-BUCKI	.IN POINT	
Plant		antity Description		UOM Dry Ton	Rate 533.6	Amount
BUCKLIN PO	INTWWIP	240.77 WOONSOCKET CAKE	DISPUSAL	Dry Ion		5 126,460.91
		147 534	80	Invoid	e Total	\$128,486.91

Please note new remittance info below:

Remit To Synagro Technologies, Inc PO BOX 1367 Albany, NY 12201-1367



Finance Charges will be applied to Past Due Invoices, For more information please contact Tonya Hoffman at 410-537-6154 or email at thoffman@synagro.com. Any notice of change in payment instructions must be verified by telephone by calling the Accounting Manager, Jessica Murray (Stahl) at +1-443-917-6971 (or any update thereto provided by Synagro in writing).

Account Statement					
Current	1-30 Days	31-60 Days	61-90 Days	Over 90 Days	Acct Balance
572,595.78	0.00	0.00	0.00	0.00	\$572,595.78

NIBC BUCKLIN POINT PROJ: 750000					MARCH	MARCH LOAD REPORT					CUST #: INV #:	70-NBC110 29053
Internal	C. T. A. L. L.			Sludge	Date		% Solid	licket	MON		Builing	
ID Project	RMS#	-	Plant Name	Type	Loaded		Actual	WON	(Billing)	Net Weight	Quantity	Where Applied
	2007		BUCKLIN POINT WWTF	CAK	3/1/2022	-	21.76	Pound	Day Ton	67/60	6 77	CI-PR-UUINC-U-NETC-
	1606		BUCKLIN POINT WWIF	CAN VAV	22021216	9097-02-INC 73 6002313	21.00	Dating	Day Ton	66360	7 19	R-DOINC-0-NETC-
	1606		BUCKLIN POINT WWITE		22021210		00.12	Daniad	Dry Ton	56400	6 30	RI-PR-DOINC-D-NETC-
	1606		BUCKLIN POINT WWIT	AND NAC	22021916		22.04	Drino	Day Ton	59220	6 73	R-DOINC-0-NETC-
583282 750000 PKOV SOIL-BUCKLIN POINT	1606	2 2	BUCKLIN POINT WWITE	CAK	22021010		22 42	puno	Drv Ton	50760	5.69	RI-PR-00INC-0-NETC-
504733 750000 PROV SOIL-EUCKLIN FOINT	1606		BUCKLIN FOINT WWTF	CAK	3/7/2022		21.86	Pound	Drv Ton	64080	7.00	RI-PR-00INC-0-NETC-
	1000		BLICKLIN POINT WWTF	CAK	3/8/2022		22.64	Pound	Dry Ton	57180	6.47	RI-PR-00INC-0-NETC-
	1606		BUCKLIN POINT WWTF	CAK	3/9/2022		22.31	Pound	Dry Ton	60640	6.76	RI-PR-00INC-0-NETC-
	9097		BUCKLIN POINT WWTF	CAK	3/10/2022		22.96	Pound	Dry Ton	63820	7.33	RI-PR-00INC-0-NETC-
	9097		BUCKLIN POINT WWTF	CAK	3/11/2022	9097-02-INC-73 6002323	22.16	Pound	Dry Ton	67820	7.51	RI-PR-00INC-0-NETC-
	2097		BUCKLIN POINT WWTF	CAK	3/12/2022	9097-02-INC-73 6002324	22.43	Pound	Dry Ton	59460	6.67	RI-PR-00INC-0-NETC-
	2097		BUCKLIN POINT WWTF	CAK	3/13/2022	9097-02-INC-73 6002325	21.07	Pound	Dry Ton	64240	6.77	RI-PR-00INC-0-NETC-
	2097		BUCKLIN POINT WWTF	CAK	3/14/2022	9097-02-INC-73 6002326	21.63	Pound	Dry Ton	68560	7.42	RI-PR-00INC-0-NETC-
	9097	02	BUCKLIN POINT WWTF	CAK	3/15/2022	112	21.7	Pound	Dry Ton	64480	7.00	RI-PR-00INC-0-NETC-
	2097	02	BUCKLIN POINT WWTF	CAK	3/15/2022	9097-02-INC-73 6002328	21.7	Pound	Dry Ton	60040	6.51	RI-PR-00INC-0-NETC-
	2097		BUCKLIN POINT WWTF	CAK	3/16/2022	9097-02-INC-73 6002329	22.05	Pound	Dry Ton	63200	6.97	RI-PR-00INC-0-NETC-
	2097		BUCKLIN POINT WWTF	CAK	3/17/2022	9097-02-INC-73 6002330	22.1	Pound	Dry Ton	64100	7.08	RI-PR-00INC-0-NETC-
	7606	02	BUCKLIN POINT WWTF	CAK	3/18/2022	9097-02-INC-73 6002331	22.48	Pound	Dry Ton	63760	7.17	RI-PR-00INC-0-NETC-
	9097	02	BUCKLIN POINT WWTF	CAK	3/19/2022	9097-02-INC-73 6002332	22.67	Pound	Dry Ton	63880	7.24	RI-PR-00INC-0-NETC-
	9097		BUCKLIN POINT WWTF	CAK	3/20/2022	9097-02-INC-73 6002333	22.59	Pound	Dry Ton	62260	7.03	RI-PR-00INC-0-NETC-
590438 750000 PROV SOIL-BUCKLIN POINT	9097	02	BUCKLIN POINT WWTF	CAK	3/21/2022	0.00		Pound	Dry Ton	60600	6.88	RI-PR-00INC-0-NETC-
	2097	02	BUCKLIN POINT WWTF	CAK	3/22/2022	9097-02-INC-73 6002335		Pound	Dry Ton	52340	6.19	RI-PR-00INC-0-NETC-
594229 750000 PROV SOIL-BUCKLIN POINT	2097		BUCKLIN POINT WWTF	CAK	3/23/2022	17.0		Pound	Dry Ton	65400	7.56	RI-PR-00INC-0-NETC-
594234 750000 PROV SOIL-BUCKLIN POINT	2007		BUCKLIN POINT WWTF	CAK	3/24/2022			Pound	Dry Ton	66200	7.57	RI-PR-00INC-0-NETC-
594231 750000 PROV SOIL-BUCKLIN POINT	9097		BUCKLIN POINT WWTF	CAK	3/24/2022			Pound	Dry Ton	63220	7.23	RI-PR-00INC-0-NETC-
594236 750000 PROV SOIL-BUCKLIN POINT	2007		BUCKLIN POINT WWTF	CAK	3/25/2022			Pound	Ury Ion	268ZU	0.43	KI-FR-UUINC-U-NETC-
	2606		BUCKLIN POINT WWTF	CAK	3/26/2022		22.73	Pound	Dry Ton	63060	/.1/	KI-PK-UUINC-U-NETC-
594240 750000 PROV SOIL-BUCKLIN POINT	9097		BUCKLIN POINT WWTF	CAK	3/27/2022		16.22	Found		00500	1.30	KI-FK-UUINC-U-NETC-
596279 750000 PROV SOIL-BUCKLIN POINT	2097		BUCKLIN POINT WWTF	CAK	3/28/2022		22.28	Pound		58220	6.49	KI-PR-UUINC-U-NETC-
596280 750000 PROV SOIL-BUCKLIN POINT	2097	02	BUCKLIN POINT WWTF	CAK	3/28/2022			Pound		02965	0.04	KI-FK-UUINC-U-NETC-
596282 750000 PROV SOIL-BUCKLIN POINT	2606		BUCKLIN POINT WWTF	CAK	3/29/2022		2	Pound	Dry Ton	64420	7.26	RI-PR-00INC-0-NETC-
600073 750000 PROV SOIL-BUCKLIN POINT	2097	02	BUCKLIN POINT WWTF	CAK	3/30/2022		23	Pound	Dry Ton	62480	7.19	RI-PR-00INC-0-NEIC-
600080 750000 PROV SOIL-BUCKLIN POINT	9097	02	BUCKLIN POINT WWTF	CAK	3/31/2022			Pound	-	54380	6.31	RI-PR-00INC-0-NETC-
6)0079 750000 PROV SOIL-BUCKLIN POINT	2007	02	BUCKLIN POINT WWTF	CAK	3/31/2022	9097-02-INC-73 6002346	23.22	Pound	Dry Ton	53100	6.17	RI-PR-00INC-0-NETC-
35 LOADS - TOTALS:										2149720	240.77	
261 OADS TOTAL						% SOLIDS AVG	22 42				STATES OF TAXABLE PARTY.	
33 LUAUS IVIAL												



435 Williams Ct, Suite 100 Baltimore, MD 21220

# INVOICE

Customer	Date	Doc No.
70-NBC110	4/7/2022	29054

Invoice Total

\$444,108.87

Narragansett Attn: A/P D One Service Providence F	Road	on		Grn	431	429	
Terms	Due Da	te PO i	#	Project			
Net 30	5/7/2022	37312	21 (MAR 2022)	008364 759097 PRO	OV SOILS-FIE	LDS POINT	
Plant		Quantity	Description		UOM	Rate	Amount
FIELDS POINT	T WWTP	821.66	FEILDS POINT - DISPO	SAL - WOONSOCKET	Dry Ton	533.65	438,478.86
FIELDS POINT	T WWTP	10.55	FEILDS POINT - SCUM	- WOONSOCKET	Dry Ton	533.65	5,630.01

Sel	
E-MAILED H/8/22	44

Please note new remittance info below:

Remit To	
Synagro Technologies, Inc PO BOX 1367 Albany, NY 12201-1367	





Finance Charges will be applied to Past Due Invoices, For more information please contact Tonya Hoffman at 410-537-6154 or email

Account Statement					
Current	1-30 Days	31-60 Days	61-90 Days	Over 90 Days	Acct Balance
444,108.87	0.00	0.00	0.00	0.00	\$444,108.87

NBC FI PROJ:	NISC FIELDS POINT PIROJ: 759097					MARCH	MARCH LOAD REPORT	L				-	CUST #: INV #:	70-NBC110 29054
Internal	Designed	BMS#	plant	Plant Name	Sludge	Date	Billing Item Code	Ticket#	% Solid Actual	Licket	(Billing)	Net Weight	Billing Cluantity	Where Applied
580760	759097 PROV SOILS-FIELDS POINT	20097	10	FIELD	CAK	3/1/2022	9097-01-INC-73	6002110	26.02	Pound	Dry Ton	61380	7.99	RI-PR-00INC-0-NETC-
580759	759097 PROV SOILS-FIELDS POINT	2007	01	FIELDS POINT WWTF	CAK	3/1/2022	9097-01-INC-73	6002109	26.02	Pound	Dry Ton	54480	7.09	RI-PR-00INC-0-NETC-
580761	759097 PROV SOILS-FIELDS POINT	2000	6 6	FIELDS POINT WWTF	CAK	220211/6	909/-01-INC-/3	6002111 6002113	20.02	Pound	Drv Ton	56160	7.91	RI-PR-00INC-0-NETC-
580765	759097 PROV SOILS-FIELUS POINT 769007 PPOV SOILS-FIELUS POINT	1808	5 5	FIFLUS FOINT WWTF	CAK	3/2/2022	9097-01-INC-73	6002114	28.16	Pound	Dry Ton	64600	9.10	RI-PR-00INC-0-NETC-
580762	759097 PROV SOILS-FIELDS POINT	9097	5 5	FIELDS POINT WWTF	CAK	3/2/2022	9097-01-INC-73	6002112	28.16	Pound	Dry Ton	62340	8.78	RI-PR-00INC-0-NETC-
583283	759097 PROV SOILS-FIELDS POINT	9097	01	FIELDS POINT WWTF	CAK	3/2/2022	9097-01-INC-73	6002115	28.16	Pound	Dry Ton	60400	8.50	RI-PR-00INC-0-NETC-
583288	759097 PROV SOILS-FIELDS POINT	2007	01	FIELDS POINT WWTF	CAK	3/3/2022	9097-01-INC-73	6002119	25.72	Pound	Dry Ton	5/160	ر٤./ ٥٢ ٦	KI-PR-UUINC-U-NETC-
583287	759097 PROV SOILS-FIELDS POINT	2000	66	FIELDS POINT WWTF	CAK	3/3/2022	909/-01-INC-73	6002117	25.72	Pound	Drv Tan	40040 51020	6.56	RI-PR-00INC-0-NETC-
583286	750007 PROV SOILS-FIELDS FOINT	1606	5 5	FIELDS POINT WWTF	CAK	3/3/2022	9097-01-INC-73	6002116	25.72	Pound	Dry Ton	56240	7.23	RI-PR-00INC-0-NETC-
583292	759097 PROV SOILS-FIELDS POINT	9097	6	FIELDS POINT WWTF	CAK	3/4/2022	9097-01-INC-73	6002123	26.85	Pound	Dry Ton	57660	7.74	RI-PR-00INC-0-NETC-
583289	759097 PROV SOILS-FIELDS POINT	9097	01	FIELDS POINT WWTF	CAK	3/4/2022	9097-01-INC-73	6002120	26.85	Pound	Dry Ton	53340	7.16	RI-PR-00INC-0-NETC-
583290	759097 PROV SOILS-FIELDS POINT	2007	01	FIELDS POINT WWTF	CAK	3/4/2022	9097-01-INC-73	6002121	26.85	Pound	Dry Ton	52300	7.02	RI-PR-00INC-0-NETC-
583291	759097 PROV SOILS-FIELDS POINT	2606	01	FIELDS POINT WWTF	CAK	3/4/2022	9097-01-INC-73	6002122	20.85	Pound	Dry Ton	49120 64480	20.0	PL-PR-DUINC-U-INETC-
583294	759097 PROV SOILS-FIELDS POINT	19097	5 5	FIELDS POINT WW IF	CAK	2/202/2/2	909/-01-INC-73	6002126	26.25	Pound	Drv Ton	58720	7.71	RI-PR-00INC-0-NETC-
002290	750002 PPOV SOILS-FIELDS FOINT	0007	5 5	FIELDS FOINT WWTF	CAK	3/5/2022	9097-01-INC-73	6002124	26.25	Pound	Dry Ton	58120	7.63	RI-PR-00INC-0-NETC-
583297	759097 PROV SOILS-FIELDS FOINT	1606	5 5	FIELDS POINT WWTF	CAK	3/6/2022	9097-01-INC-73	6002127	24.75	Pound	Dry Ton	63440	7.85	RI-PR-00INC-0-NETC-
533298	759097 PROV SOILS-FIELDS POINT	9097	01	FIELDS POINT WWTF	CAK	3/6/2022	9097-01-INC-73	6002128	24.75	Pound	Dry Ton	52700	6.52	RI-PR-00INC-0-NETC-
534289	759097 PROV SOILS-FIELDS POINT	2007	01	FIELDS POINT WWTF	CAK	3/7/2022	9097-01-INC-73	6002130	26.46	Pound	Dry Ton	55520	7.35	RI-PR-00INC-0-NETC-
534291	759097 PROV SOILS-FIELDS POINT	2606	01	FIELDS POINT WWTF	CAK	3/7/2022	9097-01-INC-73	6002132	26.46 26.46	punod	Dry Ton	62340 53460	8.25 7 07	RI-PR-DUINC-U-NETC-
534290	759097 PROV SOILS-FIELDS POINT	9097	5 6	FIELUS POINT WWIF	CAR	22021115	0007 01 INC 73	0012000	26.46	Dound	Dry Ton	60940	8.06	RI-PR-DOINC-0-NETC-
534288	759097 PROV SOILS-FIELDS POINT	9097	50	FIELDS POINT WW IF	CAK	3/1/2022	9097-01-INC-73	6002133	25.39	Pound	Dry Ton	54280	6.89	RI-PR-00INC-0-NETC-
2624292	759097 PROV SOILS-FIELDS FOINT 759097 PROV SOILS-FIELDS POINT	1606	5 5	FIELDS POINT WWTF	CAK	3/8/2022	9097-01-INC-73	6002134	25.39	Pound	Dry Ton	47640	6.05	RI-PR-00INC-0-NETC-
534295	759097 PROV SOILS-FIELDS POINT	2606	01	FIELDS POINT WWTF	CAK	3/8/2022	9097-01-INC-73	6002136	25.39	Pound	Dry Ton	55520	7.05	RI-PR-00INC-0-NETC-
534294	759097 PROV SOILS-FIELDS POINT	2007	01	FIELDS POINT WWTF	CAK	3/8/2022	9097-01-INC-73	6002135	25.39	Pound	Dry Ton	56700	7.20	RI-PR-00INC-0-NETC-
534743	759097 PROV SOILS-FIELDS POINT	2097	01	FIELDS POINT WWTF	CAK	3/9/2022	9097-01-INC-73	6002139	26.57	Pound	Dry Ton	60520	8.04	RI-PR-00INC-0-NETC-
534296	759097 PROV SOILS-FIELDS POINT	2000	53	FIELDS POINT WWTF	CAK	3/9/2022	9097-01-INC-73	6002137	26.57	pund	Dry Ton	4180U	7 81	RI-PR-00INC-0-NETC-
534297	759097 PROV SOILS-FIELDS POINT 760007 PPOV SOILS-FIELDS POINT	19097	5 5	FIELDS POINT WW IF	CAK	3/10/2022	9097-01-INC-73	6002140	25.74	Pound	Dry Ton	61120	7.87	RI-PR-00INC-0-NETC-
534745	PROV SOILS-FIFLDS	2606	6	FIELDS POINT WWTF	CAK	3/10/2022	9097-01-INC-73	6002141	25.74	Pound	Dry Ton.	57940	7.46	RI-PR-00INC-0-NETC-
534746	PROV SOILS-FIELDS	9097	01	FIELDS POINT WWTF	CAK	3/10/2022	9097-01-INC-73	6002142	25.74	Pound	Dry Ton	59180	7.62	RI-PR-00INC-0-NETC-
534747	759097 PROV SOILS-FIELDS POINT	2007	01	FIELDS POINT WWTF	CAK	3/11/2022	9097-01-INC-73	6002143	27.19	Pound	Dry Ton	61680	8.39	RI-PR-00INC-0-NETC-
539219	759097 PROV SOILS-FIELDS POINT	2007	01		CAK	3/11/2022	9097-01-INC-73	6002145	27.19	pund	Dry Ton	52360 51280	6 97	RI-PR-00INC-0-NETC- RI-PR-00INC-0-NETC-
5347413	759097 PROV SOILS-FIELDS POINT	1909	5 6	FIELDS POINT WW IF	CAN	2202/11/6	0007 01 INU 72	6002144	26.77	Dound	Dry Ton	575RD	7 71	RI-PR-00INC-0-NETC-
539252	759097 PROV SOILS-FIELUS POINT 750007 PPOV SOILS EIELUS POINT	1808	5 6	FIELDS POINT WW IF	CAK	3/12/2022	9097-01-INC-73	6002147	26.77	Pound	Dry Ton	56428	7.55	RI-PR-00INC-0-NETC-
534751	759097 PROV SOILS-FIELDS POINT	2606	6		CAK	3/13/2022	9097-01-INC-73	6002149	28.06	Pound	Dry Ton	39640	5,56	RI-PR-00INC-0-NETC-
584752	759097 PROV SOILS-FIELDS POINT	2007	01	FIELDS POINT WWTF	CAK	3/13/2022	9097-01-INC-73	6002150	28.06	Pound	Dry Ton	66620	9.35	RI-PR-00INC-0-NETC-
584750	759097 PROV SOILS-FIELDS POINT	2000	6 2	FIELDS POINT WWTF	CAK	3/13/2022	9097-01-INC-73	6002148 6002151	28.06	bund	Dry Ton	44580 62840	6.26 9.19	RI-PR-00INC-0-NETC-
536714	759097 PROV SOILS-FIELDS POINT 759097 PROV SOILS-FIELDS POINT	7606 9097	10	FIELDS POINT WW IF	CAK	3/14/2022	9097-01-INC-73	6002154	29.24	Pound	Dry Ton	61800	9.04	RI-PR-00INC-0-NETC-
536716	759097 PROV SOILS-FIELDS POINT	1606	6	FIELDS POINT WWTF	CAK	3/14/2022	9097-01-INC-73	6002153	29.24	Pound	Dry Ton	54440	7.96	RI-PR-00INC-0-NETC-

506286 750007 BROV SOIL S-FIFLDS POINT 9097		01 FIELDS POINT WWTF	CAK	3/28/2022	9097-01-INC-73	6012203	27.5	Pound Dry Ton	62860	8.64	RI-PR-00INC-0-NETC-
		H FIELDS POINT WWTF	CAK	3/29/2022	9097-01-INC-73	6012206	26.93	Pound Dry Ton	56520	7.61	RI-PR-00INC-0-NETC-
- 12	97 0	H FIELDS POINT WWTF	CAK	3/29/2022	9097-01-INC-73	6012205	26.93	Pound Dry Ton	61120	8.23	RI-PR-00INC-0-NETC-
	97 0	1 FIELDS POINT WWTF	CAK	3/30/2022	9097-01-INC-73	6012208	25.41	Pound Dry Ton	56740	7.21	RI-PR-00INC-0-NETC-
	97 0	11 FIELDS POINT WWTF	CAK	3/30/2022	9097-01-INC-73	6012209	25.41	Pound Dry Ton	46180	5.87	RI-PR-00INC-0-NETC-
	97 0	11 FIELDS POINT WWTF	CAK	3/30/2022	9097-01-INC-73	6012211	25.41		65640	8.34	RI-PR-00INC-0-NETC-
596295 759097 PROV SOILS-FIELDS POINT 9097	97 0	11 FIELDS POINT WWTF	CAK	3/30/2022	9097-01-INC-73	6012207	25.41	Pound Dry Ton	63140	8.02	RI-PR-00INC-0-NETC-
596298 759097 PROV SOILS-FIELDS POINT 9097	97 0	11 FIELDS POINT WWTF	CAK	3/30/2022	9097-01-INC-73	6012210	25.41	Pound Dry Ton	48920	6.22	RI-PR-00INC-0-NETC-
600083 759097 PROV SOILS-FIELDS POINT 9097	97 0	11 FIELDS POINT WWTF	CAK	3/31/2022	9097-01-INC-73	6012212	25.2		60660	7.64	RI-PR-00INC-0-NETC-
	97 0	11 FIELDS POINT WWTF	CAK	3/31/2022	9097-01-INC-73	6012215	25.2	Pound Dry Ton	63940	8.06	RI-PR-00INC-0-NETC-
	97 0	1 FIELDS POINT WWTF	CAK	3/31/2022	9097-01-INC-73	6012214	25.2	Pound Dry Ton	58020	7.31	RI-PR-00INC-0-NETC-
	97 0	11 FIELDS POINT WWTF	CAK	3/31/2022	9097-01-INC-73	6012213	25.2	Pound Dry Ton	64660	8,15	RI-PR-00INC-0-NETC-
107 CAKE LOADS - WOONSOCKET - TOTALS:	TALS:								6199128	821.66	
107 CAKE LOADS TOTAL					% SOLI	% SOLIDS AVG:	26.52				
588082 759097 PROV SOILS-FIELDS POINT 9097 1 SCUM LOAD - WOONSOCKET - TOTALS:		01 FIELDS POINT WWTF	LIQ	3/18/2022	3/18/2022 9097-01-INC-SCUM	109	56.2	Gallon Dry Ton	4500 4500	10.55 10.55	RI-PR-00INC-0-NETC-



435 Williams Ct, Suite 100 Baltimore, MD 21220

# INVOICE

Customer	Date	Doc No.
70-NBC110	5/10/2022	29769

Attn: A/P D One Service Providence I	Road RI 02905		231799		E-MAILEI	<b>D</b> }	
Terms	Due Date	PO	#	Project			
Net 30	6/9/2022	3737	93 (APRIL 2022)	008365 750000 PRC	OV SOIL-BUC	KLIN POINT	
Plant	Qu	antity	Description		UOM	Rate	Amount
BUCKLIN PO	INT WWTP	205.98	WOONSOCKET CAKE	DISPOSAL	Dry Ton	533.65	109,921.23

Invoice Total	\$109,921.23

53480 H7

Please note new remittance info below:

Remit To Synagro Technologies, Inc PO BOX 1367 Albany, NY 12201-1367



Finance Charges will be applied to Past Due Invoices, For more information please contact Tonya Hoffman at 410-537-6154 or email at thoffman@synagro.com.

Account Statement								
Current	1-30	Days	31-60	Days	61-90 Days	Over 90	Days	Acct Balance
109,921.23		0.0	00	0.00	0.0	)	0.00	\$109,921.23

NBC - BUCKLIN POINT PROJ: 750000			AP	APRIL 2022 LOAD REPORT					CUST #: INV #:	70-NBC110 29769
Internal ID Project RM	RMS#	Plant Name	Tvpe	Uate Loaded Billing Item Code Ticket#	% Solid Actual	I NOW	(Billing)	Net Weight	Builing	Where Applied
16 750000 PROV SOIL-BUCKLIN POINT	2606	BUCKL	CAK	2 9097-02-INC-73 (	21.9	Pcund	Dry Ton	59880	6.56	RI-PR-00INC-0-NETC-
750000 PROV SOIL-BUCKLIN POINT	2097	02 BUCKLIN POINT WWTF	CAK	4/2/2022 9097-02-INC-73 6002349	22.02	Pcund	Dry Ton	56080	6.17	RI-PR-00INC-0-NETC-
750000 PROV SOIL-BUCKLIN POINT	7007		CAK	4/3/2022 9097-02-INC-73 6002350	22.74	Pcund	Dry Ton	63160	7.18	RI-PR-00INC-0-NETC-
750000 PROV SOIL-BUCKLIN POINT	7007	02 BUCKLIN POINT WWTF	CAK	4/4/2022 9097-02-INC-73 6002352	22.91	Pound	Dry Ton	58000	6.64	RI-PR-00INC-0-NETC-
750000 PROV SOIL-BUCKLIN POINT	2606	02 BUCKLIN POINT WWTF	CAK	4/5/2022 9097-02-INC-73 6002354	22.3	Pcund	Dry Ton	60480	6.74	RI-PR-00INC-0-NETC-
750000 PROV SOIL-BUCKLIN POINT	7606	02 BUCKLIN POINT WWTF	CAK	4/5/2022 9097-02-INC-73 6002353	22.3	Pound	Dry Ton	65180	7.27	RI-PR-00INC-0-NETC-
	1606	02 BUCKLIN POINT WWTF	CAK	4/6/2022 9097-02-INC-73 6002355	22.25	Pcund	Dry Ton	60760	6.76	RI-PR-00INC-0-NETC-
750000 PROV SOIL-BUCKLIN POINT	79097	02 BUCKLIN POINT WWTF	CAK	4/7/2022 9097-02-INC-73 6002356	22.54	Pcund	Dry Ton	55060	6.21	RI-PR-00INC-0-NETC-
603156 750000 PROV SOIL-BUCKLIN POINT 900	2007	02 BUCKLIN POINT WWTF	CAK	4/8/2022 9097-02-INC-73 6002357	22.35	Pound	Dry Ton	49480	5.53	RI-PR-00INC-0-NETC-
750000 PROV SOIL-BUCKLIN POINT	2097	02 BUCKLIN POINT WWTF	CAK	4/8/2022 9097-02-INC-73 6002358	22.35	Pcund	Dry Ton	56700	6.34	RI-PR-00INC-0-NETC-
	2007	02 BUCKLIN POINT WWTF	CAK	4/9/2022 9097-02-INC-73 6002359	22.67	Pcund	Dry Ton	63980	7.25	RI-PR-00INC-0-NETC-
604416 750000 PROV SOIL-BUCKLIN POINT 909	2007	02 BUCKLIN POINT WWTF	CAK	4/10/2022 9097-02-INC-73 6002360	21.99	Pcund	Dry Ton	65160	7.16	RI-PR-00INC-0-NETC-
750000 PROV SOIL-BUCKLIN POINT	2007	02 BUCKLIN POINT WWTF	CAK	4/11/2022 9097-02-INC-73 6002361	22.4	Pcund	Dry Ton	66660	7.47	RI-PR-00INC-0-NETC-
606824 750000 PROV SOIL-BUCKLIN POINT 90	2007	02 BUCKLIN POINT WWTF	CAK	4/12/2022 9097-02-INC-73 6002362	22.55	Pcund	Dry Ton	66480	7.50	RI-PR-00INC-0-NETC-
606830 750000 PROV SOIL-BUCKLIN POINT 90	2606	02 BUCKLIN POINT WWTF	CAK	4/13/2022 9097-02-INC-73 6002363	22.99	Pcund	Dry Ton	55320	6.36	RI-PR-00INC-0-NETC-
	2007	02 BUCKLIN POINT WWTF	CAK	4/14/2022 9097-02-INC-73 6002364	23.48	Pcund	Dry Ton	64100	7.53	RI-PR-00INC-0-NETC-
	1606	02 BUCKLIN POINT WWTF	CAK	4/15/2022 9097-02-INC-73 6002365	22.47	Pound	Dry Ton	69320	7.79	RI-PR-00INC-0-NETC-
606835 750000 PROV SOIL-BUCKLIN POINT 90	1606	02 BUCKLIN POINT WWTF	CAK	4/16/2022 9097-02-INC-73 6002366	23.52	Pound	Dry Ton	66380	7.81	RI-PR-00INC-0-NETC-
	2097	02 BUCKLIN POINT WWTF	CAK	9097-02-INC-73 (	22.79	Pcund	Dry Ton	61660	7.03	RI-PR-00INC-0-NETC-
612979 750000 PROV SOIL-BUCKLIN POINT 90	2007	02 BUCKLIN POINT WWTF	CAK	4/19/2022 9097-02-INC-73 6002368	22.17	Pound	Dry Ton	63340	7.02	RI-PR-00INC-0-NETC-
612980 750000 PROV SOIL-BUCKLIN POINT 909	2097	02 BUCKLIN POINT WWTF	CAK	4/20/2022 9097-02-INC-73 6002369	22.84	Pound	Dry Ton	58200	6.65	RI-PR-00INC-0-NETC-
612981 750000 PROV SOIL-BUCKLIN POINT 90	2606	02 BUCKLIN POINT WWTF	CAK	4/21/2022 9097-02-INC-73 6002370	23.07	Pound	Dry Ton	58480	6.75	RI-PR-00INC-0-NETC-
612983 750000 PROV SOIL-BUCKLIN POINT 909	79097	02 BUCKLIN POINT WWTF	CAK	4/22/2022 9097-02-INC-73 6002371	22.51	Pound	Dry Ton	64420	7.25	RI-PR-00INC-0-NETC-
615520 750000 PROV SOIL-BUCKLIN POINT 909	2606		CAK	9097-02-INC-73	21.79	Pound	Dry Ton	52900	5.76	RI-PR-00INC-0-NETC-
615523 750000 PROV SOIL-BUCKLIN POINT 909	79097	02 BUCKLIN POINT WWTF	CAK	4/25/2022 9097-02-INC-73 6002373	21.93	Pound	Dry Ton	60860	6.67	RI-PR-00INC-0-NETC-
620131 750000 PROV SOIL-BUCKLIN POINT 909	7606	02 BUCKLIN POINT WWTF	CAK	4/26/2022 9097-02-INC-73 6002374	21.84	Pound	Dry Ton	62300	6.80	RI-PR-00INC-0-NETC-
750000 PROV SOIL-BUCKLIN POINT	2007	02 BUCKLIN POINT WWTF	CAK	4/27/2022 9097-02-INC-73 6002375	21.52	Pound	Dry Ton	63100	6.79	RI-PR-00INC-0-NETC-
620136 750000 PROV SOIL-BUCKLIN POINT 90	2606	-	CAK	4/28/2022 9097-02-INC-73 6002376	21.97	Pound	Dry Ton	65640	7.21	RI-PR-00INC-0-NETC-
620137 750000 PROV SOIL-BUCKLIN POINT 909	2007	02 BUCKLIN POINT WWTF	CAK	4/29/2022 9097-02-INC-73 6002377	22.11	Pound	Dry Ton	61960	6.85	RI-PR-00INC-0-NETC-
620138 750000 PROV SOIL-BUCKLIN POINT 90	79097	02 BUCKLIN POINT WWTF	CAK	4/30/2022 9097-02-INC-73 6002378	22.54	Pound	Dry Ton	61660	6.95	RI-PR-00INC-0-NETC-
30 LOADS TOTAL								1836700	205.98	
30 LOADS TOTAL				% SOLIDS AVG:	22 43					
				The second					and the second division of the second divisio	



435 Williams Ct, Suite 100 Baltimore, MD 21220

### INVOICE

Customer	Date	Doc No.
70-NBC110	5/11/2022	29773

Bill To Narragansett Attn: A/P De One Service I Providence R	Road	1. N. 1. 1. 1. 1. 1. 1. 1. 1. 1. 1. 1. 1. 1.		Grw	: 431	1/22 774	
Terms	Due Date	PO	#	Project			
Net 30	6/10/2022	3731	21 (APRIL 2022)	008364 759097 PR	OV SOILS-FIEI	DS POINT	
Plant	Qua	ntity	Description		UOM	Rate	Amount
FIELDS POINT	WWTP	742.22	FEILDS POINT - DISPOS.	AL - WOONSOCKET	Dry Ton	533.65	396,085.70
FIELDS POINT	WWTP	25.22	FEILDS POINT - SCUM -	WOONSOCKET	Dry Ton	533.65	13,458.65

22 ARI

Invoice Total	\$409,544.35

#### Please note new remittance info below:

Remit To
Synagro Technologies, Inc PO BOX 1367 Albany, NY 12201-1367

P	P/		D	_
A	May	31	2022	A
D BY:				b

Finance Charges will be applied to Past Due Invoices, For more information please contact Tonya Hoffman at 410-537-6154 or email

Account Statement						
Current	1-30 Days		31-60 Days	61-90 Days	Over 90 Days	Acct Balance
519,465.58		0.00	0.00	0.00	0.00	\$519,465.58

NBC - FIELDS POINT PROJ: 759097						APRIL 203	APRIL 2022 LOAD REPORT	ORT				0	CUST #: INV #:	70-NBC110 29773
Internal Internal		PHON	Diane	Diant Mama	Sludge	Date	Dilling Ham Code	Tickett	% Solid Actual	licket IIOM	NOM	Not Walnut	Billing	Where Annlied
600089 759097 PROV SOILS-FIELDS POINT		#CIMA	10	FIELDS POINT WWTF	CAK	4/1/2022	9097-01-INC-73	6012216	27.07	Pound	Dry Ton	63320	8.57	RI-PR-00INC-0-NETC-
		79097		FIELDS POINT WWTF	CAK	4/1/2022	9097-01-INC-73	6012218	27.07	Pound	Dry Ton	61720	8.35	RI-PR-00INC-0-NETC-
		2097		FIELDS POINT WWTF	CAK	4/1/2022	9097-01-INC-73	6012219	27.07	Pound	Dry Ton	63920	8.65	RI-PR-00INC-0-NETC-
	POINT	79097		FIELDS POINT WWTF	CAK	4/1/2022	9097-01-INC-73	6012217	27.07	Pound	Dry Ton	58960	7.98	RI-PR-00INC-0-NETC-
1. S.	POINT	1606	5 6	FIELDS POINT WW IF	CAR	4/2/2022	909/-01-INC-73	6012222	31.7	Pound	Dry Ton	01040	0 03	RI-PR-DUINC-D-NETC-
601922 759097 PROV SOILS-FIELDS POINT 601921 759097 PROV SOII S-FIELDS POINT		1606		FIELDS POINT WW IF	CAK	4/2/2022	9097-01-INC-73	6012220	31.7	Pound	Drv Ton	58640	9.29	RI-PR-00INC-0-NETC-
		1606		FIELDS POINT WWTF	CAK	4/3/2022	9097-01-INC-73	6012223	30.06	Pound	Dry Ton	66540	10.00	RI-PR-00INC-0-NETC-
		2606	_	FIELDS POINT WWTF	CAK	4/3/2022	9097-01-INC-73	6012224	30.06	Pound	Dry Ton	58160	8.74	RI-PR-00INC-0-NETC-
		7606		FIELDS POINT WWTF	CAK	4/3/2022	9097-01-INC-73	6012225	30.06	Pound	Dry Ton	53540	8.05	RI-PR-00INC-0-NETC-
502306 759097 PROV SOILS-FIELDS POINT		2097		FIELDS POINT WWTF	CAK	4/4/2022	9097-01-INC-73	6012226	26.73	Pound	Dry Ton	59580	7.96	RI-PR-00INC-0-NETC-
		2007	01	FIELDS POINT WWTF	CAK	4/4/2022	9097-01-INC-73	6012229	26.73	Pound	Dry Ton	62280	8.32	RI-PR-00INC-0-NETC-
		2097		FIELDS POINT WWTF	CAK	4/4/2022	9097-01-INC-73	6012230	26.73	Pound	Dry Ton	58160	7.77	RI-PR-00INC-0-NETC-
		2007		FIELDS POINT WWTF	CAK	4/4/2022	9097-01-INC-73	6012228	26.73	Pound	Dry Ton	57380	7.67	RI-PR-00INC-0-NETC-
		9097		FIELDS POINT WWTF	CAK	4/4/2022	909/-01-INC-/3	6012227	20.73	Pound	Dry 100	02800	0.40	KI-PR-UUINC-U-NETC
003109 / 5909/ PROV SOILS-FIELUS 602321 759007 PROV SOILS-FIELUS	POINT	2007	5 5	FIELDS POINT WW IF	CAK	4/5/2022	9097-01-INC-73	6012233	25.64	Pound	Drv Ton	65000	8.33	RI-PR-00INC-0-NETC-
	POINT	1000		FIELDS POINT WWTF	CAK	4/5/2022	9097-01-INC-73	6012234	25.64	Pound	Dry Ton	62300	7.99	RI-PR-00INC-0-NETC-
	POINT	2007		FIELDS POINT WWTF	CAK	4/5/2022	9097-01-INC-73	6012231	25,64	Pound	Dry Ton	60980	7.82	RI-PR-00INC-0-NETC-
		9097		FIELDS POINT WWTF	CAK	4/5/2022	9097-01-INC-73	6012232	25.64	Pound	Dry Ton	58820	7.54	RI-PR-00INC-0-NETC-
		9097		FIELDS POINT WWTF	CAK	4/6/2022	9097-01-INC-73	6012236	26.98	Pound	Dry Ton	68020	9.18	RI-PR-00INC-0-NETC-
		2097		FIELDS POINT WWTF	CAK	4/6/2022	9097-01-INC-73	6012237	26.98	Pound	Dry Ton	52420	7.07	RI-PR-00INC-0-NETC-
		2606		FIELDS POINT WWTF	CAK	4/6/2022	9097-01-INC-73	6012238	26.98	Pound	Ury Ton	63840	10.0	AI-PR-UUINC-U-NETC-
		7000		FIELDS POINT WWTF	CAK	4/7/2022	9097-01-INC-73	6012241	27.69	Pound	Dry Ton	5624U	6/./	AL-PR-UDINC-U-NETC
503162 (5909/ PKOV SOILS-FIELDS POINT 203463 750007 PDOV SOILS-FIELDS POINT		1606	5 6	FIELDS POINT WW IF	CAK	22021114	9097-01-INC-73	6012240	27.69	Pound	Dry Ton	60460	8.37	RI-PR-DDINC-D-NETC-
		1606		FIELDS POINT WWTF	CAK	4/8/2022	9097-01-INC-73	6012243	28.95	Pound	Drv Ton	54700		RI-PR-00INC-0-NETC-
		2606		FIELDS POINT WWTF	CAK	4/8/2022	9097-01-INC-73	6012242	28.95	Pound	Dry Ton	63900	_	RI-PR-00INC-0-NETC-
		2097		FIELDS POINT WWTF	CAK	4/9/2022	9097-01-INC-73	6012244	29.83		Dry Ton	54320		RI-PR-00INC-0-NETC-
		2007	_	FIELDS POINT WWTF	CAK	4/9/2022	9097-01-INC-73	6012245	29.83		Dry Ton	56600		RI-PR-00INC-0-NETC-
		2097		FIELDS POINT WWTF	CAK	4/10/2022	9097-01-INC-73	6012247	29.99		Dry Ton	45760		RI-PR-00INC-0-NETC-
		1606		FIELDS POINT WW IF	CAK	4/10/2022	809/-01-INC-73	012240	66.62	Pound	Div Ton	02/10U	7 35	AL-PR-DOINC-U-NETC-
305102 739097 PROV SOILS-FIELDS POINT		1606	5 6	FIELDS POINT WW IF	CAK	4/11/2022	9097-01-INC-73	6012249	28.04	Pound	Dry Ton	58280		RI-PR-00INC-0-NETC-
		2097		FIELDS POINT WWTF	CAK	4/12/2022	9097-01-INC-73	6012253	26.89	Pound	Dry Ton	61920	_	RI-PR-00INC-0-NETC-
		2007		FIELDS POINT WWTF	CAK	4/12/2022	9097-01-INC-73	6012250	26.89		Dry Ton	56340	7.58	RI-PR-00INC-0-NETC-
		2007	_	FIELDS POINT WWTF	CAK	4/12/2022	9097-01-INC-73	6012252	26.89		Dry Ton	58980		RI-PR-00INC-0-NETC-
		2097		FIELDS POINT WWTF	CAK	4/12/2022	9097-01-INC-73	6012251	26.89		Dry Ton	64560	8,68	RI-PR-00INC-0-NETC-
		1606		FIELDS POINT WWIT	CAK	4/13/2022	9097-01-INC-73	9012254	1.07			03100		AI-PR-UUINC-U-INETC
606840 759097 PKOV SOILS-FIELUS POINT 206407 760007 DDOV SOILS FIELDS POINT		9097 ana7	5 6	FIELDS POINT WW IF	CAK	4/13/2022	9097-01-INC-73	60122556 6012256	25.7	Pound	Drv Ton	04300 61660		RI-PR-00INC-0-NETC-
		7606		FIELDS POINT WWTF	CAK	4/14/2022	9097-01-INC-73	6012259	26.61		Dry Ton	56840		RI-PR-00INC-0-NETC-
		7606	_	FIELDS POINT WWTF	CAK	4/14/2022	9097-01-INC-73	6012258	26.61		Dry Ton	59500	7.92	RI-PR-00INC-0-NETC-
506850 759097 PROV SOILS-FIELDS POINT		79097	10	FIELDS POINT WWTF	CAK	4/14/2022	9097-01-INC-73	6012261 en12260	26.61 26.61	Pound	Dry Ton	36800 60140		RI-PR-00INC-0-NETC- RI-PR-00INC-0-NETC-
		1600				41 1412022	21-01-10-1000	0012200	10.02		121 KIO	21100		

RI-PR-00INC-0-NETC- RI-PR-00INC-0-NETC-	RI-PR-00INC-0-NETC- RI-PR-00INC-0-NETC- RI-PR-00INC-0-NETC- RI-PR-00INC-0-NETC- RI-PR-00INC-0-NETC- RI-PR-00INC-0-NETC- RI-PR-00INC-0-NETC- RI-PR-00INC-0-NETC- RI-PR-00INC-0-NETC-	RI-PR-00INC-0-NETC- RI-PR-	RI-PR-00INC-0-NETC- RI-PR-00INC-0-NETC-
7.52 7.15 7.15 7.15 7.16 7.55 7.55 7.55 7.55 8.49 8.49 8.36 8.36 8.36 8.36 8.36 8.36 8.71 8.75 8.71 8.75 8.71 8.76 8.71 8.74 8.74 8.74 8.74 8.74 8.74 8.74 8.74	7.88 8.23 8.26 8.26 8.36 7.12 8.14 6.21 4.78 7.14 7.14	7.95 5.58 6.94 7.76 7.44 7.44 7.45 8.13 8.13 7.94 7.47 7.47 7.47 7.47 7.47 7.47 7.47	7.96
56500 54260 60220 53560 53560 53583 59880 58320 56980 56100 56080 56080 56080 56080 56080 56080 56080 56080 56080 58960 58960 58960 58960 583800 583800 583800 583800 583800 58380000000000	58160 60720 60720 66340 66340 66520 64660 64660 332200 332200 57720	57600 67160 61620 61620 61960 59100 61380 64380 64380 64380 637520 62260 60800 677520 677220 677200 677220 677200 677220 6772000 677200 677200 677200 677200 677200 677200 677200 677200 677200 6772000 67720000000000	61480 60340
Dry Ton Dry Ton	Dry Ton Dry Ton Dry Ton Dry Ton Dry Ton Dry Ton Dry Ton Dry Ton	Dry Ten Dry Ten	Dry Ton Dry Ton
Pound Pound Pound Pound Pound Pound Pound Pound Pound Pound Pound Pound Pound Pound	Pound Pound Pound Pound Pound Pound Pound Pound Pound	Pound Pound Pound Pound Pound Pound Pound Pound Pound Pound Pound Pound Pound	Pound
26.61 26.61 26.34 26.34 24.55 22.528 26.93 26.93 26.93 26.93 26.93 26.93 26.93 27.57 27.57 27.57 27.57 27.57 27.57 27.57 27.57	27.11 27.11 27.11 25.19 25.19 25.19 25.01 25.01 25.01 25.01 25.01	27.59 22.34 25.19 25.19 25.19 25.13 25.11 25.11 25.11 25.83 25.83 25.83 25.54 25.54	25.54 26.39
6012257 6012263 6012263 6012266 6012266 6012266 6012266 6012266 6012277 6012277 6012277 6012277 6012277 6012277 6012277 6012277 6012277 6012277	6012281 6012278 6012282 6012284 6012285 6012286 6012288 6012288 6012288	6012289 6012291 6012291 6012293 6012293 6012295 6012295 6012295 6012295 6012296 6012290 6012200 6012300 6012300 6012300 6012300 6012300 6012300 6012300 6012300 6012300	6012309 6012310
9097-01-INC-73 9097-01-INC-73 9097-01-INC-73 9097-01-INC-73 9097-01-INC-73 9097-01-INC-73 9097-01-INC-73 9097-01-INC-73 9097-01-INC-73 9097-01-INC-73 9097-01-INC-73 9097-01-INC-73 9097-01-INC-73 9097-01-INC-73 9097-01-INC-73 9097-01-INC-73 9097-01-INC-73 9097-01-INC-73	9097-01-INC-73 9097-01-INC-73 9097-01-INC-73 9097-01-INC-73 9097-01-INC-73 9097-01-INC-73 9097-01-INC-73 9097-01-INC-73 9097-01-INC-73	9097-01-INC-73 9097-01-INC-73 9097-01-INC-73 9097-01-INC-73 9097-01-INC-73 9097-01-INC-73 9097-01-INC-73 9097-01-INC-73 9097-01-INC-73 9097-01-INC-73 9097-01-INC-73 9097-01-INC-73 9097-01-INC-73 9097-01-INC-73 9097-01-INC-73 9097-01-INC-73 9097-01-INC-73 9097-01-INC-73	9097-01-INC-73 9097-01-INC-73
4/14/2022 4/15/2022 4/15/2022 4/15/2022 4/16/2022 4/17/2022 4/17/2022 4/18/2022 4/18/2022 4/19/2022 4/19/2022 4/19/2022 4/19/2022 4/19/2022 4/19/2022 4/19/2022 4/19/2022	4/20/2022 4/20/2022 4/20/2022 4/21/2022 4/21/2022 4/21/2022 4/22/2022 4/22/2022 4/22/2022	4/23/2022 4/24/2022 4/25/2022 4/25/2022 4/25/2022 4/25/2022 4/26/2022 4/26/2022 4/27/2022 4/27/2022 4/28/2022 4/28/2022 4/28/2022 4/28/2022 4/28/2022 4/28/2022 4/29/2022 4/29/2022	4/29/2022 4/30/2022
	CAK CAK CAK CAK CAK CAK CAK CAK CAK	CAK CAK CAK CAK CAK CAK CAK CAK CAK CAK	CAK
FIELDS POINT WWTF FIELDS POINT WWTF	FIELDS POINT WWTF FIELDS POINT WWTF	FIELDS POINT WWTF FIELDS POINT WWTF	FIELDS POINT WWTF
			70 01 77 01
POINT 9097 POINT 9097	POINT 9097 POINT 9097 POINT 9097 POINT 9097 POINT 9097 POINT 9097 POINT 9097 POINT 9097 POINT 9097 POINT 9097	POINT 9097 POINT 9097	
<ul> <li>606841 759097 PROV SOILS-FIELDS POINT</li> <li>606852 759097 PROV SOILS-FIELDS POINT</li> <li>606851 759097 PROV SOILS-FIELDS POINT</li> <li>606855 759097 PROV SOILS-FIELDS POINT</li> <li>606856 759097 PROV SOILS-FIELDS POINT</li> <li>606866 759097 PROV SOILS-FIELDS POINT</li> <li>6068713 759097 PROV SOILS-FIELDS POINT</li> <li>608714 759097 PROV SOILS-FIELDS POINT</li> <li>608714 759097 PROV SOILS-FIELDS POINT</li> <li>608717 759097 PROV SOILS-FIELDS POINT</li> <li>608716 759097 PROV SOILS-FIELDS POINT</li> </ul>	759097 PROV SOILS-FIELDS 759097 PROV SOILS-FIELDS	613002 759097 PROV SOILS-FIELDS P 613015 759097 PROV SOILS-FIELDS P 613004 759097 PROV SOILS-FIELDS P 615525 759097 PROV SOILS-FIELDS P 615524 759097 PROV SOILS-FIELDS P 615528 759097 PROV SOILS-FIELDS P 615528 759097 PROV SOILS-FIELDS P 615528 759097 PROV SOILS-FIELDS P 620141 759097 PROV SOILS-FIELDS P 620143 759097 PROV SOILS-FIELDS P 620144 759097 PROV SOILS-FIELDS P	620150 759097 PROV SOILS-FIELDS POINT 620153 759097 PROV SOILS-FIELDS POINT

5,573,820.0 742.22	on 4500 12.89 RI-PR-00INC-0-NETC- on 4500 12.33 RI-PR-00INC-0-NETC- 9000 25.22	
10.00	26.68 68.71 Gallon Dry Ton 65.69 Gallon Dry Ton	67.2
	% SOLIDS AVG:         26.68           4/8/2022         9097-01-INC-SCUM         110         68.71           4/22/2022         9097-01-INC-SCUM         111         65.69	% SOLIDS AVG:
95 CAKE LOADS - WOONSOCKET - TOTALS:	95 CAKE LOADS TOTAL 603182 759097 PROV SOILS-FIELDS POINT 9097 01 FIELDS POINT WWTF LIQ 612442 759097 PROV SOILS-FIELDS POINT 9097 01 FIELDS POINT WWTF LIQ 2 SCUM LOADS - WOONSOCKET - TOTALS:	2 SCUM LOADS TOTAL



435 Williams Ct, Suite 100 Baltimore, MD 21220

# INVOICE

Customer	Date	Doc No.
70-NBC110	6/9/2022	30469

Bill To Narragansett Bay Attn: A/P Depar One Service Roa Providence RI 02	tment d	20#2 21113	373793 # 631910			E-MA	022	
Terms	Due Date	PO ;	#	Project				
Net 30	7/9/2022	37379	93 (MAY 2022)	008365 7	50000 PROV	SOIL-BUCK	KLIN POINT	
Plant BUCKLIN POINT V	the second se	antity 142.84	Description WOONSOCKET CAKE I	DISPOSAL		UOM Dry Ton	Rate 533.65	Amount 76,226.57

Invoice Total	\$76,226.57

47 53480

Please note new remittance info below:

Remit To Synagro Technologies, Inc PO BOX 1367 Albany, NY 12201-1367



Finance Charges will be applied to Past Due Invoices, For more information please contact Tonya Hoffman at 410-537-6154 or email

Account Statement						
Current	1-30 Days	in the second	31-60 Days	61-90 Days	Over 90 Days	Acct Balance
76,226.57		0.00	0.00	0.00	0.00	\$76,226.57

NBC - BUCKLIN POINT PROJ: 750000				MA	MAY LOAD REPORT	RT				0	CUST #: INV #:	70-NBC110 30469
iai Deviced	ID #SMO	Diant Diant Nama	Sludge Tvna	Date	Billing Item Code	Ticket#	% Solid Actual	LICKet	(Billing)	Net Weight	Billing Quantity	Where Applied
		BLICKI		5/1/2022	9097-02-INC-73	6002379	21.79	Pound	Dry Ton	56620	6.17 F	RI-PR-00INC-0-NETC-
	0 2606	2 BUCKLIN POINT WWTF		5/2/2022	9097-02-INC-73	6002380	22.59	Pound	Dry Ton	61920	6.99 F	RI-PR-00INC-0-NETC-
		02 BUCKLIN POINT WWTF	0	5/3/2022	9097-02-INC-73	6002381	22.33	Pound	Dry Ton	59360		RI-PR-00INC-0-NETC-
750000 PROV SOIL-BUCKLIN POINT				5/4/2022	9097-02-INC-73	6002382	21.73	Pound	Dry Ton	61680	_	RI-PR-00INC-0-NETC-
750000 PROV SOIL-BUCKLIN POINT			0	5/5/2022	9097-02-INC-73	6002383	22.34	Pound	Dry Ton	58400	_	RI-PR-00INC-0-NETC-
750000 PROV SOIL-BUCKLIN POINT	142		0	5/6/2022	9097-02-INC-73	6002384	22.85	Pound	Dry Ton	33000	-	RI-PR-00INC-0-NETC-
750000 PROV SOIL-BUCKLIN POINT			0	5/7/2022	9097-02-INC-73	6002385	22.67	Pound	Dry Ton	53760	-	RI-PR-00INC-0-NETC-
			0	5/9/2022	9097-02-INC-73	6002386	22.25	Pound	Dry Ton	45040		RI-PR-00INC-0-NETC-
			0	5/10/2022	9097-02-INC-73	6002387	22.24	Pound	Dry Ton	44020		RI-PR-00INC-0-NETC-
		-	0	5/11/2022	9097-02-INC-73	6002388	22.05	Pound	Dry Ton	50080	5.52 F	RI-PR-00INC-0-NETC-
			0	5/12/2022	9097-02-INC-73	6002389	22.35	Pound	Dry Ton	63280		RI-PR-00INC-0-NETC-
			0	5/13/2022	9097-02-INC-73	6002390	21.81	Pound	Dry Ton	54540	5.95 F	RI-PR-00INC-0-NETC-
			0	5/14/2022	9097-02-INC-73	6002391	21.93	Pound	Dry Ton	47900		RI-PR-00INC-0-NETC-
750000 PROV SOIL-BUCKLIN POINT		02 BUCKLIN POINT WWTF	CAK	5/16/2022	9097-02-INC-73	6002392	21.99	Pound	Dry Ton	63340		RI-PR-00INC-0-NETC-
750000 PROV SOIL-BUCKLIN POINT		_	0	5/17/2022	9097-02-INC-73	6002393	22.48	Pound	Dry Ton	55500		RI-PR-00INC-0-NETC-
750000 PROV SOIL-BUCKLIN POINT		02 BUCKLIN POINT WWTF	0	5/20/2022	9097-02-INC-73	6002394	21.63	Pound	Dry Ton	54680		RI-PR-00INC-0-NETC-
750000 PROV SOIL-BUCKLIN POINT			0	5/21/2022	9097-02-INC-73	6002395	22.17	Pound	Dry Ton	48520	5.38 F	RI-PR-00INC-0-NETC-
750000 PROV SOIL-BUCKLIN POINT		02 BUCKLIN POINT WWTF	CAK	5/23/2022	9097-02-INC-73	6002396	22.24	Pound	Dry Ton	50600	terior.	RI-PR-00INC-0-NETC-
		02 BUCKLIN POINT WWTF	CAK	5/24/2022	9097-02-INC-73	6002397	22.52	Pound	Dry Ton	53580	_	RI-PR-00INC-0-NETC-
750000 PROV SOIL-BUCKLIN POINT			CAK	5/25/2022	9097-02-INC-73	6002398	22.82	Pound	Dry Ton	57660		RI-PR-00INC-0-NETC-
		02 BUCKLIN POINT WWTF	CAK	5/26/2022	9097-02-INC-73	6002399	22.2	Pound	Dry Ton	56080		RI-PR-00INC-0-NETC-
750000 PROV SOIL-BUCKLIN POINT			0	5/27/2022	9097-02-INC-73	6002400	22.34	Pound	Dry Ton	46120		RI-PR-00INC-0-NETC-
750000 PROV SOIL-BLICKI IN POINT			0	5/29/2022	9097-02-INC-73	6015001	22.35	Pound	Dry Ton	59020		RI-PR-00INC-0-NETC-
750000 PROV SOIL-BUCKLIN POINT			0	5/30/2022	9097-02-INC-73 6	6013473 NO LOAD	0	Pound	Dry Ton	0		RI-PR-00INC-0-NETC-
750000 PROV SOIL-BUCKLIN POINT			0	5/31/2022	9097-02-INC-73	6015002	22.19	Pound	Dry Ton			RI-PR-00INC-0-NETC-
25 LOADS - WOONSOCKET - TOTAL										1284640	142.84	
					%	% SOLIDS AVG:	21.36					
				Statement waters where we								



435 Williams Ct, Suite 100 Baitimore, MD 21220

### INVOICE

Customer	Date	Doc No.
70-NBC110	6/9/2022	30470

Attn: A/P De One Service I Providence R	Road			Grit !!	63191	8	
Terms	Due Date	PO	#	Project			
Net 30	7/9/2022	3731	21 (MAY 2022)	008364 759097 PR	OV SOILS-FIEI	LDS POINT	
Plant	Qua	antity	Description		UOM	Rate	Amount
FIELDS POINT	WWTP	698.73	FEILDS POINT - DISPOS	AL - WOONSOCKET	Dry Ton	533.65	372,877.26
FIELDS POINT	WWTP	26.74	FEILDS POINT - SCUM -	WOONSOCKET	Dry Ton	533.65	14,269.80
	1		1				

Please note new remittance info below:

Remit To Synagro Technologies, Inc PO BOX 1367 Albany, NY 12201-1367



Finance Charges will be applied to Past Due Invoices, For more information please contact Tonya Hoffman at 410-537-6154 or email

Account Statement						
Current	1-30 D	ays	31-60 Days	61-90 Days	Over 90 Days	Acct Balance
463,373.63		0.00	0.00	0.00	0.00	\$463,373.63

NBC - FIELDS POINT PROJ: 759097					MAY 202	MAY 2022 LUAD REPURI	Y				5	INV #:	30470
index and all the second se				Sludde	Date	Party Constant of the second	C. 214215132	/e Solid	Hcket	MON		Billing	
IIIUUIIIIII ID	RMS#	Plant	Plant Name	Type	Loaded	Billing Item Code	Ticket#	Actual	MOU	(Billing)	Net Weight	Quantity	Where Applied
6233224 759097 PROV SOIL S-FIFL DS POINT	2606		FIELDS POINT WWTF	CAK	5/1/2022	9097-01-INC-73	6012311	24.56	Pound	Dry Ton	53760	6.60	RI-PR-00INC-0-NETC-
	1000		FIELDS POINT WWTF	CAK	5/1/2022	9097-01-INC-73	6012312	24.56	Pound	Dry Ton	62500	7.68	RI-PR-00INC-0-NETC-
	9097		FIELDS POINT WWTF	CAK	5/2/2022	9097-01-INC-73	6012316	26.66	Pound	Dry Ton	60660	8,09	RI-PR-00INC-0-NETC-
	9097		FIELDS POINT WWTF	CAK	5/2/2022	9097-01-INC-73	6012315	26.66	Pound	Dry Ton	56100	7.48	RI-PR-00INC-0-NETC-
	9097		FIELDS POINT WWTF	CAK	5/2/2022	9097-01-INC-73	6012314	26.66	Pound	Dry Ton	54480	7.26	RI-PR-00INC-0-NETC-
	2097		FIELDS POINT WWTF	CAK	5/2/2022	9097-01-INC-73	6012313	26.66	Pound	Dry Ton	62880	8.38	RI-PR-00INC-0-NETC-
	2007		FIELDS POINT WWTF	CAK	5/3/2022	9097-01-INC-73	6012319	27.67	Pound	Dry Ton	58640	8.11	RI-PR-00INC-0-NETC-
	2007		FIELDS POINT WWTF	CAK	5/3/2022	9097-01-INC-73	6012318	27.67	Pound	Dry Ton	65480	9.06	RI-PR-00INC-0-NETC-
759097	2007	01	FIELDS POINT WWTF	CAK	5/3/2022	9097-01-INC-73	6012317	27.67	Pound	Dry Ton	61140	8.46	RI-PR-00INC-0-NETC-
759097	2007	01	FIELDS POINT WWTF	CAK	5/4/2022	9097-01-INC-73	6012320	25.89	Pound	Dry Ton	65300	8.45	RI-PR-00INC-0-NETC-
759097 PROV SOILS-FIELDS	2007	01	FIELDS POINT WWTF	CAK	5/4/2022	9097-01-INC-73	6012322	25.89	Pound	Dry Ton	54540	7,06	RI-PR-00INC-0-NETC-
	9097		FIELDS POINT WWTF	CAK	5/4/2022	9097-01-INC-73	6012321	25.89	Pound	Dry Ton	59220	7 50	RI-PR-UUINC-U-NETC-
	2606		FIELDS POINT WWTF	CAK	5/4/2022	9097-01-INC-73	6012323	20.89	Pound	Dev Ton	56760	00'1	RI-PR-UNINC-UNETC-
	2606		FIELDS POINT WW IF	CAK	2/2/2/2/2	909/-01-INC-73	0702100	28 26	Dund	Dry Ton	64560	00 8	RI-PR-00INC-0-NETC-
	1606	5 5	FIELDS POINT WWIF	CAN	2202/2/2/2	9097-01-INC-73	6012325	27.85	Pound	Drv Ton	60760	8.46	RI-PR-00INC-0-NETC-
624616 /5909/ PKOV SOILS-FIELUS POINT	1608		FIELDS FOINT WWIF	CAK	5/5/2022	9097-01-INC-73	6012327	27.85	Pound	Dry Ton	52660	7.33	RI-PR-00INC-0-NETC-
	2000		FIFI DS POINT WWTF	CAK	5/6/2022	9097-01-INC-73	6012331	25.59	Pound	Dry Ton	48060	6.15	RI-PR-00INC-0-NETC-
	2606		FIELDS POINT WWTF	CAK	5/6/2022	9097-01-INC-73	6012329	25.59	Pound	Dry Ton	55360	7.08	RI-PR-00INC-0-NETC-
	2007		FIELDS POINT WWTF	CAK	5/6/2022	9097-01-INC-73	6012330	25,59	Pound	Dry Ton	49480	6,33	RI-PR-00INC-0-NETC-
	2007		FIELDS POINT WWTF	CAK	5/6/2022	9097-01-INC-73	6012328	25.59	Pound	Dry Ton	61280	7.84	RI-PR-00INC-0-NETC-
	2007	01	FIELDS POINT WWTF	CAK	5/7/2022	9097-01-INC-73	6012332	25.68	Pound	Dry Ton	57540	7.39	RI-PR-00INC-0-NETC-
	2097	10	FIELDS POINT WWTF	CAK	5/7/2022	9097-01-INC-73	6012333	25.68	Pound	Dry Ton	58340	7.49	RI-PR-00INC-0-NETC-
	2606		FIELDS POINT WWTF	CAK	5/8/2022	9097-01-INC-73	6012334	29.12	Pound	Dry Ton	54440	1.93	KI-PK-UUINC-U-NETC
	2097	6	FIELDS POINT WWTF	CAK	5/8/2022	9097-01-INC-73	6012336	21.62	Pound	Dov Ton	2020U 6366D	17.0	RI-PR-DOINC-D-NETC-
759097 PROV SOILS-FIELDS	2606	01	FIELDS POINT WWTF	CAK	5/8/2022	9097-01-INC-73	00123330	23.12	Dound	Dry Ton	62380	00 2	RI-PR-DDINC-0-NETC-
	9097	5 6	FIELDS POINT WWTF	CAK	5/9/2022	909/-01-INC-/3	6012338	25.6	Pound	Dry Ton	58660	7.51	RI-PR-00INC-0-NETC-
	1606	5 6	FIELDS POINT WWIT	UAN O	22021810	9097_01_INC_73	6012337	25.6	Pound	Drv Ton	53700	6.87	RI-PR-00INC-0-NETC-
529016 759097 PROV SOILS-FIELDS POINT	1606	5 5	FIELDS POINT WWTF	CAK	5/10/2022	9097-01-INC-73	6012343	25.27	Pound	Dry Ton	54300	6.86	RI-PR-00INC-0-NETC-
750007 PROV SOILS-FIELDS	1606	5 5	FIELDS POINT WWTF	CAK	5/10/2022	9097-01-INC-73	6012340	25.27	Pound	Dry Ton	63280	8,00	RI-PR-00INC-0-NETC-
759097 PROV SOILS-FIELDS	2606	6	FIELDS POINT WWTF	CAK	5/10/2022	9097-01-INC-73	6012342	25.27	Pound	Dry Ton	52520	6.64	RI-PR-00INC-0-NETC-
	2097	01	FIELDS POINT WWTF	CAK	5/10/2022	9097-01-INC-73	6012341	25.27	Pound	Dry Ton	62640	7.92	RI-PR-00INC-0-NETC-
759097 PROV SOILS-FIELDS	2007	01	FIELDS POINT WWTF	CAK	5/11/2022	9097-01-INC-73	6012344	25.33	Pound	Dry Ton	59780	15.1	KI-PK-00INC-0-NETC
629025 759097 PROV SOILS-FIELDS POINT	2606	01	FIELDS POINT WWTF	CAK	5/11/2022	9097-01-INC-73	6012346	25.33	Pound		00/100	72.1	RI-FR-UUINC-U-NETC
759097 PROV SOILS-FIELDS	2606	10	FIELDS POINT WWTF	CAK	5/11/2022	9097-01-INC-73	6012345	25.33 26.64	Pound	Dry Ton	57320	C4'/	RI-PR-00INC-0-NETC-
759097 PROV SOILS-FIELDS	1606	5	FIELUS POINT WWIF	CAN	770717110	2021-01-INC-10	0012043	10.02	Dound	Dov Ton	58220	7 46	RLPR.DOINC.O.NETC.
759097 PROV SOILS-FIELDS	20097	5 2	FIELDS POINT WWTF	CAK	5/12/2022	909/-01-INC-/3	601235U	25.61	Pound	Drv Ton	58700	7.52	RI-PR-00INC-0-NETC-
	JANA	5 6	FIELDS FOINT WWIT	NVC	511212022	9097-01-INC-73	6012347	25.61	Pound	Dry Ton	59280	7.59	RI-PR-00INC-0-NETC-
TNIO 20026 / 2007 DD/V/ SOILS-FIELDS POINT	9097 0007	5 5	FIELDS FOINT WWTF	CAK	5/13/2022	9097-01-INC-73	6012351	26.13	Pound	Dry Ton	65800	8.60	RI-PR-00INC-0-NETC-
759097 PROV SOILS-FIELDS	2606	5 5	FIELDS POINT WWTF	CAK	5/13/2022	9097-01-INC-73	6012353	26.13	Pound	Dry Ton	56880	7.43	RI-PR-00INC-0-NETC-
759097 PROV SOILS-FIELDS	2007	10	FIELDS POINT WWTF	CAK	5/13/2022	9097-01-INC-73	6012352	26.13	Pound	Dry Ton	48920	6.39	RI-PR-00INC-0-NETC-
	2606	5	FIELDS POINT WWTF	CAK	5/14/2022	9097-01-INC-73	6012355	25.98	Pound	Dry Ton	22000	7 15	RI-PR-DOINC-O-NETC-
329030 759097 PROV SOILS-FIELDS POINT	9097	01	FIELDS POINT WW IF	CAK	5/14/20/22	909/-01-INC-73	9012354	02'27	LOUIN		00040		

MAY 2022 LOAD REPORT

70-NBC110 CUST #:

NBC - FIFLDS POINT

620032 750007 DBOV SOIL S-FIELDS POINT 9007	97 (	1 FIFI DS POINT WWTF	CAK	5/15/2022	9097-01-INC-73	6012356	26.32	Pound	Dry Ton	57760	7.60	RI-PR-00INC-0-NETC-
759097 PROV SOILS-FIELDS POINT			CAK	5/15/2022	9097-01-INC-73	6012357	26.32	Pound	Dry Ton	61960	8.15	RI-PR-00INC-0-NETC-
759097 PROV SOILS-FIELDS POINT		01 FIELDS POINT WWTF	CAK	5/16/2022	9097-01-INC-73	6012359 6012358	25.38	Pound	Dry Ton	60380	7.66	RI-PR-00INC-0-NETC-
632156 75909/ PROV SUILS-FIELUS FUINT 9097 632468 760007 DROV SOILS-FIELDS POINT 9097			CAK	5/16/2022	9097-01-INC-73	6012360	25.38	Pound	Dry Ton	60840	7.72	RI-PR-00INC-0-NETC-
759097 PROV SOILS-FIELDS POINT			CAK	5/18/2022	9097-01-INC-73	6012363	26.87	Pound	Dry Ton	62020	8.33	RI-PR-00INC-0-NETC-
759097 PROV SOILS-FIELDS POINT			CAK	5/18/2022	9097-01-INC-73	6012361	26.87	Pound	Dry Ton	58800	7.90	RI-PR-00INC-0-NETC-
		01 FIELDS POINT WWTF	CAK	5/18/2022	9097-01-INC-73	6012362	26.87	Pound	Dry Ton	59420	7.98	RI-PR-00INC-0-NETC-
634667 759097 PROV SOILS-FIELDS POINT 9097			CAK	5/19/2022	9097-01-INC-73	6012367	27.54	Pound	Dry Ton	59420	8.18	RI-PR-00INC-0-NETC-
634666 759097 PROV SOILS-FIELDS POINT 9097			CAK	5/19/2022	9097-01-INC-73	6012366	27.54	Pound	Dry Ton	57740	7.95	RI-PR-00INC-0-NETC-
POINT			CAK	5/19/2022	9097-01-INC-73	6012364	27.54	Pound	Dry Ton	61560	8.48	RI-PR-00INC-0-NETC-
634665 759097 PROV SOILS-FIELDS POINT 9097			CAK	5/19/2022	9097-01-INC-73	6012365	27.54	Pound	Dry Ton	65200	8.98	RI-PR-00INC-0-NETC-
POINT			CAK	5/20/2022	9097-01-INC-73	6012370	26.49	Pound	Dry Ton	45920	6.08	RI-PR-00INC-0-NETC-
POINT			CAK	5/20/2022	9097-01-INC-73	6012371	26.49	Pound	Dry Ton	59660	7.50	RI-PR-00INC-0-NETC-
759097 PROV SOILS-FIELDS POINT			CAK	5/20/2022	9097-01-INC-73	6012369	26.49	Pound	Uny Ion	040/0	7.05	BI BD DOINC -U-INETC-
759097 PROV SOILS-FIELDS POINT			CAK	5/20/2022	8097-01-10-73	0012300	64.07	Drinod	Dov Ton	51000	7 05	RI-PR-DOINC-O-NETC-
and a		01 FIELDS POINT WWIF	CAK	220211216	0007-01-INC-73	60123100	26.42	Pound	Drv Ton	56500	7.46	RI-PR-00INC-0-NETC-
			CAK	5/22/2022	9097-01-INC-73	6012374	26.98	Pound	Dry Ton	54480	7.35	RI-PR-00INC-0-NETC-
750007 PROV SOILST ILLED FOINT			CAK	5/22/2022	9097-01-INC-73	6012375	26.98	Pound	Dry Ton	63440	8.56	RI-PR-00INC-0-NETC-
759097 PROV SOILS-FIFL DS POINT			CAK	5/23/2022	9097-01-INC-73	6012377	26.04	Pound	Dry Ton	60880	7.93	RI-PR-00INC-0-NETC-
759097 PROV SOILS-FIELDS POINT			CAK	5/23/2022	9097-01-INC-73	6012379	26.04	Pound	Dry Ton	65120	8.48	RI-PR-00INC-0-NETC-
759097 PROV SOILS-FIELDS POINT			CAK	5/23/2022	9097-01-INC-73	6012378	26.04	Pound	Dry Ton	52180	6.79	RI-PR-00INC-0-NETC-
759097 PROV SOILS-FIELDS POINT		01 FIELDS POINT WWTF	CAK	5/23/2022	9097-01-INC-73	6012376	26.04	Pound	Dry Ton	61760	8.04	RI-PR-00INC-0-NETC-
		01 FIELDS POINT WWTF	CAK	5/24/2022	9097-01-INC-73	6012381	26.71	Pound	Dry Ton	59240	7.91	RI-PR-00INC-0-NETC-
		01 FIELDS POINT WWTF	CAK	5/24/2022	9097-01-INC-73	6012380	26.71	Pound	Dry Ton	49520	6.61	RI-PR-00INC-0-NETC-
		01 FIELDS POINT WWTF	CAK	5/24/2022	9097-01-INC-73	6012382	26.71	Pound	Dry Ton	55120	7.36	RI-PR-00INC-0-NETC-
638011 759097 PROV SOILS-FIELDS POINT 9097		01 FIELDS POINT WWTF	CAK	5/25/2022	9097-01-INC-73	6012384	25.55	Pound	Dry Ton	57540	7.35	RI-PR-00INC-0-NETC-
POINT			CAK	5/25/2022	9097-01-INC-73	6012383	25.55	Pound	Dry Ton	66460	8.49	RI-PR-00INC-0-NETC-
		FIELDS	CAK	5/25/2022	9097-01-INC-73	6012385	25.55	Pound	Dry Ton	62840	8.03	RI-PR-00INC-0-NET C-
759097 PROV SOILS-FIELDS POINT		FIELDS	CAK	5/26/2022	9097-01-INC-73	6012387	25.63	Pound	Dry Ton	63700	8.16	RI-PR-00INC-0-NET C-
759097 PROV SOILS-FIELDS POINT		FIELDS	CAK	5/26/2022	9097-01-INC-73	6012386	25.63	Pound	Dry Ton	61400	18.1	RI-PR-UUINC-U-NETC
POINT			CAK	5/26/2022	9097-01-INC-73	6012388	25.63	Pound	not fou	00200	1.13	RI-PR-UUINC-U-NETC-
759097 PROV SOILS-FIELDS POINT		FIELDS	CAK	5/27/2022	9097-01-INC-73	6012390	24.88	punod	Dry 10n	07/29	00.00	DI DD DUINC-U-NETC-
759097 PROV SOILS-FIELDS POINT		FIELUS	CAR	770711719	808/-01-INC-/3	0012390	24 88	Dinol	Dry Ton	04.100 6.9680	T RU	RLPR-DOINC-OFFC-
		01 FIELUS POINT WWIT	CAN DAK	220211210	0007-01-INC-73	6012300 6012302	26.19	Poind	Drv Ton	54440	7.13	RI-PR-DOINC-0-NETC-
		FIFLOS	CAK	512812022	9097-01-INC-73	6012393	26.19	Pound	Drv Ton	62820	8.23	RI-PR-00INC-0-NETC-
750007 PROV SOLIS-FIELDS FOINT		FIFLDS	CAK	5/29/2022	9097-01-INC-73	6012394	27.23	Pound	Dry Ton	50640	6.90	RI-PR-00INC-0-NETC-
759097 PROV SOIL S-FIELDS FOINT		FIELDS	CAK	5/30/2022	9097-01-INC-73	6012395	26.82	Pound	Dry Ton	62240	8.35	RI-PR-00INC-0-NETC-
759097 PROV SOIL S-FIELDS POINT		FIELDS	CAK	5/30/2022	9097-01-INC-73	6012397	26.82	Pound	Dry Ton	61640	8.27	RI-PR-00INC-0-NETC-
759097 PROV SOIL S-FIFI DS POINT		FIELDS	CAK	5/30/2022	9097-01-INC-73	6012396	26.82	Pound	Dry Ton	59000	7.91	RI-PR-00INC-0-NETC-
759097 PROV SOIL S-FIELDS POINT		FIELDS	CAK	5/31/2022	9097-01-INC-73	6012398	25.06	Pound	Dry Ton	57980	7.27	RI-PR-00INC-0-NETC-
759097 PROV SOILS-FIELDS POINT		01 FIELDS POINT WWTF	CAK	5/31/2022	9097-01-INC-73	6014201	25.06	Pound	Dry Ton	64780	8.12	RI-PR-00INC-0-NETC-
		01 FIELDS POINT WWTF	CAK	5/31/2022	9097-01-INC-73	6012399	25.06	Pound	Dry Ton	55960	7.01	RI-PR-00INC-0-NETC-
643615 759097 PROV SOILS-FIELDS POINT 9097		01 FIELDS POINT WWTF	CAK	5/31/2022	9097-01-INC-73	6012400	25.06	Pound	Dry Ton	57020	7.15	RI-PR-00INC-0-NETC-
91 CAKE LOADS - WOONSOCKET -	TOTALS:									5328140	698.73	
04 CAKELOADS TOTAL					% SOLIDS AVG		26.23					
31 NANE LUANS IN INF					202201							

RI-PR-00INC-0-NETC- RI-PR-00INC-0-NETC-					
12.51   14.23   26.74					
4000 4500 8500					
Gallon Dry Ton Gallon Dry Ton					
74.99 0	75.42				
112	S AVG:				
5/13/2022 9097-01-INC-SCUM 5/27/2022 9097-01-INC-SCUM	% SOLIDS AVG:				
LIQ LIQ					
01 FIELDS POINT WWTF 01 FIELDS POINT WWTF					
ö					
629080 759097 PROV SOILS-FIELDS POINT 9097 640027 759097 PROV SOILS-FIELDS POINT 9097 2 SCUM LOADS - WOONSOCKET - TOTALS:	2 SCUM LOADS TOTAL				



435 Williams Ct, Suite 100 Baltimore, MD 21220

# INVOICE

Customer	Date	Doc No.
0-NBC110	7/1/2022	30885

Baltimore, i Bill To Narragansett	Bay Commission				E-MA	yce MED 22
Attn: A/P De One Service I Providence R	Road 21 02905	<b>DO</b> #	Grie	132	1050	
Terms	Due Date	PO#	Project			And Annual Contract
Net 30	7/31/2022	373793 (JUNE 2022)	008365 750000 PRO	V SOIL-BU	JCKLIN POINT	
Plant	Quar	ntity Description	CANNEL AND DESCRIPTION OF STREET	UOM	Rate	Amount
BUCKLIN POI	NT WWTP	142.41 WOONSOCKET CAKE DI	ISPOSAL	Dry Ton	533.65	75,997.10
HT	53480	JUN 3 0 2022 47/53480	PP	ir	nvoice Total	\$75,997.10

Please note new remittance info below:

Remit To	
Synagro Technologies, Inc PO BOX 1367 Albany, NY 12201-1367	



Finance Charges will be applied to Past Due Invoices, For more information please contact Tonya Hoffman at 410-537-6154 or email

Account Statement						
Current	1-30	Days	31-60 Days	61-90 Days	Over 90 Days	Acct Balance
416,962.10		0.00	0.00	0.00	0.00	\$416,962.10

#### NBC - BUCKIN POINT PROJ: 750000

#### JUNE 2022 LOAD REPORT

internal					Sludge	Date			% Solid	Ticket	UOM
ID	Project	RMS#	Plant	Plant Name	Type	Loaded	Billing Item Code	Ticket#	Actual	UOM	(Billing)
C40077	ZEADOR DOOL COLL BUCKLIN DOINT	9097	02	BUCKLIN POINT WWTF	CAK	6/1/2022	9097-02-INC-73	6016003	22 77	Pound	Dry Ton
	750000 PROV SOIL-BUCKLIN POINT						9097-02-INC-73		22.78		
646078	750000 PROV SOIL-BUCKLIN POINT	9097	02	BUCKLIN POINT WWTF	CAK	6/2/2022				Pound	Dry Ton
646080	750000 PROV SOIL-BUCKLIN POINT	9097	02	BUCKLIN POINT WWTF	CAK	6/3/2022	9097-02-INC-73		22.57	Pound	Dry Ton
647720	750000 PROV SOIL-BUCKLIN POINT	9097	02	BUCKLIN POINT WWTF	CAK	6/6/2022	9097-02-INC-73		22.3	Pound	Dry Ton
647721	750000 PROV SOIL-BUCKLIN POINT	9097	02	BUCKLIN POINT WWTF	CAK	6/7/2022	9097-02-INC-73		22.67	Pound	Dry Ton
648716	750000 PROV SOIL-BUCKLIN POINT	9097	02	BUCKLIN POINT WWTF	CAK	6/8/2022	9097-02-INC-73	6015008	22.54	Pound	Dry Ton
648717	750000 PROV SOIL-BUCKLIN POINT	9097	02	BUCKLIN POINT WWTF	CAK	6/9/2022	9097-02-INC-73	6015009	22.46	Pound	Dry Ton
648718	750000 PROV SOIL-BUCKLIN POINT	9097	02	BUCKLIN POINT WWTF	CAK	6/10/2022	9097-02-INC-73	6015010	22.52	Pound	Dry Ton
648719	750000 PROV SOIL-BUCKLIN POINT	9097	02	BUCKLIN POINT WWTF	CAK	6/11/2022	9097-02-INC-73	6015011	22.59	Pound	Dry Ton
653223	750000 PROV SOIL-BUCKLIN POINT	9097	02	BUCKLIN POINT WWTF	CAK	6/13/2022	9097-02-INC-73	6015012	22.63	Pound	Dry Ton
653224	750000 PROV SOIL-BUCKLIN POINT	9097	02	BUCKLIN POINT WWTF	CAK	6/14/2022	9097-02-INC-73	6015013	22.4	Pound	Dry Ton
653230	750000 PROV SOIL-BUCKLIN POINT	9097	02	BUCKLIN POINT WWTF	CAK	6/15/2022	9097-02-INC-73	6015014	22.37	Pound	Dry Ton
653233	750000 PROV SOIL-BUCKLIN POINT	9097	02	BUCKLIN POINT WWTF	CAK	6/16/2022	9097-02-INC-73	6015015	22.44	Pound	Dry Ton
653235	750000 PROV SOIL-BUCKLIN POINT	9097	02	BUCKLIN POINT WWTF	CAK	6/17/2022	9097-02-INC-73	6015016	22.65	Pound	Dry Ton
653236	750000 PROV SOIL-BUCKLIN POINT	9097	02	<b>BUCKLIN POINT WWTF</b>	CAK	6/18/2022	9097-02-INC-73	6015017	22.31	Pound	Dry Ton
656869	750000 PROV SOIL-BUCKLIN POINT	9097	02	BUCKLIN POINT WWTF	CAK	6/20/2022	9097-02-INC-73	6015018	22.55	Pound	Dry Ton
656870	750000 PROV SOIL-BUCKLIN POINT	9097	02	BUCKLIN POINT WWTF	CAK	6/21/2022	9097-02-INC-73	6015019	22.79	Pound	Dry Ton
658705	750000 PROV SOIL-BUCKLIN POINT	9097	02	BUCKLIN POINT WWTF	CAK	6/22/2022	9097-02-INC-73	6015020	23.07	Pound	Dry Ton
658706	750000 PROV SOIL-BUCKLIN POINT	9097	02	BUCKLIN POINT WWTF	CAK	6/24/2022	9097-02-INC-73	6015021	22.43	Pound	Dry Ton
658715		9097	02	BUCKLIN POINT WWTF	CAK	6/26/2022	9097-02-INC-73	6015022	22.72	Pound	Dry Ton
660542		9097	02	BUCKLIN POINT WWTF		6/27/2022	9097-02-INC-73	6015023	22.49	Pound	Dry Ton
662422			02	BUCKLIN POINT WWTF		6/29/2022			22.74	Pound	Dry Ton
666624			02	BUCKLIN POINT WWTF		6/30/2022			21.2	Pound	Dry Ton
000024	23 LOADS - WOONSOCKET - TOTAL		02	Doorteilt i Ontri WWH	U. I.	0.0012022				. conta	
	23 LOADS - WOONSOCKET - TOTAL	-0.									

23 LOADS TOTAL

% SOLIDS AVG: 22.52



435 Williams Ct, Suite 100 Baltimore, MD 21220

Narragansett Bay Commission Attn: A/P Department One Service Road Providence RI 02905

Bill To

# INVOICE

Customer	Date	Doc No.
70-NBC110	7/1/2022	30884



0		1.22001
1-15h	0	Q320 11
011	*	and the second se

				V11. 010							
Terms	Due Da	ite PO	#	Project							
Net 30	7/31/2022	3731	21 (JUNE 2022)	008364 759097 PROV SOILS-FIELDS POINT							
Plant		Quantity	Description	Address of the second sec	UON	M Rate		Amount			
FIELDS POINT WWTP		625.5	FIELDS POINT - CAK	E DISPOSAL TOTAL:	Dry Ton		533.65	333,798.08			
FIELDS POINT WWTP		13.43 FIELDS POINT - SCUM		- WOONSOCKET Dry		Ton 533.6		7,166.92			
		AC	CRUED		!						
40	15348	0 11	JN 3 0 2022	99		Invoic	e Total	\$340,965.0			

Please note new remittance info below:

Remit To Synagro Technologies, Inc PO BOX 1367 Albany, NY 12201-1367



Finance Charges will be applied to Past Due Invoices, For more information please contact Tonya Hoffman at 410-537-6154 or email

Account Statement						
Current	1-30 Days	31-60 Days	61-90 Days	Over 90 Days	Acct Balance	
340,965.00	0.00	0.00	0.00	0.00	\$340,965.00	

NBC - FIELDS POINT PROJ: 759097

#### JUNE 2022 LOAD REPORT

Internal ID	Project	RMS#	Plant	Plant Name	Sludge Type	Date Loaded	Billing Item Code	Ticket#	% Solid Actual	Licket UOM	UOM (Billing)	Net Vi
ID.	Floject	Minum	1 IGHIL	T tante reality	1360	L. C. S. C. S. C.	Sund in the set				1	
646082	759097 PROV SOILS-FIELDS POINT	9097	01	FIELDS POINT WWTF	CAK	6/1/2022	9097-01-INC-73	6014203	26.3	Pound	Dry Ton	52;
646081	759097 PROV SOILS-FIELDS POINT	9097	01	FIELDS POINT WWTF	CAK	6/1/2022	9097-01-INC-73	6014202	26.3	Pound	Dry Ton	611
646084	759097 PROV SOILS-FIELDS POINT	9097	01	FIELDS POINT WWTF	CAK	6/1/2022	9097-01-INC-73	6014204	26.3	Pound	Dry Ton	60(
646087	759097 PROV SOILS-FIELDS POINT	9097	01	FIELDS POINT WWTF	CAK	6/2/2022	9097-01-INC-73	6014207	24.62	Pound	Dry Ton	641
646085	759097 PROV SOILS-FIELDS POINT	9097	01	FIELDS POINT WWTF	CAK	6/2/2022	9097-01-INC-73	6014205	24.62	Pound	Dry Ton	64(
646086	759097 PROV SOILS-FIELDS POINT	9097	01	FIELDS POINT WWTF	CAK	6/2/2022	9097-01-INC-73	6014206	24.62	Pound	Dry Ton	57!
646088	759097 PROV SOILS-FIELDS POINT	9097	01	FIELDS POINT WWTF	CAK	6/3/2022	9097-01-INC-73	6014208	24.98	Pound	Dry Ton	60.
646089	759097 PROV SOILS-FIELDS POINT	9097	01	FIELDS POINT WWTF	CAK	6/3/2022	9097-01-INC-73	6014209	24.98	Pound	Dry Ton	561
646091	759097 PROV SOILS-FIELDS POINT	9097	01	FIELDS POINT WWTF	CAK	6/4/2022	9097-01-INC-73	6014211	25.81	Pound	Dry Ton	516
646090	759097 PROV SOILS-FIELDS POINT	9097	01	FIELDS POINT WWTF	CAK	6/4/2022	9097-01-INC-73	6014210	25.81	Pound	Dry Ton	571
646092	759097 PROV SOILS-FIELDS POINT	9097	01	FIELDS POINT WWTF	CAK	6/5/2022	9097-01-INC-73	6014212	25.88	Pound	Dry Ton	56
	759097 PROV SOILS-FIELDS POINT		01	FIELDS POINT WWTF	CAK	6/6/2022	9097-01-INC-73	6014215	24.98	Pound	Dry Ton	64;
647723	759097 PROV SOILS-FIELDS POINT	9097	01	FIELDS POINT WWTF	CAK	6/6/2022	9097-01-INC-73	6014214	24.98	Pound	Dry Ton	501
647722	759097 PROV SOILS-FIELDS POINT	9097	01	FIELDS POINT WWTF	CAK	6/6/2022	9097-01-INC-73	6014213	24.98	Pound	Dry Ton	56.
647726	759097 PROV SOILS-FIELDS POINT	9097	01	FIELDS POINT WWTF	CAK	6/7/2022	9097-01-INC-73	6014217	25.11	Pound	Dry Ton	60(
647725	759097 PROV SOILS-FIELDS POINT	9097	01	FIELDS POINT WWTF	CAK	6/7/2022	9097-01-INC-73	6014216	25.11	Pound	Dry Ton	58;
	759097 PROV SOILS-FIELDS POINT		01	FIELDS POINT WWTF	CAK	6/8/2022	9097-01-INC-73	6014219	28.35	Pound	Dry Ton	63:
647729	759097 PROV SOILS-FIELDS POINT	9097	01	FIELDS POINT WWTF	CAK	6/8/2022	9097-01-INC-73	6014220	28.35	Pound	Dry Ton	56(
	759097 PROV SOILS-FIELDS POINT		01	FIELDS POINT WWTP	CAK	6/8/2022	9097-01-INC-73	6014221	28.35	Pound	Dry Ton	64.
647727	759097 PROV SOILS-FIELDS POINT	9097	01	FIELDS POINT WWTF	CAK	6/8/2022	9097-01-INC-73	6014218	28.35	Pound	Dry Ton	571
648723	759097 PROV SOILS-FIELDS POINT	9097	01	FIELDS POINT WWTF	CAK	6/9/2022	9097-01-INC-73	6014224	28.53	Pound	Dry Ton	57!
648722	759097 PROV SOILS-FIELDS POINT	9097	01	FIELDS POINT WWTF	CAK	6/9/2022	9097-01-INC-73	6014223	28.53	Pound	Dry Ton	60.
648721	759097 PROV SOILS-FIELDS POINT	9097	01	FIELDS POINT WWTF	CAK	6/9/2022	9097-01-INC-73	6014222	28.53	Pound	Dry Ton	62.
648724	759097 PROV SOILS-FIELDS POINT	9097	01	FIELDS POINT WWTF	CAK	6/10/2022	9097-01-INC-73	6014225		Pound	Dry Ton	651
648726	5 759097 PROV SOILS-FIELDS POINT	9097	01	FIELDS POINT WWTF		6/10/2022	9097-01-INC-73	6014227	28.09	Pound	Dry Ton	53:
648725	5 759097 PROV SOILS-FIELDS POINT	9097	01	FIELDS POINT WWTF		6/10/2022	9097-01-INC-73	6014226		Pound	Dry Ton	59
648727	759097 PROV SOILS-FIELDS POINT	9097	01	FIELDS POINT WWTF	CAK	6/11/2022	9097-01-INC-73	6014228		Pound	Dry Ton	55
648728	3 759097 PROV SOILS-FIELDS POINT	9097	01	FIELDS POINT WWTF		6/11/2022	9097-01-INC-73	6014229		Pound	Dry Ton	57(
648729	759097 PROV SOILS-FIELDS POINT	9097	01	FIELDS POINT WWTF		6/12/2022	9097-01-INC-73	6014230		Pound		504
	759097 PROV SOILS-FIELDS POINT		01	FIELDS POINT WWTF		6/13/2022	9097-01-INC-73	6014233		Pound	Dry Ton	63
	3 759097 PROV SOILS-FIELDS POINT		01	FIELDS POINT WWTF		6/13/2022	9097-01-INC-73	6014231		Pound		
	759097 PROV SOILS-FIELDS POINT		01	FIELDS POINT WWTF		6/13/2022	9097-01-INC-73	6014232		Pound	Dry Ton	
	759097 PROV SOILS-FIELDS POINT		01	FIELDS POINT WWTF		6/14/2022	9097-01-INC-73	6014235		Pound		
	5 759097 PROV SOILS-FIELDS POINT		01	FIELDS POINT WWTF		6/14/2022	9097-01-INC-73	6014236		Pound		
	3 759097 PROV SOILS-FIELDS POINT		01	FIELDS POINT WWT		6/14/2022	9097-01-INC-73	6014234		Pound		
	3 759097 PROV SOILS-FIELDS POINT		01	FIELDS POINT WWT		6/15/2022	9097-01-INC-73	6014238		Pound	1	
	1 759097 PROV SOILS-FIELDS POINT		01	FIELDS POINT WWT		6/16/2022	9097-01-INC-73	6014241		Pound		
	759097 PROV SOILS-FIELDS POINT		01	FIELDS POINT WWT		6/16/2022	9097-01-INC-73	6014239 6014244		Pound	1	
	4 759097 PROV SOILS-FIELDS POINT		01	FIELDS POINT WWT		6/17/2022	9097-01-INC-73			Pound	-	
	2 759097 PROV SOILS-FIELDS POINT		01	FIELDS POINT WWT		6/17/2022	9097-01-INC-73	6014242		Pound		
	3 759097 PROV SOILS-FIELDS POIN		01	FIELDS POINT WWT		6/17/2022	9097-01-INC-73	6014243		Pound		
	5 759097 PROV SOILS-FIELDS POIN		01	FIELDS POINT WWT		6/18/2022	9097-01-INC-73	6014245		Pound	10.00	
	7 759097 PROV SOILS-FIELDS POIN		01	FIELDS POINT WWT		6/19/2022	9097-01-INC-73	6014247		Pound		
653256			01	FIELDS POINT WWT		6/19/2022	9097-01-INC-73	6014246	8	Pound	1	
	4 759097 PROV SOILS-FIELDS POIN		01	FIELDS POINT WWT		6/20/2022		6014249		Pound		
65687	1 759097 PROV SOILS-FIELDS POIN	T 9097	01	FIELDS POINT WWT	F CAK	6/20/2022	9097-01-INC-73	6014248	26.98	Pound	Dry Ton	214

	1 SCUM LOAD TOTAL						% SOLID	IC AVG.	71.56			
653215	759097 PROV SOILS-FIELDS POINT 1 SCUM LOAD - WOONSOCKET - 1		01	FIELDS POINT WWTF	LIQ	6/13/2022	9097-01-INC-SCUN		71.56	Gallon	Dry Ton	45
	82 CAKE LOADS TOTAL						% SOLIE	S AVG:	26.33	A	TO	TAL
655753	759097 PROV SOILS-FIELDS POINT 1 LOAD - WATERBURY - TOTAL:	9097	01	FIELDS POINT WWTF	CAK	6/21/2022		6014253	26.18	Pound	Dry Ton	44
653217	759097 PROV SOILS-FIELDS POINT 2 LOADS - OUTSIDE DISPOSAL - R		01 ГОТА	FIELDS POINT WWTF	CAK	6/16/2022	9097-01-DISP	6014240	27.32	Pound	Dry Ton	98
	759097 PROV SOILS-FIELDS POINT		01	FIELDS POINT WWTF		6/15/2022	9097-01-DISP	6014237	27.26	Pound	Dry Ton	49
	79 LOADS - WOONSOCKET - TOTA	LS:										460:
	759097 PROV SOILS-FIELDS POINT		01	FIELDS POINT WWTF	CAK	6/30/2022	9097-01-INC-73	6014280	20.98	Pound	Dry Ton	541
666501	759097 PROV SOILS-FIELDS POINT	9097	01	FIELDS POINT WWTF	CAK	6/30/2022	9097-01-INC-73	6014282	20.98	Pound	Dry Ton	54
666503	759097 PROV SOILS-FIELDS POINT	9097	01	FIELDS POINT WWTF	CAK	6/30/2022	9097-01-INC-73	6014283	20.98	Pound	Dry Ton	60:
662432	759097 PROV SOILS-FIELDS POINT	9097	01	FIELDS POINT WWTF	CAK	6/30/2022	9097-01-INC-73	6014281	20.98	Pound	Dry Ton	57
	759097 PROV SOILS-FIELDS POINT		01	FIELDS POINT WWTF	CAK	6/29/2022	9097-01-INC-73	6014279	27.93	Pound	Dry Ton	594
	759097 PROV SOILS-FIELDS POINT		01	FIELDS POINT WWTF	CAK	6/29/2022	9097-01-INC-73	6014276	27.93	Pound	Dry Ton	61
	759097 PROV SOILS-FIELDS POINT		01	FIELDS POINT WWTF	CAK	6/29/2022	9097-01-INC-73	6014277	27.93	Pound	Dry Ton	58
****	759097 PROV SOILS-FIELDS POINT		01	FIELDS POINT WWTF	CAK	6/29/2022	9097-01-INC-73	6014278	27.93	Pound	Dry Ton	57
	759097 PROV SOILS-FIELDS POINT	9097	01	FIELDS POINT WWTF	CAK	6/28/2022	9097-01-INC-73	6014275	28.06	Pound	Dry Ton	61
	759097 PROV SOILS-FIELDS POINT	9097	01	FIELDS POINT WWTF	CAK	6/28/2022	9097-01-INC-73	6014272	28.06	Pound	Dry Ton	59
	759097 PROV SOILS-FIELDS POINT		01	FIELDS POINT WWTF	CAK	6/28/2022	9097-01-INC-73	6014273	28.06	Pound	Dry Ton	65
	759097 PROV SOILS-FIELDS POINT	9097	01	FIELDS POINT WWTF	CAK	6/28/2022	9097-01-INC-73	6014274	28.06	Pound	Dry Ton	56
	759097 PROV SOILS-FIELDS POINT	9097	01	FIELDS POINT WWTF	CAK	6/27/2022	9097-01-INC-73	6014270	25.57	Pound	Dry Ton	56
	759097 PROV SOILS-FIELDS POINT	9097	01	FIELDS POINT WWTF	CAK	6/27/2022	9097-01-INC-73	6014269	25.57	Pound	Dry Ton	56
	759097 PROV SOILS-FIELDS POINT	9097	01	FIELDS POINT WWTF	CAK	6/27/2022	9097-01-INC-73	6014268	25.57	Pound	Dry Ton	55
	759097 PROV SOILS-FIELDS POINT	9097	01	FIELDS POINT WWTF	CAK	6/27/2022	9097-01-INC-73	6014271	25.57	Pound	Dry Ton	63
	759097 PROV SOILS-FIELDS POINT	9097	01	FIELDS POINT WWTF	CAK	6/26/2022	9097-01-INC-73	6014267	25.1	Pound	Dry Ton	59
	759097 PROV SOILS-FIELDS POINT	9097	01	FIELDS POINT WWTF	CAK	6/26/2022	9097-01-INC-73	6014266	25.1	Pound	Dry Ton	52
	759097 PROV SOILS-FIELDS POINT	9097	01	FIELDS POINT WWTF	CAK	6/25/2022	9097-01-INC-73	6014265	24.57		Dry Ton	61!
	759097 PROV SOILS-FIELDS POINT	9097	01	FIELDS POINT WWTF	CAK	6/25/2022	9097-01-INC-73	6014264	24.57		Dry Ton	600
	759097 PROV SOILS-FIELDS POINT 759097 PROV SOILS-FIELDS POINT	9097	01	FIELDS POINT WWTF	CAK	6/24/2022	9097-01-INC-73	6014262	25.8		Dry Ton	52
	759097 PROV SOILS-FIELDS POINT	9097 9097	01 01	FIELDS POINT WWTF	CAK	6/24/2022	9097-01-INC-73	6014263	25.8	Pound	Dry Ton	65
	759097 PROV SOILS-FIELDS POINT	9097	01	FIELDS POINT WWTF	CAK	6/24/2022	9097-01-INC-73	6014261	25.8		Dry Ton	51
	759097 PROV SOILS-FIELDS POINT	9097	01	FIELDS POINT WWTF	CAK CAK	6/23/2022	9097-01-INC-73	6014258	25.42	Pound	Dry Ton	52
	759097 PROV SOILS-FIELDS POINT	9097	01	FIELDS POINT WWTF	CAK	6/23/2022 6/23/2022	9097-01-INC-73	6014260	25.42	Pound	Dry Ton	61
	759097 PROV SOILS-FIELDS POINT	9097	01	FIELDS POINT WWTF	CAK	6/22/2022	9097-01-INC-73 9097-01-INC-73	6014257	25.42		Dry Ton	540
	759097 PROV SOILS-FIELDS POINT	9097	01	FIELDS POINT WWTF	CAK		9097-01-INC-73 9097-01-INC-73	6014250	23.89		Dry Ton	629
	759097 PROV SOILS-FIELDS POINT	9097	01	FIELDS POINT WWTF	CAK	6/22/2022 6/22/2022	9097-01-INC-73	6014254	23.89		Dry Ton	57
	759097 PROV SOILS-FIELDS POINT	9097	01	FIELDS POINT WWTF	CAK	6/22/2022	9097-01-INC-73 9097-01-INC-73	6014255	23.89		Dry Ton	60-
	759097 PROV SOILS-FIELDS POINT	9097	01	FIELDS POINT WWTF	CAK	6/21/2022	9097-01-INC-73	6014251 6014255	26.18 23.89		Dry Ton Dry Ton	59
	759097 PROV SOILS-FIELDS POINT	9097	01	FIELDS POINT WWTF	CAK	6/21/2022	9097-01-INC-73	6014250	26.18		Dry Ton	520 591
*****												



435 Williams Ct, Suite 100 Baltimore, MD 21220

# INVOICE

Customer	Date	Doc No.
70-NBC110	8/10/2022	31906
	Estle	2

Bill To	Section and ten		
Narragansett Bay ( Attn: A/P Departn One Service Road Providence RI 029	nent	Grk!	632201
Terms [	Due Date	PO#	Proje

Territe	Buo Buo		r rojoor	A COLUMN TO MAKE A COLUMN TO A COLUMN	And the second
Net 30	9/9/2022	373121 (FP JULY 2022)	008364 759097 PROV SOILS-FI	ELDS POINT	
Plant	Qua	ntity Description	UOM	Rate	Amount

Iam	Quantity	Description	00111	riaco	7 antio carrie
FIELDS POINT WWTP	584.21	FIELDS POINT - CAKE DISPOSAL TOTAL:	Dry Ton	533.65	311,763.67
FIELDS POINT WWTP	28.38	FIELDS POINT - SCUM - WOONSOCKET	Dry Ton	533.65	15,144.99

H4 53460

Invoice Total	\$326,908.66
---------------	--------------

Please note new remittance info below:

Remit To Synagro Technologies, Inc PO BOX 1367 Albany, NY 12201-1367

Finance Charges will be applied to Past Due Invoices, For more information please contact Tonya Hoffman at 410-537-6154 or email at thoffman@synagro.com. Any notice of change in payment instructions must be verified by telephone by calling the Accounting Manager, Jessica Murray (Stahl) at +1-443-917-6971 (or any update thereto provided by Synagro in writing).

Account Statement						
Current	1-30 Days		31-60 Days	61-90 Days	Over 90 Days	Acct Balance
418,301.55		0.00	0.00	0.00	0.00	\$418,301.55

672347	672346	672342	672343	672344	672345	671537	672340	672341	671533	671534	671535	671536	671330	6/15/9	671531	6/1532	668684	668070	668683	668682	668680	668681	668679	668677	668676	668678	668675	668674	668673	668670	668671	668672	668666	668664	668665	668663		000110	683173	600000	850089	670177	679172	Internal ID		PROJ:	NBC - FIELDS POINT	
							759097 PROV SOILS-FIELDS POINT	759097 PROV SOILS-FIELDS POINT	759097 PROV SOILS-FIELDS POINT			759097 PROV SOILS-FIELDS POINT			759097 PROV SOILS-FIELDS POINT	759097 PROV SOILS-HELDS POINT	759097 PROV SOILS-FIELDS POINT	759097 PROV SOILS-HELDS POINT	759097 PROV SOILS-FIELDS POINT	759097 PROV SOILS-HELDS POINT	759097 PROV SOILS-HELDS POINT	759097 PROV SOILS-FIELDS PUINT	759097 PROV SOILS-FIELDS PUINT	759097 PROV SOILS-FIELDS POINT	/5909/ PROV SOILS-FIELDS FORM	759097 PROV SOLIS-FIELDS FOINT	759097 PROV SOUS-FIELDS FOUNT	759097 PROV SOILS-FIELDS FOINT	759097 PROV SOILS-FIELDS POINT	S LOADS - CARL - WAS LINESD.	S IOADS - CAKE - WATERBURY - TOTAL:	759097 PROV SOILS-FIELDS POINT	750097 PROV SOILS-FIELDS POINT	759097 PROV SOILS-FIELDS POINT	759097 PROV SOILS-FIELDS POINT	759097 PROV SOILS-FIELDS POINT	Project		759097	DS POINT								
9097	9097	9097	9097	9097	9097	9097	9097	2606	7606	1606	/ ENG	1606	0007	1000	1000	1000	1000	1606	7606	7606	1606	2606	1606	7606	1606	1606	1606	/EDG	1606	1606	7606	1000	7000	2007	7000	1606	5000	ī	7006	9097	9097	9097	9097	RMS#				
01	01	01	01	01	01	01	01	01	01	TO	2 2	10	2 2	9 9	01	3 5	3 5	2 0	TD T	2 01	Q1	01	TO T	01	Q.	P C	D1	2 0	2 C	2 21	2 2	2 5	2 2	01	9 9	9 2			570) 1000				01	Plant				
FIELDS POINT WWTP	FIELDS POINT WWTP	FIELDS POINT WWTP	FIELDS POINT WWTP	FIELDS POINT WWTP	FIELDS POINT WWTP	FIELDS POINT WWTP	FIELDS POINT WWTP	FIELDS POINT WWTP	FIELDS POINT WWTP	FIELDS POINT WWIT	FIELDS FOUNT W/W/TD	FIELDS FOINT WWTP	FIFI DS POINT WWTP	FIELDS POINT WWTP	EIFI DS POINT WWTP	CIELDS I STILL WWTP	EIELDS FOUNT WWTP	CIELDS POINT WWTP	FIELDS POINT WWTP	FIELDS PUINT WWITE	FIELDS POINT WWTD	FIELDS POINT WWTP	FIELDS POINT WWITE	FIELDS POINT WWTP	FIELDS FOUNT WWWT	FIELDS POINT WWYTP	FIELDS POINT WWTP	FIELDS FOINT WWTP	FIELDS FOINT WWTP	FIELDS POINT WWIT	FIELDS POINT WWTP	CIELDS COINT W/WTP	FIELDS POINT WWTP	FIELDS POINT WWTP	FIELDS POINT WWTP	FIELDS POINT WWTP	FIELDS DOINT WAATP		FIELDS POINT WWTP	FIELDS POINT WWTP	FIELDS PO NT WWTP	FIELOS PO NT WWTP	FIELDS PO NT WWTP	Plant Name				
CAK	CAK	CAK	CAK	CAK	CAK	CAK	CAK	CAK	CAN			CAK	CAK	CAK	CAK	CAK	CAK	CAK		CAK	CAK	CAN		CAK		CAK		CAK	CAK		CAK	CAK	CAK	CAK	CAK	CAK	CAK		CAK	CAK	CAK	CAK	CAK	Type	bludge			
7/15/2022	7/15/2022	7/14/2022	7/14/2022	7/14/2022	7/14/2022	7/13/2022	7/13/2022	//13/2022	770717111	2202/24/L	7/10/2022	7/12/2022	7/12/2022	7/11/2022	7/11/2022	7/11/2022	7/11/2022	2/10/2022	2101000	7/0/2022	7/8/2022	22021111	22021112	7/7/2022	7/6/2022	7/6/2022	7/6/2022	7/5/2022	7/5/2022	7/5/2022	7/4/2022	7/4/2022	7/4/2022	7/3/2022	7/2/2022	7/2/2022	7/1/2022		7/31/2022	7/29/2022	7/28/2022	7/28/2022	7/27/2022	Date Loaded			JULY 2	
9097-01-INC-73	9097-01-INC-73	9097-01-INC-73	9097-01-INC-73	9097-01-INC-73	9097-01-INC-73	909/-UI-INC-/3	9097-01-INC-73	9097-01-INC-73	DODT OF INC 73	0007-01-INC-73	9097-01-INC-73	9097-01-INC-73	9097-01-INC-73	9097-01-INC-73	9097-01-INC-73	9097-01-INC-73	9097-01-INC-73	9097-01-INC-73	9097-01-INC-73	9097-01-INC-73	9097-01-INC-73	9097-01-INC-73	0007_01_INIC_73	9097-01-INC-73	9097-01-INC-73	9097-01-INC-73	9097-01-INC-73	9097-01-INC-73	9097-01-INC-73	9097-01-INC-73	9097-01-INC-73	9097-01-INC-73	9097-01-INC-73	9097-01-INC-73	9097-01-INC-73	9097-01-INC-73	9097-01-INC-73		9097-01-INC-71	9097-01-INC-71	9097-01-INC-71	9097-01-INC-71	9097-01-INC-71	Billing Item Code	NAMES OF TAXABLE PARTY OF TAXABLE PARTY.		JULY 2022 LOAD REPORT	
6014320	6014319	6014315	6014316	601431/	6014318	0014312	b014313	6767700	00077210	6014308	6014309	6014310	6014311	6014305	6014304	6014306	6014307	6014303	6014302	6014301	6014300	6014298	6014299	6014297	6014295	6014294	6014296	6014293	6014292	6014291	6014288	6014289	6014290	6014287	6014285	6014286	6014284		6014364	6014358	6014357	6014354	6014353	Ticket#	COUNTRAL ACTI			
27.21	27.21	26.58	26.58	26.58	20.50	20.41	14.07	10.11	78 47	25.7	25.7	25.7	25.7	25.9	25.9	25.9	25.9	22.29	20.89	20.89	20.86	23.54	23.54	23.54	25.13	25.13	25.13	25.78	25.78	25.78	25.77	25.77	25.77	26.9	25.9	25.9	26.06		26.38	26.2	23.55	23.55	29.16	Actual	% Solid			
Pound	Pound	Pound	Pound	Pound	Pound		round	Dound	Polind	Pound	Pound	Pound	Pound	Pound	Pound	Pound	Pound	Pound	Pound	Pound	Pound	Pound	Pound	Pound	Pound	Pound	Pound	Pound	Pound	Pound	Pound	Pound	Pound	Pound	Pound	Pound	Pound		Pound	Pound	Pound	Pound	Pound	NON	INCKEE			
Dry Ton													Dry Ton	Dry Ton	Dry Ton		Dry Ton		Drv Ton	Dry Ton	Dry Ton	Dry Ton	Drv Ton	Dry Ton	Dry Ton	Dry Ton	Dry Ton	Dry Ton	Dry Ton	Dry Ton	Dry Ton	Dry Ton	Dry Ton	Dry Ton	Dry Ton	Dry Ton	Dry Ton		Dry Ton	(Billing)	MON							
59460									60600			.58700	56020	60440	57780	61240	55240			50400					58040	55760	51800	58920	44640	45180	47920	56020	55320	63140	48500	56980	54320	211760	45160	08585	43780	43680	40760	Net Weight				
8.09	6.97	6.20	0.72	1.51	7 77	20.8	7 00	R 18	8.63	7.33	7.91	7.54	7.20	7.83	7.48	7.93	7.15	5.09	6.32	5.26	4.56	6.57	6.75	6.02	7.29	7.01	6.51	7.60	5.75	5.82	6.17	7.22	7.13	8.49	6.28	7.38	7.08	27.23	5.96	5.03	5.16	5.14	5.94	Quantity	Builling	IND II.	CUST #:	
	NI-FR-DUINC-D-INLIC	RI-PR-UDINC-U-NETC-	BL DB COINC O METC	RI-DR_00INC-0-NETC-	RI-PR-DOINC-D-NETC-	BI-PR-00INC-0-NETC-	RI-PR-00INC-0-NETC-	RI-PR-00INC-0-NETC-	RI-PR-00INC-0-NETC-	RI-PR-00INC-0-NETC-	RI-PR-00INC-0-NETC-	RI-PR-00INC-0-NETC-	RI-PR-00INC-0-NETC-	RI-PR-00INC-0-NETC-	RI-PR-00INC-0-NETC-	RI-PR-00INC-0-NETC-	RI-PR-00INC-0-NETC-	RI-PR-00INC-0-NETC-	RI-PR-00INC-0-NETC-	RI-PR-00INC-0-NETC-	RI-PR-00INC-0-NETC-	RI-PR-00INC-0-NETC-	RI-PR-00INC-0-NETC-	RI-PR-DOINC-O-NETC-	RI-PR-00INC-0-NETC-	RI-PR-00INC-0-NETC-	RI-PR-00INC-0-NETC-	RI-PR-00INC-0-NETC-	RI-PR-00INC-0-NETC-	RI-PR-00INC-0-NETC-	RI-PR-00INC-0-NETC-	RI-PR-00INC-0-NETC-	RI-PR-00INC-0-NETC-	RI-PR-00INC-0-NETC-	RI-PR-00INC-0-NETC-	RI-PR-00INC-0-NETC-	RI-PR-00INC-0-NETC-		_ CT-NH-00INC-0-WATB-	CI-NH-UUINC-U-WATB-	CT-NH-OOINC-O-WAIB-	CT-NH-OUINC-U-WATB-	CT-NH-00INC-0-WATB-	where Abbien	an a faith a	91300	70-NBC110	

$ \begin{array}{c c c c c c c c c c c c c c c c c c c $		584.21	TOTAL:		5	: 62.65	% SOLIDS AVG:	S %						3 SCUM LOADS TOTAL	
$ \begin{array}{c c c c c c c c c c c c c c c c c c c $		28.38	9500												
01         FIELDS PCINT WWTP         CW $7/52/2022$ 9097 01-INC-73         6014321         27.21         Pound         Dyr         S4600         7.23           01         FIELDS PCINT WWTP         CW $7/52/2022$ 9097 01-INC-73         6014322         26.41         Pound         Dyr         5500         7.23           01         FIELDS PCINT WWTP         CW $7/16/2022$ 9097 01-INC-73         6014322         26.41         Pound         Dyr         5500         7.23           01         FIELDS PCINT WWTP         CW $7/16/2022$ 9097 01-INC-73         6014323         26.41         Pound         Dyr         5500         5.23         Pound         Dyr         5500         5.23         Pound         Dyr         5500	RI-PR-00INC-0-NETC-	12.60	4000			75.5		9097-01-INC-SCUN	7/25/2022	LIQ	FIELDS POINT WWTP	01	7606	759097 PROV SOILS-FIELDS POINT	678598
01         FELDS PCINT WMTP         CM $7/5/2022$ 9097 01-NIC-73         60/4321         27.21         Pound         Dyr         S4600         7.23           01         FELDS PCINT WMTP         CM $7/5/2022$ 9097 01-NIC-73         60/4321         27.21         Pound         Dyr         5600         7.23           01         FELDS PCINT WMTP         CM $7/5/2022$ 9097 01-NIC-73         60/4322         26.41         Pound         Dyr         5600         7.23           01         FELDS PCINT WMTP         CM $7/5/2022$ 9097 01-NIC-73         60/4322         26.41         Pound         Dyr         5600         8.30           01         FELDS PCINT WMTP         CM $7/5/2022$ 9097 01-NIC-73         60/4333         26.41         Pound         Dyr         5600         8.30           01         FELDS PCINT WMTP         CM $7/2/2022$ 9097 01-NIC-73         60/4333         26.45         Pound         Dyr         5600         8.30           01         FELDS PCINT WMTP         CM $7/2/2022$ 9097 01-NIC-73         60/4333         2.45         Pound         Dyr         5600         7.25         5600	RI-PR-00INC-0-NETC-	14.25 1.52	4500			75.9 36.4		9097-01-INC-SCUN 9097-01-INC-SCUN	7/1/2022 7/13/2022	LIQ	FIELDS POINT WWTP	01	2606 2606	759097 PROV SOILS-FIELDS POINT	671547 670649
$ \begin{array}{c} \label{eq:constraints} \begin{array}{c} \label{eq:constraints} \\ eq:$		584.21	IUIAL			1"	OLIDS AVG	%3						81 CAKE LOADS TOTAL	
$ \begin{array}{cccccccccccccccccccccccccccccccccccc$														I LUAD - CANE - NINAC - TO TAL	
$ \begin{array}{cccccccccccccccccccccccccccccccccccc$	RI-PR-OLFIL-O-KIKC-	4.73	36720	und Dry Ton _			601433	9097-01-DISP	7/21/2022	CAK	FIELDS POINT WWTP	01	9097	759097 PROV SOILS-FIELDS POINT	683023
$ \begin{array}{cccccccccccccccccccccccccccccccccccc$		07.700	4239043	- -									OTALS:	75 LOADS - CAKE - WOONSOCKET - TOTALS:	
9697         01         FIELDS PCINT WWTP         CAX         7/15/2002         9997-01-MIC-73         60/13/21         27.21         Pound         Dy Ton         515.00         7.33           9097         01         FIELDS PCINT WWTP         CAX         7/16/2002         9097-01-MIC-73         60/13/21         25.41         Pound         Dy Ton         5680         7.31           9097         01         FIELDS PCINT WWTP         CAX         7/16/2002         9097-01-MIC-73         60/13/22         25.41         Pound         Dy Ton         5690         7.31           9097         01         FIELDS PCINT WWTP         CAX         7/16/2002         9097-01-MIC-73         60/13/22         25.39         Pound         Dy Ton         65400         8.33           9097         01         FIELDS PCINT WWTP         CAX         7/16/2002         9097-01-MIC-73         60/13/32         25.48         Pound         Dy Ton         65400         8.33           9097         01         FIELDS PCINT WWTP         CAX         7/16/2002         9097-01-MIC-73         60/13/31         25.48         Pound         Dy Ton         6540         8.33           9097         01         FIELDS PCINT WWTP         CAX         7/22/2002 <t< td=""><td>KI-PK-UUINC-U-NETC-</td><td>7.21</td><td>54660</td><td></td><td></td><td></td><td>601436</td><td>9097-01-INC-73</td><td>7/31/2022</td><td>CAK</td><td>FIELDS POINT WWTP</td><td>01</td><td>9097</td><td>759097 PROV SOILS-FIELDS POINT</td><td>680763</td></t<>	KI-PK-UUINC-U-NETC-	7.21	54660				601436	9097-01-INC-73	7/31/2022	CAK	FIELDS POINT WWTP	01	9097	759097 PROV SOILS-FIELDS POINT	680763
9097         01         FELDS PCINT WWTP         CAX         7/15/2002         9097-01-INC-73         60/1321         22.21         Pound         Dop Ton         SEGS         7.53           9097         01         FELDS PCINT WWTP         CAX         7/16/2002         9097-01-INC-73         60/1321         22.41         Pound         Dop Ton         SEGS         7.53           9097         01         FELDS PCINT WWTP         CAX         7/16/2002         9097-01-INC-73         60/1323         26.41         Pound         Dop Ton         SEGS         7.53           9097         01         FELDS PCINT WWTP         CAX         7/16/2002         9097-01-INC-73         60/1323         25.33         Pound         Dop Ton         SEGS         7.53           9097         01         FELDS PCINT WWTP         CAX         7/16/2022         9097-01-INC-73         60/1323         25.85         Pound         Dop Ton         SEGS         7.35           9097         01         FELDS PCINT WWTP         CAX         7/16/2022         9097-01-INC-73         60/1333         25.85         Pound         Dop Ton         SEGS         6.33           9097         01         FELDS PCINT WWTP         CAX         7/12/2022         9097-01-I	RI-PR-UUINC-U-NETC	7.99	55820				601436.	9097-01-INC-73	7/30/2022	CAK	FIELDS POINT WWTP	01	2606	759097 PROV SOILS-FIELDS POINT	683251
9697         01         FEIDS PCINT WWTP         CAX         7/15/2022         9997-01-NC-73         601321         27.21         Pound         Dry Ton         51520         7.92           9097         01         FEIDS PCINT WWTP         CAX         7/16/2022         9997-01-NC-73         601321         27.21         Pound         Dry Ton         51520         5.93           9097         01         FEIDS PCINT WWTP         CAX         7/16/2022         9997-01-NC-73         601323         26.41         Pound         Dry Ton         5290         5.93           9097         01         FEIDS PCINT WWTP         CAX         7/18/2022         9997-01-NC-73         6014323         27.41         Pound         Dry Ton         5290         6.93           9097         01         FEIDS PCINT WWTP         CAX         7/18/2022         9997-01-NC-73         6014323         27.41         Pound         Dry Ton         5290         6.99           9097         01         FEIDS PCINT WWTP         CAX         7/18/2022         9997-01-NC-73         601433         2.88         Pound         Dry Ton         5290         7.82           9097         01         FEIDS PCINT WWTP         CAX         7/22/2022         9997-01-NC-73	RI-PR-00INC-0-NETC-	9.14	63920			- 212	601436:	9097-01-INC-73	7/30/2022	CAK	FIELDS POINT WWTP	01	9097	759097 PROV SOILS-FIELDS POINT	683247
9997         01         FEIDS PCINT WWTP         CAX         7/15/2022         9997-01-042-73         6014321         72.1         Pound         Dy Ton         \$1520         7.0           9097         01         FEIDS PCINT WWTP         CAX         7/16/2022         9997-01-042-73         6014321         72.1         Pound         Dy Ton         \$1520         7.0           9097         01         FEIDS PCINT WWTP         CAX         7/16/2022         9997-01-042-73         6014322         26.41         Pound         Dy Ton         \$5090         7.0         FEIDS PCINT WWTP         CAX         7/16/2022         9997-01-042-73         6014322         26.41         Pound         Dy Ton         \$5290         6.0         7.21           9097         01         FEIDS PCINT WWTP         CAX         7/18/2022         9997-01-042-73         6014322         27.31         Pound         Dy Ton         \$620         8.3           9097         01         FEIDS PCINT WWTP         CAX         7/18/2022         9997-01-042-73         6014321         27.41         Pound         Dy Ton         \$620         8.3           9097         01         FEIDS PCINT WWTP         CAX         7/12/2022         9997-01-042-73         6014332         2	RI-PR-00INC-0-NETC-	7.30	55700				6014359	9097-01-INC-73	7/29/2022	CAK	FIELDS POINT WWTP	01	2606	759097 PROV SOILS-FIELDS POINT	683244
9097         01         FELDS PCINT WWTP         CAX         71/6/2022         9097-01-MC-73         601/422         72.2         Pound         Dry Ton         568/0         7.5           9097         01         FELDS PCINT WWTP         CAX         71/6/2022         9097-01-MC-73         601/422         7.6         Pound         Dry Ton         568/0         7.5           9097         01         FELDS PCINT WWTP         CAX         71/6/2022         9097-01-MC-73         601/422         7.6.4         Pound         Dry Ton         568/0         7.5           9097         01         FELDS PCINT WWTP         CAX         71/8/2022         9097-01-MC-73         601/422         7.1.3         Pound         Dry Ton         568/0         8.62           9097         01         FELDS PCINT WWTP         CAX         71/8/2022         9097-01-MC-73         601/432         7.1.3         Pound         Dry Ton         562/0         8.62         7.3           9097         01         FELDS PCINT WWTP         CAX         71/8/2022         9097-01-MC-73         601/433         2.4.8         Pound         Dry Ton         562/0         8.33           9097         01         FELDS PCINT WWTP         CAX         71/2/2022	RI-PR-00INC-0-NETC-	6.91	52760				6014360	9097-01-INC-73	7/29/2022	CAK	FIELDS POINT WWTP	01	9097	759097 PROV SOILS-FIELDS POINT	683246
9097         01         FIELDS PCINT WWTP         CAX         71/6/2022         9097-01-MC-73         601/422         72.21         Pound         Dry Ton         568/0         7.55           9097         01         FIELDS PCINT WWTP         CAX         71/6/2022         9097-01-MC-73         601/422         7.64         Pound         Dry Ton         568/0         7.51           9097         01         FIELDS PCINT WWTP         CAX         71/6/2022         9097-01-MC-73         601/422         2.6.41         Pound         Dry Ton         568/0         7.51           9097         01         FIELDS PCINT WWTP         CAX         71/8/2022         9097-01-MC-73         601/422         2.6.41         Pound         Dry Ton         658/0         8.52           9097         01         FIELDS PCINT WWTP         CAX         71/8/2022         9097-01-MC-73         601/432         7.1.3         Pound         Dry Ton         654/0         8.53           9097         01         FIELDS PCINT WWTP         CAX         71/9/2022         9097-01-MC-73         601/433         2.6.86         Pound         Dry Ton         652/0         8.33           9097         01         FIELDS PCINT WWTP         CAX         71/2/2022	RI-PR-00INC-0-NETC-	6.99	59320				6014355	9097-01-INC-73	7/28/2022	CAK	FIELDS POINT WWTP	01	9097	759097 PROV SOILS-FIELDS POINT	683242
9097         01         FIELDS PCINT WWTP         CAK         7/15/2022         9097-01-INC-73         6014321         27.21         Pound         Dry Ton         5680         7.51           9097         01         FIELDS PCINT WWTP         CAK         7/15/2022         9097-01-INC-73         6014324         26.41         Pound         Dry Ton         5680         7.51           9097         01         FIELDS PCINT WWTP         CAK         7/15/2022         9097-01-INC-73         6014325         26.41         Pound         Dry Ton         5680         6.73           9097         01         FIELDS PCINT WWTP         CAK         7/15/2022         9097-01-INC-73         6014325         25.39         Pound         Dry Ton         5280         6.33           9097         01         FIELDS PCINT WWTP         CAK         7/15/2022         9097-01-INC-73         6014325         27.13         Pound         Dry Ton         6320         6.39           9097         01         FIELDS PCINT WWTP         CAK         7/15/2022         9097-01-INC-73         6014332         26.86         Pound         Dry Ton         5200         6.39           9097         01         FIELDS PCINT WWTP         CAK         7/12/2022         90	RI-PR-00INC-0-NETC-	5.84	49620				6014356	9097-01-INC-73	7/28/2022	CAK	FIELDS POINT WWTP	01	7606	759097 PROV SOILS-FIELDS POINT	683243
9097         01         FIELDS PCINT WMTP         CAK         7/15/2022         9097-01-NIC-73         6014321         27.21         Pound         Dyr         Dyr <thdyr< th=""> <thdyr< th=""> <thdyr< th=""></thdyr<></thdyr<></thdyr<>	RI-PR-00INC-0-NETC-	7.67	52600				6014351	9097-01-INC-73	7/27/2022	CAK	FIELDS POINT WWTP	01	9097	759097 PROV SOILS-FIELDS POINT	683237
9097         01         FELDS PCINT WWTP         CAK         7/15/2022         9097-01.40:73         6014324         27.21         Pound         Dry Ton         56800         7.23           9097         01         FELDS PCINT WWTP         CAK         7/16/2022         9097-01-40:73         6014324         26.41         Pound         Dry Ton         56840         7.21           9097         01         FELDS PCINT WWTP         CAK         7/16/2022         9097-01-40:73         6014325         26.41         Pound         Dry Ton         56840         7.21           9097         01         FELDS PCINT WWTP         CAK         7/16/2022         9097-01-40:73         6014325         25.43         Pound         Dry Ton         5290         6.59           9097         01         FELDS PCINT WWTP         CAK         7/15/2022         9097-01-40:73         6014325         27.13         Pound         Dry Ton         6390         6.59           9097         01         FELDS PCINT WWTP         CAK         7/15/2022         9097-01-40:73         6014333         26.86         Pound         Dry Ton         6300         8.33           9097         01         FELDS PCINT WWTP         CAK         7/15/2022         9097-01-40:7	RI-PR-00INC-0-NETC-	9.39	64380				6014352	9097-01-INC-73	7/27/2022	CAK	FIELDS POINT WWTP	01	9097	759097 PROV SOILS-FIELDS POINT	683241
9097         01         FELDS PCINT WWTP         CAK         7/15/2022         9097-01-INC-73         6014321         27.21         Pound         Dry Ton         S6840         7.02           9097         01         FELDS PCINT WWTP         CAK         7/16/2022         9097-01-INC-73         6014321         26.41         Pound         Dry Ton         S6840         7.21           9097         01         FELDS PCINT WWTP         CAK         7/16/2022         9097-01-INC-73         6014325         26.41         Pound         Dry Ton         S6840         7.21           9097         01         FELDS PCINT WWTP         CAK         7/16/2022         9097-01-INC-73         6014325         26.41         Pound         Dry Ton         S6400         7.21           9097         01         FELDS PCINT WWTP         CAK         7/15/2022         9097-01-INC-73         6014325         Z.13         Pound         Dry Ton         S6400         8.33           9097         01         FELDS PCINT WWTP         CAK         7/15/2022         9097-01-INC-73         6014332         Z.86         Pound         Dry Ton         S6400         8.33           9097         01         FELDS PCINT WWTP         CAK         7/12/2022         9097-	RI-PR-00INC-0-NETC-	8.38	63920				6014349	9097-01-INC-73	7/26/2022	CAK	FIELDS POINT WWTP	01	9097	759097 PROV SOILS-FIELDS POINT	683236
9097         01         FELDS PCINT WWTP         CAX         7/15/2022         9097-01-INC-73         60/4321         27.21         Pound         Dry Ton         51620         7.02           9097         01         FELDS PCINT WWTP         CAX         7/16/2022         9097-01-INC-73         60/4322         26.41         Pound         Dry Ton         5800         7.21           9097         01         FELDS PCINT WWTP         CAX         7/16/2022         9097-01-INC-73         60/4322         26.41         Pound         Dry Ton         58080         6.73           9097         01         FELDS PCINT WWTP         CAX         7/16/2022         9097-01-INC-73         60/4322         26.41         Pound         Dry Ton         50.980         6.73           9097         01         FELDS PCINT WWTP         CAX         7/18/2022         9097-01-INC-73         60/4323         27.13         Pound         Dry Ton         61.420         8.33           9097         01         FELDS PCINT WWTP         CAX         7/18/2022         9097-01-INC-73         60/4332         2.648         Pound         Dry Ton         61.420         8.33           9097         01         FELDS PCINT WWTP         CAX         7/18/2022         9	RI-PR-00INC-0-NETC-	8.08	61680				6014348	9097-01-INC-73	7/26/2022	CAK	FIELDS POINT WWTP	01	9097	759097 PROV SOILS-FIELDS POINT	678571
9097         01         FELDS PCINT WWTP         CAX         7/15/2022         9097-01-INC-73         6014321         27.21         Pound         Dry Ton         56800         7.21           9097         01         FELDS PCINT WWTP         CAX         7/16/2022         9097-01-INC-73         6014322         26.41         Pound         Dry Ton         56800         7.21           9097         01         FELDS PCINT WWTP         CAX         7/16/2022         9097-01-INC-73         6014322         26.41         Pound         Dry Ton         50800         6.73           9097         01         FELDS PCINT WWTP         CAX         7/16/2022         9097-01-INC-73         6014323         26.41         Pound         Dry Ton         50800         6.73           9097         01         FELDS PCINT WWTP         CAX         7/18/2022         9097-01-INC-73         6014323         27.13         Pound         Dry Ton         63540         8.33           9097         01         FELDS PCINT WWTP         CAX         7/18/2022         9097-01-INC-73         6014323         26.86         Pound         Dry Ton         5340         8.62           9097         01         FELDS PCINT WWTP         CAX         7/22/2022         9097	RI-PR-00INC-0-NETC-	7.99	61000				6014350	9097-01-INC-73	7/26/2022	CAK	FIELDS POINT WWTP	01	7606	759097 PROV SOILS-FIELDS POINT	678572
9097         01         FELDS PCINT WWTP         CAX         7/15/2022         9097-01-INC-73         6014321         27.21         Pound         Dry Ton         51620         7.02           9097         01         FELDS PCINT WWTP         CAX         7/16/2022         9097-01-INC-73         6014322         26.41         Pound         Dry Ton         5680         7.21           9097         01         FELDS PCINT WWTP         CAX         7/16/2022         9097-01-INC-73         6014322         26.41         Pound         Dry Ton         5080         6.73           9097         01         FELDS PCINT WWTP         CAX         7/16/2022         9097-01-INC-73         6014322         26.41         Pound         Dry Ton         5098         6.33           9097         01         FELDS PCINT WWTP         CAX         7/18/2022         9097-01-INC-73         6014322         27.13         Pound         Dry Ton         5292         6.99           9097         01         FELDS PCINT WWTP         CAX         7/18/2022         9097-01-INC-73         6014323         26.86         Pound         Dry Ton         5290         6.99           9097         01         FELDS PCINT WWTP         CAX         7/20/2022         9097-01-	RI-PR-00INC-0-NETC-	8.47	62740				6014344	9097-01-INC-73	7/25/2022	CAK	FIELDS POINT WWTP	01	9097	759097 PROV SOILS-FIELDS POINT	678565
9097         01         FIELDS PCINT WWTP         CAK         7/15/2022         9097-01-INC-73         6014321         27.21         Pound         Dry Ton         54520         7.92           9097         01         FIELDS PCINT WWTP         CAK         7/16/2022         9097-01-INC-73         6014322         26.41         Pound         Dry Ton         56840         7.51           9097         01         FIELDS PCINT WWTP         CAK         7/16/2022         9097-01-INC-73         6014322         26.41         Pound         Dry Ton         56840         7.21           9097         01         FIELDS PCINT WWTP         CAK         7/16/2022         9097-01-INC-73         6014323         26.41         Pound         Dry Ton         56840         6.73           9097         01         FIELDS PCINT WWTP         CAK         7/18/2022         9097-01-INC-73         6014323         27.13         Pound         Dry Ton         65400         8.33           9097         01         FIELDS PCINT WWTP         CAK         7/18/2022         9097-01-INC-73         6014323         27.13         Pound         Dry Ton         65400         8.33           9097         01         FIELDS PCINT WWTP         CAK         7/12/2022	RI-PR-00INC-0-NETC-	7.67	56820	_			6014345	9097-01-INC-73	7/25/2022	CAK	FIELDS PCINT WWTP	01	9097	759097 PROV SOILS-FIELDS POINT	678567
9097         01         FIELDS PCINT WWTP         CAX         7/15/2022         9097-01-INC-73         6014321         27.21         Pound         Dry Ton         51620         7.02           9097         01         FIELDS PCINT WWTP         CAX         7/16/2022         9097-01-INC-73         6014324         26.41         Pound         Dry Ton         5680         7.51           9097         01         FIELDS PCINT WWTP         CAX         7/16/2022         9097-01-INC-73         6014322         26.41         Pound         Dry Ton         5080         7.21           9097         01         FIELDS PCINT WWTP         CAX         7/16/2022         9097-01-INC-73         6014323         26.41         Pound         Dry Ton         50980         6.73           9097         01         FIELDS PCINT WWTP         CAX         7/18/2022         9097-01-INC-73         6014323         27.13         Pound         Dry Ton         6390         8.33           9097         01         FIELDS PCINT WWTP         CAX         7/18/2022         9097-01-INC-73         6014332         27.13         Pound         Dry Ton         6340         8.33           9097         01         FIELDS PCINT WWTP         CAX         7/19/2022	RI-PR-00INC-0-NETC-	8.36	61960				6014347	9097-01-INC-73	7/25/2022	CAK	FIELDS POINT WWTP	01	9097	759097 PROV SOILS-FIELDS POINT	678569
9097         01         FIELDS PCINT WWTP         CAX         7/15/2022         9097-01-INC-73         6014321         27.21         Pound         Dry Ton         51620         7.02           9097         01         FIELDS PCINT WWTP         CAX         7/16/2022         9097-01-INC-73         6014324         26.41         Pound         Dry Ton         56840         7.51           9097         01         FIELDS PCINT WWTP         CAX         7/16/2022         9097-01-INC-73         6014325         26.41         Pound         Dry Ton         50980         6.73           9097         01         FIELDS PCINT WWTP         CAX         7/16/2022         9097-01-INC-73         6014325         26.41         Pound         Dry Ton         50980         6.93           9097         01         FIELDS PCINT WWTP         CAX         7/18/2022         9097-01-INC-73         6014325         27.13         Pound         Dry Ton         63240         8.33           9097         01         FIELDS PCINT WWTP         CAX         7/18/2022         9097-01-INC-73         6014332         27.13         Pound         Dry Ton         63240         8.33           9097         01         FIELDS PCINT WWTP         CAX         7/12/2022	RI-PR-00INC-0-NETC-	6.93	51360				6014346	9097-01-INC-73	7/25/2022	CAK	FIELDS POINT WWTP	01	9097	759097 PROV SOILS-FIELDS POINT	678568
9097         01         FIELDS PCINT WWTP         CAX         7/15/2022         9097-01-INC-73         6014321         27.21         Pound         Dry Ton         51620         7.02           9097         01         FIELDS PCINT WWTP         CAX         7/16/2022         9097-01-INC-73         6014321         27.21         Pound         Dry Ton         56840         7.51           9097         01         FIELDS PCINT WWTP         CAX         7/16/2022         9097-01-INC-73         6014322         26.41         Pound         Dry Ton         56840         7.51           9097         01         FIELDS PCINT WWTP         CAX         7/16/2022         9097-01-INC-73         6014323         26.41         Pound         Dry Ton         50980         6.73           9097         01         FIELDS PCINT WWTP         CAX         7/18/2022         9097-01-INC-73         6014330         27.13         Pound         Dry Ton         63540         8.33           9097         01         FIELDS PCINT WWTP         CAX         7/18/2022         9097-01-INC-73         6014330         27.13         Pound         Dry Ton         63540         8.33           9097         01         FIELDS PCINT WWTP         CAX         7/19/2022	RI-PR-00INC-0-NETC-	7.51	57080				6014343	9097-01-INC-73	7/24/2022	CAK	FIELDS POINT WWTP	01	9097	759097 PROV SOILS-FIELDS POINT	678564
9097         01         FIELDS PCINT WWTP         CAK         7/15/2022         9097-01-INC-73         6014321         27.21         Pound         Dry Ton         51620         7.02           9097         01         FIELDS PCINT WWTP         CAK         7/16/2022         9097-01-INC-73         6014324         26.41         Pound         Dry Ton         56840         7.51           9097         01         FIELDS PCINT WWTP         CAK         7/16/2022         9097-01-INC-73         6014322         26.41         Pound         Dry Ton         50980         6.73           9097         01         FIELDS PCINT WWTP         CAK         7/16/2022         9097-01-INC-73         6014322         26.41         Pound         Dry Ton         50980         6.73           9097         01         FIELDS PCINT WWTP         CAK         7/16/2022         9097-01-INC-73         6014322         26.41         Pound         Dry Ton         6320         6.99           9097         01         FIELDS PCINT WWTP         CAK         7/18/2022         9097-01-INC-73         6014332         27.13         Pound         Dry Ton         63240         8.33           9097         01         FIELDS PCINT WWTP         CAK         7/19/2022         <	RI-PR-00INC-0-NETC-	7.61	57900	1.1.1			6014342	9097-01-INC-73	7/24/2022	CAK	FIELDS PCINT WWTP	01	9097	759097 PROV SOILS-FIELDS POINT	678563
9097         01         FIELDS PCINT WWTP         CAK         7/15/2022         9097-01-INC-73         6014321         27.21         Pound         Dry Ton         51620         7.02           9097         01         FIELDS PCINT WWTP         CAK         7/16/2022         9097-01-INC-73         6014324         26.41         Pound         Dry Ton         56840         7.51           9097         01         FIELDS PCINT WWTP         CAK         7/16/2022         9097-01-INC-73         6014322         26.41         Pound         Dry Ton         50840         7.51           9097         01         FIELDS PCINT WWTP         CAK         7/16/2022         9097-01-INC-73         6014325         26.41         Pound         Dry Ton         50980         6.73           9097         01         FIELDS PCINT WWTP         CAK         7/18/2022         9097-01-INC-73         6014325         25.39         Pound         Dry Ton         65200         6.39           9097         01         FIELDS PCINT WWTP         CAK         7/18/2022         9097-01-INC-73         6014323         27.13         Pound         Dry Ton         65400         8.39           9097         01         FIELDS PCINT WWTP         CAK         7/18/2022	RI-PR-00INC-0-NETC-	7.36	55520				6014341	9097-01-INC-73	7/23/2022	CAK	FIELDS PCINT WWTP	01	9097	759097 PROV SOILS-FIELDS POINT	678687
9097         01         FIELDS PCINT WWTP         CAK         7/15/2022         9097-01-INC-73         6014321         27.21         Pound         Dry Ton         51620         7.02           9097         01         FIELDS PCINT WWTP         CAK         7/16/2022         9097-01-INC-73         6014324         26.41         Pound         Dry Ton         56840         7.51           9097         01         FIELDS PCINT WWTP         CAK         7/16/2022         9097-01-INC-73         6014322         26.41         Pound         Dry Ton         56840         7.21           9097         01         FIELDS PCINT WWTP         CAK         7/16/2022         9097-01-INC-73         6014322         26.41         Pound         Dry Ton         50980         6.73           9097         01         FIELDS PCINT WWTP         CAK         7/18/2022         9097-01-INC-73         6014322         27.13         Pound         Dry Ton         63240         8.62           9097         01         FIELDS PCINT WWTP         CAK         7/18/2022         9097-01-INC-73         6014323         27.13         Pound         Dry Ton         64400         8.62           9097         01         FIELDS PCINT WWTP         CAK         7/18/2022	RI-PR-00INC-0-NETC-	7.22	56125				6014339	9097-01-INC-73	7/22/2022	CAK	FIELDS PCINT WWTP	01	9097	759097 PROV SOILS-FIELDS POINT	678700
9097         01         FIELDS PCINT WWTP         CAK         7/15/2022         9097-01-INC-73         6014321         27.21         Pound         Dry Ton         51620         7.02           9097         01         FIELDS PCINT WWTP         CAK         7/16/2022         9097-01-INC-73         6014324         26.41         Pound         Dry Ton         56840         7.51           9097         01         FIELDS PCINT WWTP         CAK         7/16/2022         9097-01-INC-73         6014322         26.41         Pound         Dry Ton         56840         7.51           9097         01         FIELDS PCINT WWTP         CAK         7/16/2022         9097-01-INC-73         6014322         26.41         Pound         Dry Ton         50980         6.73           9097         01         FIELDS PCINT WWTP         CAK         7/16/2022         9097-01-INC-73         6014322         27.13         Pound         Dry Ton         52920         6.99           9097         01         FIELDS PCINT WWTP         CAK         7/18/2022         9097-01-INC-73         6014323         27.13         Pound         Dry Ton         54200         8.83           9097         01         FIELDS PCINT WWTP         CAK         7/19/2022	RI-PR-00INC-0-NETC-	7.75	60260				6014338	9097-01-INC-73	7/22/2022	CAK	FIELDS PCANT WWTP	01	7606	759097 PROV SOILS-FIELDS POINT	678562
9097         01         FIELDS PCINT WWTP         CAK         7/15/2022         9097-01-INC-73         6014321         27.21         Pound         Dry Ton         51620         7.02           9097         01         FIELDS PCINT WWTP         CAK         7/16/2022         9097-01-INC-73         6014324         26.41         Pound         Dry Ton         56840         7.51           9097         01         FIELDS PCINT WWTP         CAK         7/16/2022         9097-01-INC-73         6014322         26.41         Pound         Dry Ton         56840         7.21           9097         01         FIELDS PCINT WWTP         CAK         7/16/2022         9097-01-INC-73         6014323         26.41         Pound         Dry Ton         50980         6.73           9097         01         FIELDS PCINT WWTP         CAK         7/18/2022         9097-01-INC-73         6014320         27.13         Pound         Dry Ton         63240         8.62           9097         01         FIELDS PCINT WWTP         CAK         7/18/2022         9097-01-INC-73         6014320         27.13         Pound         Dry Ton         63240         8.62           9097         01         FIELDS PCINT WWTP         CAK         7/19/2022	RI-PR-00INC-0-NETC-	8.36	65000				6014340	9097-01-INC-73	7/22/2022	CAK	FIELDS POINT WWTP	01	9097	759097 PROV SOILS-FIELDS POINT	678686
9097         01         FIELDS PCINT WWTP         CAK         7/15/2022         9097-01-INC-73         6014321         27.21         Pound         Dry Ton         51620         7.02           9097         01         FIELDS PCINT WWTP         CAK         7/16/2022         9097-01-INC-73         6014324         26.41         Pound         Dry Ton         56840         7.51           9097         01         FIELDS PCINT WWTP         CAK         7/16/2022         9097-01-INC-73         6014322         26.41         Pound         Dry Ton         56840         7.21           9097         01         FIELDS PCINT WWTP         CAK         7/16/2022         9097-01-INC-73         6014322         26.41         Pound         Dry Ton         50980         6.73           9097         01         FIELDS PCINT WWTP         CAK         7/16/2022         9097-01-INC-73         6014323         26.41         Pound         Dry Ton         50980         6.73           9097         01         FIELDS PCINT WWTP         CAK         7/18/2022         9097-01-INC-73         6014323         26.41         Pound         Dry Ton         65100         8.39           9097         01         FIELDS PCINT WWTP         CAK         7/18/2022	RI-PR-00INC-0-NETC-	6.65	51660				6014337	9097-01-INC-73	7/21/2022	CAK	FIELDS POINT WWTP	01	9097	759097 PROV SOILS-FIELDS POINT	678684
9097         01         FIELDS PCINT WWTP         CAK         7/15/2022         9097-01-INC-73         6014321         27.21         Pound         Dry Ton         51620         7.02           9097         01         FIELDS PCINT WWTP         CAK         7/16/2022         9097-01-INC-73         6014324         26.41         Pound         Dry Ton         56840         7.51           9097         01         FIELDS PCINT WWTP         CAK         7/16/2022         9097-01-INC-73         6014322         26.41         Pound         Dry Ton         56840         7.21           9097         01         FIELDS PCINT WWTP         CAK         7/16/2022         9097-01-INC-73         6014322         26.41         Pound         Dry Ton         50980         6.73           9097         01         FIELDS PCINT WWTP         CAK         7/16/2022         9097-01-INC-73         6014323         26.41         Pound         Dry Ton         50980         6.73           9097         01         FIELDS PCINT WWTP         CAK         7/18/2022         9097-01-INC-73         6014323         26.41         Pound         Dry Ton         65100         8.39           9097         01         FIELDS PCINT WWTP         CAK         7/18/2022	RI-PR-00INC-0-NETC-	6.80	54440				6014334	9097-01-INC-73	7/20/2022	CAK	FIELDS POINT WWTP	01	9097	759097 PROV SOILS-FIELDS POINT	678561
9097         01         FIELDS PCINT WWTP         CAK         7/15/2022         9097-01-INC-73         6014321         27.21         Pound         Dry Ton         51620         7.02           9097         01         FIELDS PCINT WWTP         CAK         7/16/2022         9097-01-INC-73         6014321         27.21         Pound         Dry Ton         56840         7.51           9097         01         FIELDS PCINT WWTP         CAK         7/16/2022         9097-01-INC-73         6014322         26.41         Pound         Dry Ton         56840         7.21           9097         01         FIELDS PCINT WWTP         CAK         7/16/2022         9097-01-INC-73         6014322         26.41         Pound         Dry Ton         50840         7.21           9097         01         FIELDS PCINT WWTP         CAK         7/16/2022         9097-01-INC-73         6014323         26.41         Pound         Dry Ton         50980         6.73           9097         01         FIELDS PCINT WWTP         CAK         7/18/2022         9097-01-INC-73         6014323         26.41         Pound         Dry Ton         65100         8.39           9097         01         FIELDS PCINT WWTP         CAK         7/18/2022	RI-PR-00INC-0-NETC-	7.39	59220				6014335	9097-01-INC-73	7/20/2022	CAK	FIELDS POINT WWTP	01	9097	759097 PROV SOILS-FIELDS POINT	678682
9097         01         FIELDS PCINT WWTP         CAK         7/15/2022         9097-01-INC-73         6014321         27.21         Pound         Dry Ton         51620         7.02           9097         01         FIELDS PCINT WWTP         CAK         7/16/2022         9097-01-INC-73         6014324         26.41         Pound         Dry Ton         56840         7.51           9097         01         FIELDS PCINT WWTP         CAK         7/16/2022         9097-01-INC-73         6014322         26.41         Pound         Dry Ton         56840         7.21           9097         01         FIELDS PCINT WWTP         CAK         7/16/2022         9097-01-INC-73         6014322         26.41         Pound         Dry Ton         50840         7.21           9097         01         FIELDS PCINT WWTP         CAK         7/16/2022         9097-01-INC-73         6014323         26.41         Pound         Dry Ton         50980         6.73           9097         01         FIELDS PCINT WWTP         CAK         7/18/2022         9097-01-INC-73         6014323         26.41         Pound         Dry Ton         65100         8.39           9097         01         FIELDS PCINT WWTP         CAK         7/18/2022	RI-PR-00INC-0-NETC-	7.82	58200				6014331	9097-01-INC-73	7/19/2022	CAK	FIELDS POINT WWTP	01	9097	759097 PROV SOILS-FIELDS POINT	674375
9097         01         FIELDS PCINT WWTP         CAK         7/15/2022         9097-01-INC-73         6014321         27.21         Pound         Dry Ton         51620         7.02           9097         01         FIELDS PCINT WWTP         CAK         7/16/2022         9097-01-INC-73         6014321         27.21         Pound         Dry Ton         56840         7.51           9097         01         FIELDS PCINT WWTP         CAK         7/16/2022         9097-01-INC-73         6014322         26.41         Pound         Dry Ton         56840         7.21           9097         01         FIELDS PCINT WWTP         CAK         7/16/2022         9097-01-INC-73         6014322         26.41         Pound         Dry Ton         50980         6.73           9097         01         FIELDS PCINT WWTP         CAK         7/16/2022         9097-01-INC-73         6014323         26.41         Pound         Dry Ton         50980         6.73           9097         01         FIELDS PCINT WWTP         CAK         7/18/2022         9097-01-INC-73         6014323         26.41         Pound         Dry Ton         65100         8.39           9097         01         FIELDS PCINT WWTP         CAK         7/18/2022	RI-PR-00INC-0-NETC-	8.76	65240				6014332	9097-01-INC-73	7/19/2022	CAK	FIELDS POINT WWTP	01	9097	759097 PROV SOILS-FIELDS POINT	674376
9097         01         FIELDS PCINT WWTP         CAK         7/15/2022         9097-01-INC-73         6014321         27.21         Pound         Dry Ton         51620         7.02           9097         01         FIELDS PCINT WWTP         CAK         7/16/2022         9097-01-INC-73         6014321         27.21         Pound         Dry Ton         56840         7.51           9097         01         FIELDS PCINT WWTP         CAK         7/16/2022         9097-01-INC-73         6014322         26.41         Pound         Dry Ton         56840         7.21           9097         01         FIELDS PCINT WWTP         CAK         7/16/2022         9097-01-INC-73         6014322         26.41         Pound         Dry Ton         54600         7.21           9097         01         FIELDS PCINT WWTP         CAK         7/16/2022         9097-01-INC-73         6014323         26.41         Pound         Dry Ton         50980         6.73           9097         01         FIELDS PCINT WWTP         CAK         7/16/2022         9097-01-INC-73         6014323         26.41         Pound         Dry Ton         52920         6.99           9097         01         FIELDS PCINT WWTP         CAK         7/18/2022	RI-PR-00INC-0-NETC-	6.99	52020				6014333	9097-01-INC-73	7/19/2022	CAK	FIELDS PCINT WWTP	01	9097	759097 PROV SOILS-FIELDS POINT	678678
9097         01         FIELDS PCINT WWTP         CAK         7/15/2022         9097-01-INC-73         6014321         27.21         Pound         Dry Ton         51620         7.02           9097         01         FIELDS PCINT WWTP         CAK         7/16/2022         9097-01-INC-73         6014324         26.41         Pound         Dry Ton         56840         7.51           9097         01         FIELDS PCINT WWTP         CAK         7/16/2022         9097-01-INC-73         6014322         26.41         Pound         Dry Ton         56840         7.21           9097         01         FIELDS PCINT WWTP         CAK         7/16/2022         9097-01-INC-73         6014322         26.41         Pound         Dry Ton         54600         7.21           9097         01         FIELDS PCINT WWTP         CAK         7/16/2022         9097-01-INC-73         6014323         26.41         Pound         Dry Ton         50980         6.73           9097         01         FIELDS PCINT WWTP         CAK         7/16/2022         9097-01-INC-73         6014323         26.41         Pound         Dry Ton         52920         6.99           9097         01         FIELDS PCINT WWTP         CAK         7/18/2022	RI-PR-00INC-0-NETC-	8.80	64900				6014328	9097-01-INC-73	7/18/2022	CAK	FIELDS PCINT WWTP	01	9097	759097 PROV SOILS-FIELDS POINT	674372
9097         01         FIELDS PCINT WWTP         CAK         7/15/2022         9097-01-INC-73         6014321         27.21         Pound         Dry Ton         51620         7.02           9097         01         FIELDS PCINT WWTP         CAK         7/16/2022         9097-01-INC-73         6014324         26.41         Pound         Dry Ton         56840         7.51           9097         01         FIELDS PCINT WWTP         CAK         7/16/2022         9097-01-INC-73         6014322         26.41         Pound         Dry Ton         56840         7.21           9097         01         FIELDS PCINT WWTP         CAK         7/16/2022         9097-01-INC-73         6014325         26.41         Pound         Dry Ton         54600         7.21           9097         01         FIELDS PCINT WWTP         CAK         7/16/2022         9097-01-INC-73         6014323         26.41         Pound         Dry Ton         50980         6.73           9097         01         FIELDS PCINT WWTP         CAK         7/16/2022         9097-01-INC-73         6014326         25.39         Pound         Dry Ton         52920         6.99           9097         01         FIELDS PCINT WWTP         CAK         7/18/2022	RI-PR-00INC-0-NETC-	7.05	51940	1000			6014329	9097-01-INC-73	7/18/2022	CAK	FIELDS PCINT WWTP	10	9097	759097 PROV SOILS-FIELDS POINT	674373
9097         01         FIELDS PCINT WWTP         CAK         7/15/2022         9097-01-INC-73         6014321         27.21         Pound         Dry Ton         51620         7.02           9097         01         FIELDS PCINT WWTP         CAK         7/16/2022         9097-01-INC-73         6014324         26.41         Pound         Dry Ton         56840         7.51           9097         01         FIELDS PCINT WWTP         CAK         7/16/2022         9097-01-INC-73         6014322         26.41         Pound         Dry Ton         56840         7.21           9097         01         FIELDS PCINT WWTP         CAK         7/16/2022         9097-01-INC-73         6014325         26.41         Pound         Dry Ton         54600         7.21           9097         01         FIELDS PCINT WWTP         CAK         7/16/2022         9097-01-INC-73         6014325         26.41         Pound         Dry Ton         50980         6.73           9097         01         FIELDS PCINT WWTP         CAK         7/16/2022         9097-01-INC-73         6014323         26.41         Pound         Dry Ton         52920         6.99           9097         01         FIELDS PCINT WWTP         CAK         7/18/2022	RI-PR-00INC-0-NETC-	8.33	61420				6014330	9097-01-INC-73	7/18/2022	CAK	FIELDS POINT WWTP	01	2606	759097 PROV SOILS-FIELDS POINT	674374
9097         01         FIELDS PCINT WWTP         CAK         7/15/2022         9097-01-INC-73         6014321         27.21         Pound         Dry Ton         51620         7.02           9097         01         FIELDS PCINT WWTP         CAK         7/16/2022         9097-01-INC-73         6014324         26.41         Pound         Dry Ton         56840         7.51           9097         01         FIELDS PCINT WWTP         CAK         7/16/2022         9097-01-INC-73         6014322         26.41         Pound         Dry Ton         56840         7.21           9097         01         FIELDS PCINT WWTP         CAK         7/16/2022         9097-01-INC-73         6014325         26.41         Pound         Dry Ton         54600         7.21           9097         01         FIELDS PCINT WWTP         CAK         7/16/2022         9097-01-INC-73         6014325         26.41         Pound         Dry Ton         50980         6.73           9097         01         FIELDS PCINT WWTP         CAK         7/16/2022         9097-01-INC-73         6014323         26.41         Pound         Dry Ton         52920         6.99           9097         01         FIELDS PCINT WWTP         CAK         7/17/2022	RI-PR-00INC-0-NETC-	8.62	63540	2020			6014327	9097-01-INC-73	7/18/2022	CAK	FIELDS POINT WWTP	01	9097	759097 PROV SOILS-FIELDS POINT	674371
9097         01         FIELDS PCINT WWTP         CAK         7/15/2022         9097-01-INC-73         6014321         27.21         Pound         Dry Ton         51620         7.02           9097         01         FIELDS PCINT WWTP         CAK         7/16/2022         9097-01-INC-73         6014324         26.41         Pound         Dry Ton         56840         7.51           9097         01         FIELDS PCINT WWTP         CAK         7/16/2022         9097-01-INC-73         6014322         26.41         Pound         Dry Ton         56840         7.21           9097         01         FIELDS PCINT WWTP         CAK         7/16/2022         9097-01-INC-73         6014322         26.41         Pound         Dry Ton         54600         7.21           9097         01         FIELDS PCINT WWTP         CAK         7/16/2022         9097-01-INC-73         6014325         26.41         Pound         Dry Ton         50980         6.73           9097         01         FIELDS PCINT WWTP         CAK         7/16/2022         9097-01-INC-73         6014323         26.41         Pound         Dry Ton         52920         6.99	RI-PR-00INC-0-NETC-	8.39	66100				6014326	9097-01-INC-73	7/17/2022	CAK	FIELDS POINT WWTP	01	9097	759097 PROV SOILS-FIELDS POINT	672353
9097         01         FIELDS PCINT WWTP         CAK         7/15/2022         9097-01-INC-73         6014321         27.21         Pound         Dry Ton         51620         7.02           9097         01         FIELDS PCINT WWTP         CAK         7/16/2022         9097-01-INC-73         6014324         26.41         Pound         Dry Ton         56840         7.51           9097         01         FIELDS PCINT WWTP         CAK         7/16/2022         9097-01-INC-73         6014322         26.41         Pound         Dry Ton         56840         7.21           9097         01         FIELDS PCINT WWTP         CAK         7/16/2022         9097-01-INC-73         6014322         26.41         Pound         Dry Ton         54600         7.21           9097         01         FIELDS PCINT WWTP         CAK         7/16/2022         9097-01-INC-73         6014325         26.41         Pound         Dry Ton         50980         6.73	RI-PR-00INC-0-NETC-	6.99	52920				6014323	9097-01-INC-73	7/16/2022	CAK	FIELDS POINT WWTP	01	9097	759097 PROV SOILS-FIELDS POINT	672350
9097 01 FIELDS PCINT WWTP CAK 7/15/2022 9097-01-INC-73 6014321 27.21 Pound Dry Ton 51620 7.02 9097 01 FIELDS PCINT WWTP CAK 7/16/2022 9097-01-INC-73 6014324 26.41 Pound Dry Ton 56840 7.51 9097 01 FIELDS PCINT WWTP CAK 7/16/2022 9097-01-INC-73 6014322 26.41 Pound Dry Ton 54600 7.21	RI-PR-00INC-0-NETC-	6.73	50980				6014325	9097-01-INC-73	7/16/2022	CAK	FIELDS PCINT WWTP	01	9097	759097 PROV SOILS-FIELDS POINT	672352
9097 01 FIELDS PCINT WWTP CAK 7/15/2022 9097-01-INC-73 6014321 27.21 Pound Dry Ton 51620 7.02 9097 01 FIELDS PCINT WWTP CAK 7/16/2022 9097-01-INC-73 6014324 26.41 Pound Dry Ton 56840 7.51	RI-PR-00INC-0-NETC-	7.21	54600				6014322	9097-01-INC-73	7/16/2022	CAK	FIELDS PCINT WWTP	01	9097	759097 PROV SOILS-FIELDS POINT	672349
9097 01 FIELDS PCINT WWTP CAK 7/15/2022 9097-01-INC-73 6014321 27.21 Pound Dry Ton 51620 7.02	RI-PR-00INC-0-NETC-	7.51	56840				6014324	9097-01-INC-73	7/16/2022	CAK	FIELDS POINT WWTP	01	7606	759097 PROV SOILS-FIELDS POINT	672351
	RI-PR-00INC-0-NETC-	7.02	51620				6014321	9097-01-INC-73	7/15/2022	CAK	FIELDS POINT WWTP	01	7606	759097 PROV SOILS-FIELDS POINT	672348



435 Williams Ct, Suite 100 Baltimore, MD 21220

Narragansett Bay Commission

Attn: A/P Department One Service Road Providence RI 02905

Bill To

## INVOICE

Customer	Date	Doc No.
70-NBC110	8/10/2022	31905

	Joyce	V
M	E-MA	2
31	4515	- J
103	2264	

				4			
Terms	Due D	ate PO	#	Project			an an a sein
Net 30	9/9/2022	2 3737	93 (BP JULY 2022)	008365 750000	PROV SOIL-BUC	KLIN POINT	
Plant		Quantity	Description		UOM	Rate	Amount
BUCKLIN POI	INT WWTP	9.76	WATERBURY CAKE DI	SPOSAL	Dry Ton	0.00	0.00
BUCKLIN POI	INT WWTP	144.38	WOONSOCKET CAKE I	DISPOSAL	Dry Ton	0.00	0.00
BUCKLIN PO	INT WWTP	154.13	CAKE DISPOSAL TOTA	L	Dry Ton	533.65	82,251.47
BUCKLIN PO	INT WWTP	17.13	WOONSOCKET LIQUIE	DISPOSAL	Dry Ton	533.65	9,141.42
		1	1		1	1	1

47 53480

Invoice Total	\$91,392.89	

Please note new remittance info below:

Remit To Synagro Technologies, Inc PO BOX 1367 Albany, NY 12201-1367

Finance Charges will be applied to Past Due Invoices, For more information please contact Tonya Hoffman at 410-537-6154 or email at thoffman@synagro.com.

Account Statement					
Current	1-30 Days	31-60 Days	61-90 Days	Over 90 Days	Acct Balance
91,392.89	0.00	0.00	0.00	0.00	\$91,392.89

	584.21	TOTAL:			62.65	% SOLIDS AVG:	05 %						3 SCUM LOADS TOTAL	
	28.38	9500									1			occo
RI-PR-00INC-0-NETC-	12.60	4000	Dry Ton	Gallon	75.55	118	9097-01-INC-SCUM	7/25/2022		FIELDS POINT WWTP	2 2	2606 7606	759097 PROV SOILS-FIELDS POINT	670649
RI-PR-00INC-0-NETC-	14.25	1000	Dry Ton	Gallon	26.45	115	9097-01-INC-SCUM			FIELDS POINT WWTP	2 2	9097	759097 PROV SOILS-FIELDS POINT	671547
	584.21	TOTAL:	1		25.99	% SOLIDS AVG:	OS %						81 CAKE LOADS TOTAL	
													T LONG - CHINE - MINING - 10 INC.	
RI-PR-OLFIL-O-RIRC-	4.73	36720	Dry Ton _	Pound	25.75	6014336	9097-01-DISP	7/21/2022	CAK	FIELDS POINT WWTP	01	9097	1 I DAD - CAKE - RIRRC - TOTAL:	683023
	227.70	4239645										OTALS:	75 LOADS - CAKE - WOONSOCKET - TOTALS:	
KI-PR-OUINC-O-INETC-	7.21	54660	Dry Ion_	Pound	26.38	6014363	9097-01-INC-73	7/31/2022	CAK	FIELDS POINT WWTP	01	9097	759097 PROV SOILS-FIELDS POINT	680763
RI-PR-00INC-0-NETC-	7.99	55820	Dry Ton	Pound	28.61	6014362	9097-01-INC-73	7/30/2022	CAK	FIELDS POINT WWTP	01	9097	759097 PROV SOILS-FIELDS POINT	683251
RJ-PR-00INC-0-NETC-	9.14	63920	Dry Ton	Pound	28.61	6014361	9097-01-INC-73	7/30/2022	CAK	FIELDS POINT WWTP	01	9097	759097 PROV SOILS-FIELDS POINT	683247
RI-PR-00INC-0-NETC-	7.30	55700	Dry Ton	Pound	26.2	6014359	9097-01-INC-73	7/29/2022	CAK	FIELDS POINT WWTP	01	9097	759097 PROV SOILS-FIELDS POINT	683244
RI-PR-00INC-0-NETC-	6.91	52760	Dry Ton	Pound	26.2	6014360	9097-01-INC-73	7/29/2022	CAK	FIELDS POINT WWTP	01	9097	759097 PROV SOILS-FIELDS POINT	683246
RI-PR-00INC-0-NETC-	6.99	59320	Dry Ton	Pound	23.55	6014355	9097-01-INC-73	7/28/2022	CAK	FIELDS POINT WWTP	01	9097	759097 PROV SOILS-FIELDS POINT	683242
RI-PR-00INC-0-NETC-	5.84	49620	Dry Ton	Pound	23.55	6014356	9097-01-INC-73	7/28/2022	CAK	FIELDS POINT WWTP	01	1000	759027 FROM SOILS-FIELDS FORM	10700
RI-PR-00INC-0-NETC-	7.67	52600	Dry Ton	Pound	29.16	6014351	9097-01-INC-73	7/27/2022	CAK	FIELDS POINT WWTP	2 2	9097	759097 FROM SOILS-FIELDS POINT	147000
RI-PR-00INC-0-NETC-	9.39	64380	Dry Ton		29.16	6014352	9097-01-INC-73	7/27/2022	CAK	FIELDS POINT WWTP	2 ;	2606	759097 FROM SOILS-FIELDS FOINT	002200
RI-PR-00INC-0-NETC-	8.38	63920	Dry Ton		26.21	6014349	9097-01-INC-73	7/26/2022	CAK	FIFIDS POINT WWTP	10	1605	759097 PROV SOILS-FIELDS POINT	1/58/9
RI-PR-00INC-0-NETC-	8.08	61680	Dry Ton	Pound	26.21	6014348	9097-01-INC-73	7/26/2022	CAK	FIELDS POINT W/WTP	0, 01	1606	759097 PROV SOILS-HELDS POINT	678572
RI-PR-00INC-0-NETC-	7.99	61000	Dry Ton	Pound	26.21	6014350	9097-01-INC-73	7/26/2022	CAK	FIELDS POINT WWTP	2 2	7606	759097 PROV SOILS-FIELDS POINT	678565
RI-PR-00INC-0-NETC-	8.47	67740	Dry Ton	Pound	26.99	601/13/13	9097-01-INC-73	7/25/2022	CAK	FIELDS POINT WWTP	01	2005	759097 PROV SOILS-FIELDS POINT	678567
RI-PR-OUNC-O-NETC-	8.36	61960	Dry Ion	Pound	26.99	6014347	9097-01-INC-73	7/25/2022	CAK	FIELDS POINT WWTP	01	9097	759097 PROV SOILS-FIELDS POINT	678569
RI-PR-00INC-0-NETC-	6.93	51360	Dry Ton	Pound	26.99	6014346	9097-01-INC-73	7/25/2022	CAK	FIELDS POINT WWTP	01	9097	759097 PROV SOILS-FIELDS POINT	678568
RI-PR-00INC-0-NETC-	7.51	57080	Dry Ton	Pound	26.3	6014343	9097-01-INC-73	7/24/2022	CAK	FIELDS POINT WWTP	01	9097	759097 PROV SOILS-FIELDS POINT	678564
RI-PR-00INC-0-NETC-	7.61	57900	Dry Ton	Pound	26.3	6014342	9097-01-INC-73	7/24/2022	CAK	FIELDS POINT WWTP	01	9097	759097 PROV SOILS-FIELDS POINT	678563
RI-PR-00INC-0-NETC-	7.36	55520	Dry Ton	Pound	26.51	6014341	9097-01-INC-73	7/23/2022	CAK	FIELDS POINT WWTP	01	9097	759097 PROV SOILS-FIELDS POINT	678687
RI-PR-00INC-0-NETC-	7.22	56125	Dry Ton	Pound	25.73	6014339	9097-01-INC-73	7/22/2022	CAK	FIELDS POINT WWTP	21	9097	759097 PROV SOILS-FIELDS POINT	678700
RI-PR-00INC-0-NETC-	7.75	60260	Dry Ton		25.73	6014338	9097-01-INC-73	7/22/2022	CAK	FIELDS POINT WWTP	01 01	7606	759097 PROV SOILS-FIELDS POINT	679563
RI-PR-00INC-0-NETC-	8.36	65000	Dry Ton		25.73	6014340	9097-01-INC-73	7/22/2022	CAK	FIELDS POINT WWTP	1 1	1606	759097 PROV SOILS FIELDS POINT	678684
RI-PR-00INC-0-NETC-	6.65	51660	Dry Ton	Pound	25.75	6014337	9097-01-INC-73	7707/07/1	CAK	FIELDS POINT WWTP	2 9	7606	759097 PROV SOILS-FIELDS POINT	678561
RI-PR-00INC-0-NETC-	6.80	54440	Dry Ton	Pound	24.97	6014335	9097-01-INC-73	7/20/2022	CAK	FIELDS POINT WWTP	01	2606	759097 PROV SOILS-FIELDS POINT	678682
RI-PR-UUINC-U-INETC-	7.82	58200	Dry Ton	Pound	26.86	6014331	9097-01-INC-73	7/19/2022	CAK	FIELDS POINT WWTP	01	9097	759097 PROV SOILS-FIELDS POINT	674375
RI-PR-00INC-0-NETC-	8.76	65240	Dry Ton	Pound	26.86	6014332	9097-01-INC-73	7/19/2022	CAK	FIELDS POINT WWTP	01	9097	759097 PROV SOILS-FIELDS POINT	674376
RI-PR-00INC-0-NETC-	6.99	52020	Dry Ton	Pound	26.86	6014333	9097-01-INC-73	7/19/2022	CAK	FIELDS POINT WWTP	01	7606	759097 PROV SOILS-FIELDS POINT	678678
RI-PR-00INC-0-NETC-	8.80	64900	Dry Ton	Pound	27.13	6014328	9097-01-INC-73	7/18/2022	CAK	FIELDS POINT WWTP	01	9097	759097 PROV SOILS-FIELDS POINT	674372
RI-PR-00INC-0-NETC-	7.05	51940	Dry Ton	Pound	27.13	601,4329	9097-01-INC-73	7/18/2022	CAK	FIELDS POINT WWTP	01	9097	750007 PROVISOILS FIELDS POINT	67/272
RI-PR-00INC-0-NETC-	8.33	61420	Dry Ton	Pound	27.13	601.4330	9097-01-INC-73	7/18/2022	CAK	FIELDS POINT WWTP	01	2606	759097 PROV SOILS-FIELDS FOINT	674371
RI-PR-00INC-0-NETC-	8.62	63540	Dry Ton	Pound	27.13	6014327	9097-01-INC-73	7/18/2022	CAK	EIEI DS POINT WWTP	3 5	1000	759097 PROV SOILS-FIELDS FOINT	6/2355
RI-PR-00INC-0-NETC-	8.39	66100	Dry Ton	Pound	25.39	6014326	9097-01-INC-73	7/17/2022	CAK	FIELDS POINT WWIT	2 2	7606	759097 PROV SOILS-HELDS POINT	672350
RI-PR-00INC-0-NETC-	6.99	52920	Dry Ton	Pound	26.41	6014323	9097-01-INC-73	7/16/2022		FIELDS POINT WWITP		7606	759097 PROV SOILS-FIELDS POINT	672352
RI-PR-00INC-0-NETC-	6.73	50980	Dry Ton	Pound	26.41	6014325	9097-01-INC-73	7/16/2022	CAR	FIELDS POINT WWTP	01	7606	759097 PROV SOILS-FIELDS POINT	672349
RI-PR-00INC-0-NETC-	7.21	54600	Dry Ton	Pound	10 36	CCENTUS	0007-01-INIC-72	CCUCI JHE	240		2	2		
		00010	the kin	- Control	20.71	17CHTOD	CI-JAN-TO-/GOG	7707/01/1	CAN	FIELDS PUTINT WWWTP	UI	/606	759097 PROV SOILS-FIELDS POINT	672351

Plant Plant Name 2 BUCKLIN PONIT WWTF 02 BUCKLIN PONIT WWTF
BUCKLIN POINT BUCKLIN POINT BUCKLIN POINT BUCKLIN POINT
02 BUCKLIN POINT WWTF 02 BUCKLIN POINT WWTF 02 BUCKLIN POINT WWTF
02 BUCKLIN POINT WWTF 02 BUCKLIN POINT WWTF 02 BUCKLIN POINT WWTF
02 BUCKLIN POINT WWIF 02 BUCKLIN POINT WWIF 03 BLICKLIN POINT WWIF
POINT 9097 02 BUCKLIN POINT WWTF POINT 9097 02 BUCKLIN POINT WWTF RY - TOTALS:
02 BUCKLIN POINT WWTF 02 BUCKLIN POINT WWTF 02 BUCKLIN POINT WWTF
02 BUCKLIN POINT WWITH 02 BUCKLIN POINT WWITH 02 BUCKLIN POINT WWITH
02 BUCKLIN POINT WWIT
02 BUCKLIN POINT WWTF 02 RUCKLIN POINT WWTF
02 BUCKLIN POINT WWTF 02 BUCKI IN POINT WWTF
02 BUCKLIN POINT WWTF
120020
9097 02 BUCKLIN POINT WWTF - TOTALS:

TOTAL: 154.13

% SOLIDS AVG: 22.35

26 CAKE LOADS TOTAL



435 Williams Ct, Suite 100 Baltimore, MD 21220

## INVOICE

Customer	Date	Doc No.
70-NBC110	9/8/2022	32615

Bill To Narragansett E Attn: A/P Dep One Service R Providence RI	oartment oad	sion							
Terms	Due Da	ate PO ;	#		Project				na: demonda
Net 30	10/8/202	2 37375	3 (BP AUG	2022)	008365 750000 PROV	SOIL	-BUCKL	IN POINT	
Plant BUCKLIN POIN	T WWTP	Quantity 145.41	Description WOONSOCK		POSAL	UO Dry 1		Rate 0.00	Amount 0.00
BUCKLIN POIN BUCKLIN POIN BUCKLIN POIN	T WWTP	12.95 158.35 7.03		SAL TOTAL		Dry 1 Dry 1 Dry 1	Fon	0.00 533.65 533.65	0.00 84,503.48 3,751.56
		PO # 37 Grun 6	5		Vioue RECEIVED		Invoic	e Total	\$88,255.04
Please note ne	w remittance		רי		SEP - 8 2022			l	
Remit To Synagro Techno PO BOX 1367 Albany, NY 122				A	CCOUNTING	à			

Finance Charges will be applied to Past Due Invoices, For more information please contact Tonya Hoffman at 410-537-6154 or email

Account Statement					
Current	1-30 Days	31-60 Days	61-90 Days	Over 90 Days	Acct Balance
88,255.04	0.00	0.00	0.00	0.00	\$88,255.04

					2.14	SAVG:	% SOLID					LIQUID LOADS TOTAL	9 LIQUID
	7.03	78900							ļ		ľs:	9 LIQUID LOADS - WOONSOCKET - TO	9 LIQUID LOA
RI-PR-00INC-0-NETC-	0.71	8700	Dry Ton	Gallon	1.95	6012561	9097-02-INC2-73	8/28/2022		BUCKLIN POINT WWTF	20 2000		
RI-PR-00INC-0-NETC-	0.73	0000	Dry Ton	Gallon	1 95	601624F	0007_02_INC2_73		5	BUCKLIN POINT WWYTE			
RI-PR-00INC-0-NETC-	0.73	0006	Dry Ton	Gallon	1 05	6016207	9097-02-INC2-73			BUCKLIN POINT WWIT			
RI-PR-00INC-0-NETC-	0.91	8700	Dry Ton	Gallon	5.0	6046385	9007 02 INC2 73			BUCKLIN POINT WWY IF			701144 750000 PROV
RI-PR-00INC-0-NETC-	0.91	8700	Dry Ton	Gallon	2 1 1	G01020+	9097-02-INC2-73			BUCKLIN POINT WWY IF			
RI-PR-00INC-0-NETC-	0.91	8700	Dry Ton	Gallon	0 74	6046384	0007 00 INCO 70			BUCKLIN POINT WWY IF			
RI-PR-00INC-0-NETC-	0.71	8700	Dry Ton	Gallon	1.90	6016102	0007 02 INC2-73		50	BUCKLIN POINT WWITE	20 2606		
RI-PR-00INC-0-NETC-	0.71	8700	Dry Ton	Gallon	1.95	6018163	9097-02-INC2-73		LIQ	BUCKLIN POINT WWTF			701134 750000 PROV
	#####	TOTAL DT'S:	TOT		22.88	S AVG:	% SOLID					LOADS TOTAL	26 CAKE
	12.90	UQUZLL									- TOTALS:	2 CAKE LOADS - OUTSIDE DISPOSAL - TOTALS:	
RI-PR-OLFIL-0-RIRC-	1.35	61860	Dry Ton	Pound	23.75	6015072	9097-02-DISP2	8/23/2022	CAK	BUCKLIN POINT WWTF	9097 02		
RI-PR-OLFIL-0-RIRC-	5.60	50200	Dry Ton	Pound		6015064	9097-02-DISP2	8/12/2022	CAK	BUCKLIN POINT WWTF	9097 02	750000 PROV SOIL-BUCKLIN POINT 9	691932 750000 PROV
	140.41	12/1430									TALS:	24 CAKE LOADS - WOONSOCKET - TOTALS:	24 CAKE LOA
	145 11	4974400	DIY IVII	Found	23.03	6700100	9097-02-INC-73	8/31/2022	CAK	BUCKLIN POINT WWIF	9097 02	750000 PROV SOIL-BUCKLIN POINT 9	710122 750000 PROV
RI-PR-00INC-0-NETC-	л. л	55080	Day Ton	Dound	23.13	012070	9097-02-INC-73		CAK	BUCKLIN POINT WWTF			704183 750000 PROV
BI-DB-00INC-0-NETC-	2000	60700	Dry Ton		24.04	0010070	C-1-01-70-1606		CAK	BUCKLIN POINT WWITE	9097 02	750000 PROV SOIL-BUCKLIN POINT 9	704182 750000 PROV
RI-PR-00INC-0-NETC-	6 56	54580	Dry Ton	Pound	23.11	6015075	9097-02-INC-73		CAK	BUCKLIN POINT WWTF			701279 750000 PROV
BI-BB-DUNC-D-NETC-	5.00	54360	De Ton		0.02	00100/4	9097-02-INC-73		CAK		9097 02	750000 PROV SOIL-BUCKLIN POINT 9	701288 750000 PROV
RI-PR-00INC-0-NETC-	6 24	53005	Day Ton	Dound	24.42	6045074	9097-02-INC-73		CAK				701287 750000 PROV
RIPR_00INC_0_NETC-	6.42	20040	Dry Ton	Pound	24.34	0015077	9097-02-INC-73		CAK			750000 PROV SOIL-BUCKLIN POINT 9	695824 750000 PROV
RI-PR-DOINC-D-NETC-	6 77	55640	Dry Ton	Poulid		GOLCUOR BOLCOOR	9097-02-INC-73		CAK		9097 02	750000 PROV SOIL-BUCKLIN POINT 9	695823 750000 PROV
RI-PR-00INC-0-NETC-	л. Л.	570600	Day Ton	Pound		6015070	9097-02-INC-73		CAK			750000 PROV SOIL-BUCKLIN POINT 9	
DI DE DOINC-D-NETC-	n 75	54940	Dry Ion	Pound		6015068	9097-02-INC-73	0.3,8	CAK		9097 02	750000 PROV SOIL-BUCKLIN POINT 9	693990 750000 PROV
RI-FR-UNINC-D-NETC-	6.13	52140	Dry Ion	Pound		6015067	9097-02-INC-73	0.00	CAK	BUCKLIN POINT WWTF	9097 02	POINT	
DI DD. MINC O-NETC	50.9 20.03	00000	Dry Ion	Pound		6015066	9097-02-INC-73	0.818	CAK	BUCKLIN POINT WWTF	9097 02	POINT	
BI BB DOINC O NETC	0,10	40100	Dry Ion			6015065	9097-02-INC-73		CAK	BUCKLIN POINT WWTF	9097 02	POINT	
RI-PR-UUINC-D-NETC-	n 0./0	60480	Dry Ion			6015063	9097-02-INC-73	0.000	CAK	BUCKLIN POINT WWTF		POINT	
RI-PR-UNING-U-INETC	0.07	54000	Dry Ion		22.48	6015062	9097-02-INC-73	8/10/2022	CAK	BUCKLIN POINT WWITE	9097 02	POINT	
RI-PR-UDINC-U-NETC	0.20	55680	Dry Ion	Pound		6015061	9097-02-INC-73	8/8/2022	CAK	BUCKLIN POINT WWTF		POINT	
RI-PR-00INC-0-INETC	0.40	57700	Dry Ion	Pound		6015060	9097-02-INC-73	8/7/2022	CAK	BUCKLIN POINT WWTF	9097 02	POINT	
RI-PR-UDING O NETC	4.00	42700	Dry Ion	Pound		6015059	9097-02-INC-73		CAK	BUCKLIN POINT WWTF	9097 02	POINT	
BI DE COINC O NETO	0.41	0700	UN ION	Pound		6015058	9097-02-INC-73		CAK	BUCKLIN POINT WWTF	9097 02		
BI BE MINC O NETC	6.21	67660	DIV ION	Pound		6015056	9097-02-INC-73	0.107	CAK	BUCKLIN POINT WWTF	9097 02		688472 750000 PROV
RIPPININC O-NETC	0.90	DOCCC	Dry Ton	Pound		6015057	9097-02-INC-73		CAK	BUCKLIN POINT WWTF	9097 02	750000 PROV SOIL-BUCKLIN POINT 9	688473 750000 PROV
	E 00	LOULU	DIY IVII			CCUCLUG	909/-02-INC-/3		CAK	BUCKLIN POINT WWITE	9097 02	750000 PROV SOIL-BUCKLIN POINT 9	687355 750000 PROV
RI-PR-00INC-0-NETC-	2 98	06500	Dry Ton			CONCIDENCE	909/-02-INC-/3		CAK	BUCKLIN POINT WWIF	9097 02	750000 PROV SOIL-BUCKLIN POINT 9	687353 750000 PROV
RIPR-00INC-0-NETC-	6 04	54780	Dry Ton			6015054	9097-02-INC-73		CAK	BUCKLIN POINT WWTF	9097 02	750000 PROV SOIL-BUCKLIN POINT 9	687354 750000 PROV
Where Applied	duantity	Net weight	(Billing)	MON	10	Ticket#	Billing Item Code		Type	Plant Name	RMS# Plant	Project R	io i
Without Applied	Billing		MON	Ticket	1% Solid	The second second	A REAL PROPERTY AND	Uate	sindle	A REAL PROPERTY AND IN COMPANY	110 1 000 00		internal
01020	IIVV #												PROJ: 750000
20645						ORI	AUGUST 2022 LUAD REP	JGUST 202	AL			TNIC	<b>NBC - BUCKIN POINT</b>
70-NRC110	CIIST #												



435 Williams Ct, Suite 100 Baltimore, MD 21220

## INVOICE

Customer	Date	Doc No.
70-NBC110	9/8/2022	32656

Bill To Narragansett Ba Attn: A/P Depa One Service Ro Providence RI (	artment ad	on					
Terms	Due Da	te PO #	‡	Project			
Net 30	10/8/2022	37312	1 (FP AUG 2022)	008364 759097 PF	ROV SOILS-FIEL	DS POINT	
Plant		Quantity	Description		UOM	Rate	Amount
FIELDS POINT W	WTP	313.89	WOONSOCKET CAKE DI	SPOSAL	Dry Ton	0.00	0.00
FIELDS POINT W	WTP	260.21	WATERBURY CAKE DISP	POSAL	Dry Ton	0.00	0.00
FIELDS POINT W	WTP	574.11	FIELDS POINT - CAKE DI	ISPOSAL TOTAL:	Dry Ton	533.65	306,373.80
FIELDS POINT W	WTP	26.7	FIELDS POINT - LIQUID	SCUM DISPOSAL	Dry Ton	533.65	14,248.46

VESTACA-46/53480

RECEIVED

Invoice Total

\$320,622.26

SEP - 8 2022

Please note new remittance info below:

Synagro Technologies, Inc PO BOX 1367	whare To	choologios In
FU BUX 130/	D POY 1	267
Albany, NY 12201-1367	U BUA IS	10004 4067

	~ ~		-		-
0.01	$\sim$	11 I N	ITI	P. 11	
AC	$\mathbf{u}\mathbf{u}$	U		1 / /	G

(FRN 632333 .

Finance Charges will be applied to Past Due Invoices, For more information please contact Tonya Hoffman at 410-537-6154 or email

Account Statement					
Current	1-30 Days	31-60 Days	61-90 Days	Over 90 Days	Acct Balance
408,877.30	0.00	0.00	0.00	0.00	\$408,877.30

6867336 6867336 68687336 687686 6877868 6877868 6877868 6877868 687281 6897211 6897212 6897212 6897212 6897212 689731 689731 689731 689731 689731 689731 689731 689731 689741 689731 689731 689741 689732 691192 691175 691175 691172 691202 691202 691202 691212 691212 691774 691776 692911 69217765	internat ID 686467	NBO
	and the second se	NBC - FIELDS POINT PROJ: 759097
759097 PROV 759097	097 PR	LDS P 9097
759097 PROV SOILS-FIELDS 759097 PROV SOILS-FIELDS	Project 759097 PROV SOILS-FIELDS	OINT
SOILS-FIELDS SOILS-FIELDS	ct S-FIELD	
759097 PROV SOILS-FIELDS POINT 759097 PROV SOILS-FIELDS POINT		
9097 9097 9097 9097 9097 9097 9097 9097		
222222222222222222222222222222222222222	Pint	
FIELDS FIELDS	Plant N ime	
FIELDS POINT WWTF FIELDS POINT WWTF	Plant Nume	
WWWTE WWWTE WWWTE WWWTE WWWTE WWWTE WWWTE WWWTE WWWTE WWWTE WWWTE WWWTE WWWTE WWWTE WWWTE WWWTE WWWTE	WWTF	
CARK CARK CARK CARK CARK CARK CARK CARK	Type	AL
8/2/2022 8/2/2022 8/4/2022 8/4/2022 8/4/2022 8/4/2022 8/1/2022 8/1/2022 8/1/2022 8/10/2022 8/10/2022 8/10/2022 8/10/2022 8/10/2022 8/10/2022 8/10/2022 8/10/2022 8/11/2022 8/12/	Londed 8/1/2022	AUGUST 2022 LOAD REPORTS
9097- 9097-	Billing	)22 LO
9097-01-INC-71 9097-01-INC-71	B lling Item Code	AD RE
		PORT
	л со	S
	Actual 27.28	
Pound Pound	UOM Pound	
Dry Ton Dry Ton	(Billing) Dry Ton	
	N	
42060 47800 47800 47520 46520 47520 46520 339160 331860 445720 445720 445720 33670 33670 33670 33670 33670 33670 33670 33670 33670 33670 336800 337720 36280 34180 332268 332268 332268 332268 332268 332268 336200 44720 33620 447200 447200 4474		-
	Guantity 5.58 6.91	CUST #: INV #:
СТ-NH СТ-NH	CT-NH-	70
CT-NH-00INC-0-WATB CT-NH-00INC-0-WATB	Where Applied CT-NH-00INC-0-WATE- CT-NH-00INC-0-WATE-	70-NBC110 32656
CT-NH-DOINC-0-WATB- CT-NH	led -WATB-	110

					75.00	S AVG:	% SOLIDS AVG:						2 LIQUID LOADS TOTAL
RI-PR-00INC-0-NETC-	11.56 15.15 26.70	4000 4500 <b>8500</b>	Dry Ton Dry Ton	Gallon Gallon	69.28 80.72	119 120	8/17/2022 9097-01-INC-SCUM 8/31/2022 9097-01-INC-SCUM	8/17/2022 8/31/2022		FIELDS POINT WWTF FIELDS POINT WWTF	.s. 01	Г 9097 Г 9097 - ТОТАL	694007 759097 PROV SOILS-FIELDS POINT 9097 704284 759097 PROV SOILS-FIELDS POINT 9097 2 SCUM LOADS - WOONSOCKET - TOTALS:
	574.11	TOTAL DT'S:	TOT		25.8	S AVG:	% SOLIDS						94 CAKE LOADS TOTAL
	010.00	10144										ALS:	46 LOADS - WOONSOCKET - TOTALS:
- KI-PK-UUINC-0-IVE I C-	242 80	02886	Dry Ion _	Pound	21.1	6017055	9097-01-INC-73	8/31/2022	CAK	FIELDS POINT WWTF	01	7606 1	704205 759097 PROV SOILS-FIELDS POINT
RI-PR-00INC-0-NETC-	6.13	58120	Dry Ton	Pound	21.1	6017056		8/31/2022	CAK	FIELDS POINT WWTF	2		759097 PROV SOILS-FIELDS
RI-PR-00INC-0-NETC-	6.24	57960	Dry Ton	Pound	21.54	6017053	9097-01-INC-73	8/30/2022	CAK	FIELDS POINT WW/TF	01		759097 PROV SOILS-FIELDS
RI-PR-00INC-0-NETC-	6.23	57840	Dry Ton	Pound	21.54	6017054		8/30/2022			2		759097 PROV SOILS-FIELDS
RI-PR-00INC-0-NETC-	5.79	53780	Dry Ton	Pound	21.54	6017052		8/30/2022		FIELDS POINT WW/TF	9		759097 PROV SOILS-FIELDS
RI-PR-00INC-0-NETC-	6.23	57560	Dry Ton	Pound	21.65	6017051		8/29/2022			2 2		704201 759097 PROV SOILS-FIELDS POINT
RI-PR-00INC-0-NETC-	6.85	63300	Dry Ton	Pound	21.65	6017050		8/29/2022			2 2		701287 750007 PROV SOILS-FIELDS FOINT
RI-PR-00INC-0-NETC-	5.76	52260	Drv Ton	Pound	22.04	6017049		8/28/2022		FIELDS FOUNT WWTF	2 2	T 0007	750007 DBOV COIL & FIELDS
RI-PR-00INC-0-NETC-	6.95	60840	Dry Ton	Pound	22.83	6017047		8/07/2022	CAK	FIELDS POINT WWTF	2 5		750007 PROV SOILS-FIELLIS
RI-PR-00INC-0-NETC-	7.37	64540	Dry Ton	Polind	20.02	A017048	0007 01 INC 73	270710710			2 9		759097 PROV SOILS-FIELDS
RI-PR-00INC-0-NETC-	7.00	46731	Dry Ton	Pound	20.05	R017045		770710710		FIELDS POINT WWATE	2 9		75909/ PROV SOILS-FIELDS
RI-PR-00INC-0-NETC-	7.00	46731	Dry Ton	Pound	20.10	6017044		2202/02/0			2 9		759097 PROV SOILS-FIELDS
RI-PR-00INC-0-NETC-	7 19	46731	Day Ton	Pound	30.78	G047044		0/202/022		FIELDS POINT WWY IF	2 9		759097 PROV SOILS-FIELDS
RI-PR-00INC-0-NETC-	7.19	46731	Dry Ton	Pound	30.78	R017042		270712710					759097 PROV SOILS-FIELDS
RI-PR-00INC-0-NETC-	7.61	49420	Day Ton	Pound	20.78	GU17041		0/24/2022		FIELDS POINT WWY IF			759097 PROV SOILS-FIELDS
RI-PR-00INC-0-NETC-	8.31	53140	Dry Ton	Pound	21 28	R017044		220214210			2 9		75909/ PROV SOILS-FIELDS
RI-PR-00INC-0-NETC-	6.70	42820	Dry Ton	Pound	24 28	B017030		8/23/2022	1				759097 PROV SOILS-FIELDS
DI DE MUNC-O-NETC-	0.3/	02400	Dry Ton	Pound	26.81	601/035		8/23/2022		FIELDS POINT WWITE	01	T 9097	698583 759097 PROV SOILS-FIELDS POINT
REPR-DOINC-0-NETC-	20.1	00000	Dry Ton	Pound	24.76	6017033		8/22/2022					759097 PROV SOILS-FIELDS
RI-PR-00INC-0-NETC	6.82	55100	Dry Ton	Pound	24.76	6017034		8/22/2022			01	T 9097	
RI-PR-00INC-0-NETC-	6.31	48800	Dry Ton	Pound	25.87	6017031		8/21/2022					759097 PROV SOILS-FIELDS
RI-PR-00INC-0-NETC-	5.65	43660	Dry Ton	Pound	25.87	6017032		8/21/2022				÷.	759097 PROV SOILS-FIELDS
RI-PR-00INC-0-NETC-	5.18	42660	Dry Ton	Pound	24.3	6017030		8/20/2022					759097 PROV SOIL S-FIEI DS
RI-PR-00INC-0-NETC-	5.96	49040	Dry Ton	Pound	24.3	6017029		8/19/2022					
RI-PR-00INC-0-NETC-	7.09	58380	Dry Ton	Pound	24.3	6017028		8/19/2022					750007 PROV SOILS-FIELDS
RI-PR-00INC-0-NETC-	7.14	57000	Dry Ton	Pound	25.05	6017026		8/18/2022			2 2	T anar	
RI-PR-00INC-0-NETC-	5.49	43860	Dry Ton	Pound	25.05	6017025		R/18/2022	CAK	FIELDS POINT WWTF	2 5		759097 PROV SOILS-FIELDS
RI-PR-00INC-0-NETC-	6.86	54740	Dry Ton	Pound	25.70	R017024	0007 01 INC 73	22021110		FIELDS POINT WWY IF	2 9		759097 PROV SOILS-FIELDS
RI-PR-DOINC-0-NETC-	л 84	50080	Dry Ton	Pound	22.40	2017023		27071118			2 01		759097 PROV SOILS-FIELDS
RIPP-00INC-0-NETC-	л 0.//	45060	Dry Ton	Pound	22.45	6017022		8/17/2022			01		
BI BB MINC O NETC	0.30	40900	Dry Ion	Pound	25.86	6017011		8/14/2022			01		691937 759097 PROV SOILS-FIELDS POINT
RI-PR-UUINC-U-NETC	6.46	48480	Dry Ion	Pound	26.66	6017007		8/13/2022		FIELDS POINT WW/TF		T 9097	
RI-PR-00INC-0-NETC-	7.92	59200	Dry Ton	Pound	26.74	6014384	9097-01-INC-73	8/6/2022	CAK	FIELDS POINT WWITF	01		759097 PROV SOILS-FIELDS
RI-PR-00INC-0-NETC-	7.27	54340	Dry Ton	Pound	26.74	6014383	9097-01-INC-73	8/6/2022			01	1	759097 PROV SOILS-FIELDS
RI-PR-00INC-0-NETC-	7.31	55260	Dry Ton	Pound	26.46	6014382	9097-01-INC-73	8/5/2022		FIELDS POINT WWTF	9		759097 PROV SOILS-FIELDS
RI-PR-00INC-0-NETC-	7.53	56940	Dry Ton	Pound	26.46	6014381	9097-01-INC-73	8/5/2022			01		759097 PROV SOILS-FIELDS
RI-PR-00INC-0-NETC-	7.61	57540	Dry Ton	Pound	26.46	6014380	9097-01-INC-73	8/5/2022		FIELDS POINT WWTF	01		759097 PROV SOILS-FIELDS
RI-PR-00INC-0-NETC-	7.58	59840	Dry Ton	Pound	25.33	6014377	9097-01-INC-73	8/4/2022			3 3		
RI-PR-00INC-0-NETC-	6.86	53080	Dry Ton	Pound	25.84	6014373	9097-01-INC-73	8/3/2022		FIELDS FOILT WWTF	3 9	T 0007	697963 750007 PDOV SOILS-FIELDS FOINT
RI-PR-00INC-0-NETC-	7.42	57400	Dry Ton	Pound	25.84	6014374	9097-01-INC-73	8/3/2022	CAK		3 9	÷.,	760007 DBOV SOILS-FIELDS
RI-PR-00INC-0-NETC-	7.50	56960	Dry Ton	Pound		6014370	9097-01-INC-73	22021210		FIELDO FOUNT WWY IF	2 5	÷	75909/ PROV SOILS-FIELDS
RI-PR-00INC-0-NETC-	7.46	56640	Dry Ton	Pound	26 34	6014301	9097-01-INC-73	22021110	CAK	FIELDS POINT WWTE	2 9		759097 PROV SOILS-FIELDS
RI-PR-00INC-0-NETC-	8.27	08808	Dry Ton	Pound	27.20	B014300	9097-01-INC-73	ZZ0Z/L/8	8 8	FIELDS POINT WWIF	2 9		759097 PROV SOILS-FIELDS
RI-PR-00INC-0-NFTC-	2 03	51500	Day Ton	Dation		3001 LOO	AAAT AJ 110 70	00000 LT 00			1		

Bill To         Narragansett Bay Commission         Attn:       A/P Department         One Service Road       Providence RI 02905         Providence RI 02905         Terms       Due Date       PO #         Project       Project         Net 30       11/3/2022       373793 (BP SEPT 2022)       008365 750000 PROV SOIL-BUCKLIN POINT         Plant       Quantity       Description       UOM       Rate       Amount         BUCKLIN POINT WWTP       132.18       WOONSOCKET CAKE DISPOSAL       Dry Ton       533.65       70,537.86         BUCKLIN POINT WWTP       12.24       WOONSOCKET LIQUID DISPOSAL       Dry Ton       533.65       6,531.88	YOUR PARTNER FO	DR A CLEANER, GREENE Northeast, s Ct, Suite 100	RWORLD	Providence Providence	C	<b>VVOICE</b> Customer 0-NBC110	Date 10/4/2022	Section 2 is a local division of the local d	c No. 975
Net 3011/3/2022373793 (BP SEPT 2022)008365 750000 PROV SOIL-BUCKLIN POINTPlantQuantityDescriptionUOMRateAmountBUCKLIN POINT WWTP132.18WOONSOCKET CAKE DISPOSAL B1Dry Ton533.6570,537.86	Narragansett Attn: A/P De One Service I	epartment Road	#31	4515	P		10/4/2	<b>D</b>	
PlantQuantityDescriptionUOMRateAmountBUCKLIN POINT WWTP132.18WOONSOCKET CAKE DISPOSAL BY:Dry Ton533.6570,537.86	Terms	Due Date	PO #	• • • • • • • • • • • • • • • • • • •	Project				
BUCKLIN POINT WWTP 132.18 WOONSOCKET CAKE DISPOSAL BY: Dry Ton 533.65 70,537.86	Net 30	11/3/2022	37379	3 (BP SEPT 2022)	008365 750000	PROV SOIL	-BUCKLIN	POINT	
	Plant	Qu	antity	Description		UOI	M Ra	ate	Amount
BUCKLIN POINT WWTP 12.24 WOONSOCKET LIQUID DISPOSAL Dry Ton 533.65 6,531.88	BUCKLIN POIN	NT WWTP	132.18	WOONSOCKET CAKE D	DISPOSAL BY:	Dry	ſon	533.65	70,537.86
	BUCKLIN POIN	NT WWTP	12.24	WOONSOCKET LIQUID	DISPOSAL	Dry 1	Fon	533.65	6,531.88

Grn: 632467

Invoice Total	\$77,069.74
---------------	-------------

Please note new remittance info below:

Remit To Synagro Technologies, Inc PO BOX 1367 Albany, NY 12201-1367

Finance Charges will be applied to Past Due Invoices, For more information please contact Tonya Hoffman at 410-537-6154 or email

Account Statement					
Current	1-30 Days	31-60 Days	61-90 Days	Over 90 Days	Acct Balance
77,069.74	0.00	0.00	0.00	0.00	\$77,069.74

NBC BUCKLIN POINT PROJ: 750000

SEPT 2022 LOAD REPORT

CUST #: 70-NBC110 INV #: 32975

			<u>ن</u>	TC-	-JC-	TC-	TC-	-JTC-	TC-	TC-	TC-	-DTC-	TC-	TC-	-DTC-	-TC-	-JC-	-JC-	TC-	-DTC-	TC-	ETC-	:TC-		TC-	:TC-	ETC-	ETC-	ETC-	ETC-	ETC-	ETC-	ETC-	-TC-	ETC-		-10-	ETC-	ETC-	ETC-	ETC-	ETC-	ETC-	ETC-	ETC-	ETC-	ETC-	erc.		
		where Applied	RI-PR-00INC-0-NETC-	RI-PR-00INC-0-NETC	RI-PR-00INC-0-NETC-	RI-PR-00INC-0-NETC-	RI-PR-00INC-0-NETC-	RI-PR-00INC-0-NETC-	RI-PR-00INC-0-NETC-	RI-PR-OOINC-0-NETC-	RI-PR-COINC-O-NETC-	RI-PR-COINC-O-NETC-	RI-PR-00INC-0-NETC-	RI-PR-00INC-0-NETC-	RI-PR-00INC-0-NETC-	RI-PR-00INC-0-NETC-	RI-PR-00INC-0-NETC-	RI-PR-00INC-0-NETC-	RI-PR-00INC-0-NETC-	RI-PR-00INC-0-NETC-	RI-PR-00INC-0-NETC-	RI-PR-00INC-0-NETC-	RI-PR-00INC-0-NETC-		RI-PR-00INC-0-NETC-	RI-PR-00INC-0-NETC-	RI-PR-00INC-0-NETC-	RI-PR-DOINC-0-NETC-	RI-PR-00INC-0-NETC-	RI-PR-00INC-0-NETC-	RI-PR-00INC-0-NETC-	RI-PR-00INC-0-NETC-	RI-PR-00INC-0-NETC-	RI-PR-00INC-0-NETC-	RI-PR-00INC-0-NETC-	RI-PR-DOINC-U-NETC	BL.BB.OOINC-0-NETC-	RI-PR-DOINC-0-NETC-	RI-PR-DOINC-O-NETC-	RI-PR-00INC-0-NETC	RI-PR-DOINC-0-NETC-	RI-PR-00INC-0-NETC-	RI-PR-00INC-0-NETC-	RI-PR-DOINC-O-NETC-	RI-PR-DOINC-O-NETC-	RI-PR-DOINC-O-NETC-	RI-PR-00INC-0-NETC-	RI-PR-00INC-0-NETC-	N-LANDONNO	
	Billing	Quartity	6.05	5.41	5.71	5,4	6.34	6.92	6.4	7.65	6.67	6.46	7.5	7.27	7.48	7.57	6.91	5.46	5.93	5.76	4.56	6.13	4.53	132.18	0.6	06	06	06	06	06	0.6	0.74	0.74	0.74	0.74	0.15	0.15	0.15	0.39	0.39	0.39	0.13	0.13	0.13	0.13	0.7	0.7	0.7	12.24	
	Net	Weight	48740	45200	48340	46460	51580	56340	51660	60600	53120	52780	59940	57400	60260	60300	54540	43680	48120	44580	36120	47940	35220	1062920	8700	8700	8700	8700	8700	8700	8700	8700	8700	8700	8700	8700	00/8	8700	8700	8700	8700	8700	8700	8700	8700	8700	8700	8700	226200	
	MON	(Billing)	Dry Ton	Dry Ton	Dry Ton	Dry Ton	Dry Ton	Dry Ton	Dry Ton	Dry Ton	Dry Ton	Dry Ton	Dry Ton	Dry Ton	Dry Ton	Dry Ton	Dry Ton	Dry Ton	Dry Ton	Dry Ton	Dry Ton	Dry Ton	<b>Dry Ton</b>		Dry Ton	Dry Ton	Dry Ton	Dry Ton	Dry Ton	Dry Ton	Dry Ton	Dry Ton	Dry Ton	Dry Ton	Dry Ton	Dry Ton	Uny ton	Day Ton	Dry Ton	Dry Ton	Dry Ton	Dry Ton	Dry Ton	Dry Ton	Dry Ton	Dry Ton	Dry Ton		nul fun	
	Ticket	MOU	Pound	Pound	Pound	Pound	Pound	Pound	Pound	Pound	Pound	Pound	Pound	Pound	Pound	Pound	Pound	Pound	Pound	Pound	Pound	Pound	Pound		Gallon	Gallon	Gallon	Gallon	Gallon	Gallon	Gallon	Gallon	Gallon	Gallon	Gallon	Gallon	Gallon	Gallon	Gallon	Gallon	Gallon	Gallon	Gallon	Gallon	Gallon	Gallon	Gallon	Gallon	Gallon	
	% Solid	Actual	24.84	23.94	23.64	23.24	24.57	24.57	24.79	25.26	25.1	24.46	25.04	25.33			25.34	25	24.66	25.86	25.27	25.79	25.7	24.87	1.64	1.64	1.64	1.64	1.66	1.66	1.66	2.04	2.04	2.04	2.04	0.42	0.42	0.47			1.06	0.37	0.37	0.37	_				1.30	
		Ticket#	6015080	6017519	6015082	6015083	6015084	6015085	6015086	6015087	6015088	6015089	6015090	6015091	6015092	6015093	6015094	6015095	6015096	6015097	6015098	6015099	6015100	AVG % SOLIDS:	6018181	6018182	6019040	6019041	6018185	6018289	6019043	6018190	6018191	6018996	6019048	6018192	6018193	0000103	6018315	6019053	6019054	6018198	6018199	6019608	6019609			6018322	Z-73 601942/ AVG % SOLIDS:	
		Billing Item Code	9097-02-INC-73	9097-02-INC-73	9097-02-INC-73	9097-02-INC-73	9097-02-INC-73	9097-02-INC-73	9097-02-INC-73	9097-02-INC-73	9097-02-INC-73	9097-02-INC-73	9097-02-INC-73	9097-02-INC-73	9097-02-INC-73	9097-02-INC-73	9097-02-INC-73	9097-02-INC-73	9097-02-INC-73	9097-02-INC-73	9097-02-INC-73	9097-02-INC-73	9097-02-INC-73	AVG	9097-02-INC2-73	9097-02-INC2-73	9097-02-INC2-73	9097-02-INC2-73	9097-02-INC2-73	9097-02-INC2-73	9097-02-INC2-73	9097-02-INC2-73	9097-02-INC2-73	9097-02-INC2-73	9097-02-INC2-73	9097-02-INC2-73	9097-02-INC2-73	9097-02-INC2-73	9097-02-INC7-73	9097-02-INC2-73	9097-02-INC2-73	9097-02-INC2-73	9097-02-INC2-73	9097-02-INC2-73	9097-02-INC2-73	9097-02-INC2-73	9097-02-INC2-73	9097-02-INC2-73	9097-02-INC2-73 AVG 5	
	Date	Loaded	9/1/2022	9/3/2022	9/5/2022	9/6/2022	9/7/2022	9/7/2022	9/8/2022	9/9/2022	9/12/2022	9/13/2022	9/14/2022	9/16/2022	9/19/2022	9/21/2022	9/23/2022	9/24/2022	9/26/2022	9/27/2022	9/28/2022	9/29/2022	9/30/2022		9/15/2022	9/15/2022	9/15/2022	9/15/2022	9/16/2022	9/16/2022	9/17/2022	9/20/2022	9/20/2022	9/20/2022	9/20/2022	9/21/2022	9/21/2022	7707/17/6	2202/12/6	2004/2016	9/22/2022	9/23/2022	9/23/2022	9/23/2022	9/23/2022	9/26/2022	9/26/2022	9/26/2022	9/26/2022	
	Sludge	Type	CAK	CAK	CAK	CAK	CAK	CAK	CAK	CAK	CAK	CAK	CAK	CAK	CAK	CAK	CAK	CAK	CAK	CAK	CAK	CAK	CAK	j	OII					rig.	μQ	ΓIQ	ГIQ	ЦQ	LIQ	ГIQ	CIQ			ģ		ğ	Ц	ПQ	ПQ	пα	ЫQ	ΠQ	ПQ	
		Plant Name	BUCKLIN POINT WWTP	BUCKLIN POINT WWTP	<b>BUCKLIN POINT WWTP</b>	BUCKLIN POINT WWTP	BUCKLIN POINT WWTP	BUCKLIN POINT WWTP	BUCKLIN POINT WWTP	BUCKLIN POINT WWTP	RUCKLIN POINT WWTP	RIICKI IN POINT WWTP	RUCKIIN POINT WWTP	RIICKI IN POINT WWTP	RLICKLIN POINT WWTP	RUCKIIN POINT WWTP	RUCKIIN POINT WWTP	RIICKIIN POINT WWTP	RUCKLIN POINT WWTP	RIJCKI IN POINT WWTP	BUCKLIN POINT WWTP	BUCKLIN POINT WWTP	RITCKLIN POINT WWTP		RUCKIIN POINT WWTP	BLICKLIN POINT WWTP	BUCKLIN POINT WWTP	BUCKLIN POINT WWTP	BUCKLIN POINT WWTP	BUCKLIN POINT WWTP	BUCKLIN POINT WWTP	BUCKLIN POINT WWTP	BUCKLIN POINT WWTP	BUCKLIN POINT WWTP	BUCKLIN POINT WWTP	BUCKLIN POINT WWTP	BUCKLIN POINT WWTP	BUCKLIN POINT WWTP	BUCKLIN POINT WWIP	BUCKLIN FOINT WWIT	BUCKLIN FOINT WWTP	BUCKLIN POINT WWTP	BUCKLIN POINT WWTP	BUCKLIN POINT WWTP	BUCKLIN POINT WWTP	BUCKLIN POINT WWTP	BUCKLIN POINT WWTP	BUCKLIN POINT WWTP	BUCKLIN POINT WWTP	
		Plant	2	2	6	2	6	6	2	0		• •	4 0	1 0	4 6	• •	• •	4 0		• •	2	0		4	6	• •	4 0	4 0	10	2	2	2	2	2	2	2	2	2	N	7 2	4 6	2	2	2	2	2	2	2	2	
		RMS#	2005	2007	4097	2606	9097	7909	2606	7909	7909	1000	1000	1000	1000	1000	1000	1000	2000	1000	2606	7909	2000	TALS:	2000	2000	1606	1000	2606	1606	7606	2606	1606	2606	7606	1606	1606	2005	1606	1606	1606	2606	1606	2606	2007	2005	2606	2606	-2 10TO	1
000057		Project	750000 PROV SOIL-BUCKLIN POINT	750000 PROV SOIL-BUCKLIN POINT	TEAMON DEAV SOIL BLICKLIN POINT	750000 PROV SOIL-BUCKLIN POINT	750000 BROV SOIL-BLICKLIN POINT	750000 BROV SOIL-BUCKLIN POINT	750000 PROV SOIL-BLICKLIN POINT	TEMONO DROV SOIL-BLICKLIN POINT	TERROR BROW COIL BUCKIIN POINT	750000 PROV SOIL-BUCKLIN FOINT	750000 PROV SOIL-BUCKLIN FOINT	TERMON BROW SOIL BLICKLIN POINT	750000 PKOV SUIL-BUCKLIN POINT	750000 FAOV SOIL-BUCKLIN FOINT	TERMON PROVISION POLICIAN POINT	TEODOD PROV SOIL-BUCKLIN FOINT	TEMON BROW COIL BLICKI IN DOINT	750000 PROV SOIL-BUCKLIN POINT	750000 PROV SOIL-BLICKLIN POINT	750000 BROV SOIL-BLICKLIN POINT	750000 PROV SOIL-SOCKERN FORM	21 CAKE LOADS - WOONSOCKET - TOTALS:	TNIOG INI INJI IG. IIOS MOGG DODOSE	750000 PROV SOIL-BUCKLIN POINT	750000 PROV SUIL-BUCKLIN POINT	750000 PROV SUIL-BUCKLIN FOINT	750000 PROV SOIL-BUCKLIN POINT	750000 PROV SOIL-BLICK IN POINT	750000 PROV SOIL-BUCKLIN POINT	750000 PKUV SUIL-BUCKLIN POINT		750000 PROV SOIL-BUCKLIN POINT 9091 26 HOHID FOADS - WOONSOCKET - TOTALS																
:TOXA	Internal	9	710137	710144	367115	LCL111	PCT117	713610	712811	C19617	71 40 45	CH041/	CC001/	0600T/	200617	SUDEL	OTOGT	00417/	CTARLE	124444	178812	219905	01007/	bT007/	145450	CODICE /	110001	110000	116800	716893	716895	718725	718724	719477	719475	718727	718729	719476	719477	1216/5	19470	721676	7731677	721679	721680	724775	724776	724777	724778	



p

Δ

8

435 Williams Ct, Suite 100 Baltimore, MD 21220

# INVOICE

Customer	Date	Doc No.
70-NBC110	10/4/2022	32981

Narragansett Bay Commission Attn: A/P Department One Service Road Providence RI 02905

Bill To

1 1	1
L Ma	632465
CIUM	(1) 2 10)
	<u> </u>

Terms	Due Date	PO	#	Project	test have been to the	and the second second	
Net 30	11/3/2022	37312	21 (FP SEPT 2022)	008364 759097 PR	OV SOILS-FIE	LDS POINT	
Plant	Qua	ntity	Description		UOM	Rate	Amount
FIELDS POINT	T WWTP	544.42	WOONSOCKET CAKE I	DISPOSAL	Dry Ton	0.00	0.00
FIELDS POINT	T WWTP	29.15	WATERBURY CAKE DIS	SPOSAL	Dry Ton	0.00	0.00
FIELDS POINT	T WWTP	573.56	FIELDS POINT - CAKE	DISPOSAL TOTAL:	Dry Ton	533.65	306,080.29
FIELDS POINT	T WWTP	11.87	FIELDS POINT - LIQUII	SCUM DISPOSAL	Dry Ton	533.65	6,334.43

Δ

 $\cap$ 

OCT 2 5 2022

461 155

Invoice Total \$312,414.72

Please note new remittance info below:

Remit To Synagro Technologies, Inc PO BOX 1367 Albany, NY 12201-1367

Finance Charges will be applied to Past Due Invoices, For more information please contact Tonya Hoffman at 410-537-6154 or email

Account Statement					
Current	1-30 Days	31-60 Days	61-90 Days	Over 90 Days	Acct Balance
389,484.46	0.00	0.00	0.00	0.00	\$389,484.46

CUST #: 70-NBC110 INV #: 32981	Silling         Where Applied           Quantity         Where Applied           6.10         CT-NH-00INC-0-WATB-           4.97         CT-NH-00INC-0-WATB-           5.45         CT-NH-00INC-0-WATB-           4.32         CT-NH-00INC-0-WATB-           3.35         CT-NH-00INC-0-WATB-           4.32         CT-NH-00INC-0-WATB-           29.15         CT-NH-00INC-0-WATB-		5.85 RI-PR-00NC-0-NETC- 6.49 RI-PR-00INC-0-NETC- 6.89 RI-PR-00INC-0-NETC- 6.94 RI-PR-00INC-0-NETC- 6.10 RI-PR-00INC-0-NETC- 3.64 RI-PR-00INC-0-NETC-
U N	Ant Weight A Mat Weight A Mat Weight A 55540 (55540 (55540 (551300 148120 48120 148120 148120 1330720 1330540 2330540 2270530 22705500 2270550000000000		53120 58960 62720 63180 57420 34300
9	Titeset UOM Upaw (Batting) Pound Dry Ton Pound Dry Ton Pound Dry Ton Pound Dry Ton Pound Dry Ton Pound Dry Ton		Pound Dry Ton Pound Dry Ton Pound Dry Ton Pound Dry Ton Pound Dry Ton Pound Dry Ton
DA	8 21.81 F		22.01 22.01 21.96 21.96 21.23 21.23 21.23
EPORT	Ticket# 6017097 6017102 6017102 6017102 6017105 6017103	6017057 6017059 6017065 6017065 6017065 6017065 6017065 6017065 6017065 6017065 6017065 6017076 6017070 6017075 6017077 6017078 6017078 6017078 6017083 6017075 6017083 601708	6017093 6017094 6017095 6017096 6017099 6017100
SEPT 2022 LOAD REPORT	Billing Item Code 9097-01-INC-71 9097-01-INC-71 9097-01-INC-71 9097-01-INC-71 9097-01-INC-71	9097-01-INC-73 9097-01-INC-73	9097-01-INC-73 9097-01-INC-73 9097-01-INC-73 9097-01-INC-73 9097-01-INC-73 9097-01-INC-73
SEPT	e Date Loaded 9/15/2022 9/15/2022 9/16/2022 9/19/2022 9/19/2022		9/14/2022 9/14/2022 9/15/2022 9/15/2022 9/16/2022 9/16/2022
	Sludge Type CAK CAK CAK CAK CAK CAK CAK		CAK CAK CAK CAK CAK
	Flant Name FIELDS POINT WWTF FIELDS POINT WWTF FIELDS POINT WWTF FIELDS POINT WWTF FIELDS POINT WWTF	FIELDS POINT WWTF FIELDS POINT WWTF	FIELDS POINT WWTF FIELDS POINT WWTF FIELDS POINT WWTF FIELDS POINT WWTF FIELDS POINT WWTF FIELDS POINT WWTF
	S# Plant 97 01 97 01 97 01 97 01 97 01 85: 01		97 01 97 01 97 01 97 01 97 01 97 01 97 01
NBC - FIELDS POINT PROJ: 759097	Internal         Project         RMS#           ID         715670         759097         PROV SOILS-FIELDS POINT         9097           715671         759097         PROV SOILS-FIELDS POINT         9097           715771         759097         PROV SOILS-FIELDS POINT         9097           715711         759097         PROV SOILS-FIELDS POINT         9097           715713         759097         PROV SOILS-FIELDS POINT         9097           715743         759097         PROV SOILS-FIELDS POINT         9097           716493         759097         PROV SOILS-FIELDS POINT         9097	710145         759097         PROV         SOILS-FIELDS         POINT         9097           710146         759097         PROV         SOILS-FIELDS         POINT         9097           710146         759097         PROV         SOILS-FIELDS         POINT         9097           710157         759097         PROV         SOILS-FIELDS         POINT         9097           710156         759097         PROV         SOILS-FIELDS         POINT         9097           710158         759097         PROV         SOILS-FIELDS         POINT         9097           711729         759097         PROV <soils-fields< td="">         POINT         9097           711720         759097         PROV<soils-fields< td="">         POINT         9097           711720         759097         PROV<soils-fields< td="">         POINT         9097           711730         759097         PROV<soils-fields< td="">         POINT         9097           711733         759097         PROV<soils-fields< td="">         POINT         9097           711733         759097         PROV<soils-fields< td="">         POINT         9097           712814         759097         PROV<soils-fields< td="">         POINT         9097           712814<td></td></soils-fields<></soils-fields<></soils-fields<></soils-fields<></soils-fields<></soils-fields<></soils-fields<>	

				01.10	% SULIDS AVG:	27						1 SCUM LOAD TOTAL
				74 40	- 1							
RI-PR-00INC-0-NETC-	11.87	4000 4000	Gallon Dry Ton	71.16	121	9/14/2022 9097-01-INC-SCUM	9/14/2022	LIQ	01 FIELDS POINT WWTF	2606		714902 759097 PROV SOILS-FIELDS POINT
	: 573.56	TOTAL DTS:	TO	20.85	% SOLIDS AVG:	0						94 CAKE LOADS TOTAL
	544.42	5174403								TOTALS:		
RI-PR-00INC-0-NETC-	5.11	49700			6017149	9097-01-INC-73	9/30/2022	CAK	FIELDS			
RI-PR-00INC-0-NETC-	5.71	55580			6017148	9097-01-INC-73	9/30/2022	CAK				
RI-PR-00INC-0-NETC-	5.71	55580			6017147	9097-01-INC-73	9/30/2022	CAK				728823 759097 PROV SOILS-FIELDS POINT
RI-PR-00INC-0-NETC-	6.61	63280			6017146	9097-01-INC-73	9/29/2022	CAK	01 FIELDS POINT WWTF	9097 (		728822 759097 PROV SOILS-FIELDS POINT
RI-PR-00INC-0-NETC-	6.54	62680	Pound Dry Ton	20.88	6017144 6017145	9097-01-INC-73	9/29/2022	CAK				
RI-PR-00INC-0-NETC-	6,53	62520			6017143	9097-01-INC-73	9/29/2022	CAK				
RI-PR-00INC-0-NETC-	6.31	64320			6017142	9097-01-INC-73	9/28/2022	CAK				
RI-PR-00INC-0-NETC-	5,68	57900			6017141	9097-01-INC-73	9/28/2022	CAK	01 FIELDS FOINT WW IT	1606		728816 759097 PROV SOILS-FIELUS PUINT 720847 750007 DDAV SOILS-FIELUS POINT
RI-PR-00INC-0-NETC-	6.48	0338U 66040	Pound Dry Ion	19.61	6017139 6017140	9097-01-INC-73	9/28/2022	CAK	01 FIELDS POINT WWTF			
RI-PR-00INC-0-NETC-	6.77	65540			6017138	9097-01-INC-73	9/27/2022	CAK				
RI-PR-00INC-0-NETC-	6.32	61160	Pound Dry Ton	20.66	6017137	9097-01-INC-73	22021/2/B	CAK	01 FIELDS POINT WW IF	9097 (		724448 759097 PROV SOILS-FIELDS POINT
RI-PR-00INC-0-NETC-	6.23	60340			6017135	9097-01-INC-73	9/27/2022	CAK				
RI-PR-00INC-0-NETC-	6.85	60000			6017134	9097-01-INC-73	9/26/2022	CAK				724445 759097 PROV SOILS-FIELDS FOINT
RI-PR-00INC-0-NETC-	6.34 5.05	55540 44180	Pound Dry Ton Pound Dry Ton	22.84 F	6017132 6017133	9097-01-INC-73	9/26/2022	CAK	01 FIELDS POINT WWTF			724442 759097 PROV SOILS-FIELDS POINT
RI-PR-00INC-0-NETC-	4.62	51160			6017131	9097-01-INC-73	9/25/2022	CAK				721501 759097 PROV SOILS-FIELDS POINT
RI-PR-00INC-0-NETC-	4.95	53920	Pound Dry Ton	18.37	6017130	9097-01-INC-73 9097-01-INC-73	9/24/2022	CAK	01 FIELDS POINT WWTF			721499 759097 PROV SOILS-FIELDS POINT
RI-PR-00INC-0-NETC-	5.52	60140			6017128	9097-01-INC-73	9/24/2022	CAK				
RI-PR-00INC-0-NETC-	4.95	53840			6017127	9097-01-INC-73	9/24/2022	CAK				721493 759097 PROV SOILS-FIELDS POINT 721495 759097 PROV SOILS-FIELDS POINT
RI-PR-00INC-0-NETC-	6.81	54820 64820	Pound Dry Ton		6017126	9097-01-INC-73	9/23/2022	CAK	01 FIELDS POINT WWTF			759097 PROV SOILS-FIELDS
RI-PR-00INC-0-NETC-	6.20	59020	_		6017124	9097-01-INC-73	9/23/2022	CAK				759097 PROV SOILS-FIELDS
RI-PR-00INC-0-NETC-	6.65	63360			6017123	9097-01-INC-73	9/23/2022	CAK	01 FIELDS POINT WW IF			721483 759097 PROV SOILS-FIELDS POINT
RI-PR-00INC-0-NETC-	4,96 6,47	48960	Pound Dry Ton Bound Dry Ton	20.24	6017121 en17122	9097-01-INC-73	9/22/2022	CAK				
RI-PR-00INC-0-NETC-	5.92	58480			6017120	9097-01-INC-73	9/22/2022	CAK				721484 759097 PROV SOILS-FIELDS POINT
RI-PR-DOINC-0-NETC-	6.20	61280			6017119	9097-01-INC-73	22021276	CAK	01 FIELDS POINT WW IF		IT 9097	721481 759097 PROV SOILS-FIELDS POINT
RI-PR-DOINC-0-NETC-	7.07	62880	Perind Dry Ton	64.22	6017117 6017118	9097-01-INC-73	9/21/2022	CAK				
RI-PR-00INC-0-NETC-	6.87	61080			6017116	9097-01-INC-73	9/21/2022	CAK			-	
RI-PR-00INC-0-NETC-	4.69	41700		6	6017115	9097-01-INC-73	9/21/2022	CAK	01 FIELDS POINT WW IF		11 9097	721477 759097 PROV SOILS-FIELDS POINT
RI-PR-00INC-0-NETC- RI-PR-00INC-0-NETC-	0.00	001800	Found Dry Ton	21.84	6017114 6018883 NO LOAD	9097-01-INC-73	9/20/2022	CAK				
RI-PR-00INC-0-NETC-	02.0	61320)	Found Dry Ton	100	6017113	9097-01-INC-73	9/20/2022	CAK				719615 759097 PROV SOILS-FIELDS POINT
RI-PR-00INC-0-NETC-	6.65	60900	Pound Dry Ton	21.84 F	6017111 6017112	9097-01-INC-73 9097-01-INC-73	9/20/2022	CAK	01 FIELDS POINT WWTF		TT 9097	719613 759097 PROV SOILS-FIELDS POINT
RI-PR-00INC-0-NETC-	8.02	7 580	. 69		6017110	9097-01-INC-73	9/19/2022	CAK				
RI-PR-00INC-0-NETC-	6,88	63060	Pound Dry Ton		6017109	9097-01-INC-73	9/19/2022	CAK	01 FIELDS POINT WW IF		IT 9097 IT 9097	716855 759097 PROV SOILS-FIELDS POINT
RI-PR-00INC-0-NETC-	5.79	56120 66360	Pound Dry Ton	20.62 F	6017104	9097-01-INC-73	9/17/2022	CAK				
RI-PR-00INC-0-NETC- RI-PR-00INC-0-NETC-	6.81 5.11	64160 49580	Peund Dry Ton Peund Dry Ton	21.23 F	6017101 6017103	9097-01-INC-73 9097-01-INC-73	9/16/2022 9/17/2022	CAK	01 FIELDS POINT WWTF		T 9097	716851 759097 PROV SOILS-FIELDS POINT

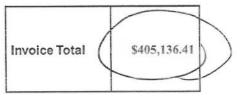


435 Williams Ct, Suite 100 Baltimore MD 21220 Invoice



Narragansett Attn: A/P D One Service Providence F United States	Road 81 2905	632	2621		AILED 3/22		
Terms	Due Date	PO	#	Project			
Net 30	12/1/2022	37312	21 (FP OCT 2022)	008364 759097 PRC	V SOILS-FIE	LDS POINT	
Plant	Qua	intity	Description		UOM	Rate	Amount
FIELDS POINT	T WWTP	745.55	INCINERATION OF BIC	SOLIDS - WOONSOCKET	Dry Ton	533.65	397,862.76
FIELDS POIN	CWWTP	13 63	INCINERATION OF LIQ	UID SCUM LOADS	Dry Ton	533.65	7,273.65

HU 53480



Please note new remittance info below:

Remit To Synagro Technologies, Inc PO BOX 1367 Albany, NY 12201-1367

Finance Charges will be applied to Past Due Invoices, For more information please contact Brandy Bolyard at (410) 537-6152 or email at bbolyard@synagro.com.

Account Statement					
Current	1-30 Days	31-60 Days	61-90 Days	Over 90 Days	Acct Balance
492,542.94	0.00	0.00	0.00	0.00	\$492,542.94

RI-PR-00INC-0-NETC-		RIPR-00ING-0-NETC			-		_	_							-	RI-PR-00INC-0-NETC-		_		-	RI-PR-00INC-D-NETC-	_			DI DD DUNC-D-NETC-		_			RI-PR-00INC-0-NETC-		_			RI-PR-DUNC-D-NETC-			RI-PR-00INC-0-NETC-		_	_	RI-PR-OUNC-0-NETC-		_	RI-PR-00INC-0-NETC-		-	_		RI-PR-DUINC-0-NETC-			RI-PH-00INC-0-NETC-				
5.57	2.0	0.14	55.9	6.37	6.46	4.36	6.07	6.56	6.28	6.70	6.62	5.96	6.15	6.49	6.30	0.10	20.0	7.15	6.31	7.18	6.59	5.88	5.80	6.41	00 2	7 80	7.59	7.20	7.44	1.14	6.88	7.55	6.90	6.18	0.04	6.16	7,56	20.7	6.76	6.70	6.80	8,69	8.10	8.63	8.66	8.33	8.66	8.92	8.30	37.7	6.73	9.10	8.6	18.1	7.5	5.83	7.50
60540	08618	57420	50,880	58180	59080	40260	56060	60580	57920	60080	59380	53460	55160	59380	57680	56380	00500	60520	53400	60760	62860	56080	55880	61700	62/20	66200	67960	64480	66640	63940 59460	00000	72440	66220	61580	00100	61320	66940	62800	55800	55120	55980	61140	57020	60720	59020	56680	59040	63380	59340	53840	47980	64860	61800	000855	57280	44420	55700
	Lty Ion	Cry Ton	City 100	Lev Ton	Cvy Ton	<b>Ery Ton</b>	<b>Cry Ton</b>	Erry Ton	Crty Ton	<b>Cry Ton</b>	<b>Lity Ton</b>	Eity Ton	City Ton	Dry Ton	Eiry Ton	Dry Ton	City ton	Eicy Ton	Erry Ton	Ery Ton	Erry Ton	<b>Uny Ton</b>	Dry Ton	Evry Ton	Diry Ton	Liny ton	Erry Ton	Ciry Yon	Dry Ton	Ury Ton	Diry Ton	Eiry Ton	Liry Ton	Uny Ton	Lity Ton	Dry Ton	Dry Ton	Dry Ton	Dry ton	Eny Ton	Dry Ton	Dry Ton	Diry ton	Dry Ton	Dry Ton	Dry Ton	Dry Ton	Dry Ton	Uny Ton	Dry Ton Over Ton	Dry Ton	Dry Ton	Dry Ton	Dry Ton Dev Ton	Dry Ton	Dry Ton	Dov Ton
18.39 Pound	18.39 Pound	21.39 Pound	DUDO 1 00 10	21.82 Dound	21.88 Pound	21.67 Pound	21,67 Pound	21.67 Pound	21.67 Pound	22.31 Pound	22.31 Pound	22.31 Pound	22.31 Pound	21,85 Pound	21.85 Pound	21.85 Pound	21,85 Pound	23.63 Dound	23.63 Pound	23.63 Pound	20.98 Pound	20.98 Pound	20.77 Pound	20.77 Pound	23,55 Pound	23,55 POUND	22.34 Pound	22,34 Pound	22.34 Pound	22.34 Pound	20.84 Pound 20.84			20.08 Pound	20.08 Pound	20.08 Pound	22,58 Pound	22.58 Pound	24.31 Pound 24.31 Pound	24.31 Pound	24.31 Pound	28.42 Pound	28.42 Pound 28.42 Pound	28,42 Pound	29.34 Pound	29.34 Pound	29.34 Pound	28.16 Pound	28.16 Pound	28.16 Pound	28.06 Pound	28,06 Pound	28.06 Pound	26.42 Pound	26.42 Pound	Dring CP 36	201001 24'02
6017151	6017150	6017152	601/153	001/104 E017466	6017156	6017158	6017157	6017160	6017159	6017161	6017164	6017162	6017163	6017167	6017165	6017168	6017166	6017170 8017470	6017169	6017172	6017174	6017173	6017176	6017175	6017178	601/1//	6017183	6017182	6017181	6017180	601/185	6017184	6017186	6017188	6017191	6017189	6017192	6017193	601/19/ 6017196	6017195	6017194	6017200	601/198	6016001	6016004	6016005	6016002 6016002	6016008	6016007	6016006	6016010 6016010	6016012	6016011	6016013	6016015 6016015	6016016	0100100
10/1/2022 9097-01-INC-73	10/1/2022 9097-01-INC-73	10/2/2022 9097-01-INC-73	10/2/2022 9097-01-INC-73	10/2/2022 2027 01 10/202				10/4/2022 9097-01-INC-73	10/4/2022 9097-01-INC-73	10/5/2022 9097-01-INC-73	10/5/2022 9097-01-INC-73	10/5/2022 9097-01-INC-73	10/5/2022 9097-01-INC-73	10/6/2022 9097-01-INC-73	10/6/2022 9097-01-INC-73			C1-001-10-1606 2707/1/01	10/1/2022 909/-01-INC-73	10/7/2022 9097-01-INC-73				10/9/2022 9097-01-INC-73			10/11/2022 9097-01-INC-73				10/12/2022 909/-01-INC-73					C1-ONI-10-7606 2007/C1/01			10/15/2022 9097-01-INC-73 10/15/2022 9097-01-INC-73		10/15/2022 9097-01-INC-73	10/17/2022 9097-01-INC-73	10/17/2022 9097-01-INC-73				10/18/2022 909/-01-INC-73				10/19/2022 8087-01-1NC-73				10/21/2022 909/-01-INC-73	CLONE 10-1000 COUCHEUT	21-0NI-10-JA08 2202/12/01
ant	FIELDS POINT WWTH CAK				FIELDS POINT WWT	FIELDS POINT WWT	FIELDS POINT WWTI	FIELDS POINT WWTI	FIELDS POINT WWTI	FIELDS POINT WWTI	FIELDS POINT WWTI	FIELDS POINT WWTI					FIELDS POINT WWTI CAK			FIELUS POINT WW ILCAN							FIELDS POINT WW ILCAK					FIELUS POINT WW II				FIELDS POINT WWY ILCAK	FIELDS POINT WWT	FIELDS POINT WWTI	FIELDS POINT WWTH CAK				FIELDS POINT WWTI CAK		FIELDS POINT WWTI	FIELDS POINT WWTI	FIELDS POINT WW ILCAK	FIELDS POINT WWT	FIELDS POINT WWTI	FIELDS POINT WWTI	1 FIELDS POINT WWIT CAK CIELDS POINT WWATH CAK	FIELDS POINT WWT	_				1 FIELDS POINT WWTI CAK
*					11 203/ 01				19097	1606	79097	1806	2606	19097	7606	19097	1005					50020 50020		00000 00200	100			0120 0120								1606												80989) 80923				10 1606 IN					
Internal ID Project RMS 733518 759097 PROV SOILS-FIELDS POINT 9097	733517 759097 PROV SOILS-FIELDS POINT 9097	733519 759097 PROV SOILS-FIELDS POINT 9097	733520 759097 PROV SOILS-FIELDS POINT 9097		733522 759097 PROV SOILS-FIELUS POINT 9097	73324 733037 FNOV SOILS-FIELUS FOINT 3031					733536 76007 PROV SOILS-FIFL DS POINT	733533 759097 PROV SOILS-FIELDS POINT			733537 759097 PROV SOILS-FIELDS POINT		733538 759097 PROV SOILS-FIELDS POINT 9097	733547 759097 PROV SOILS-FIELDS POINT 9097	733546 759097 PROV SOILS-FIELDS POINT 9097	733542 759097 PROV SOILS-FIELDS POINT 9097 733549 750007 0D/0V SOILS-FIELDS POINT 9097	733543 759097 PROV SULA-FIELUS FUINT 5037	733544 759097 PROV SOILS-FIELDS POINT 9097 733544 759097 PROV SOILS-FIELDS POINT 9097	735397 759097 PROV SOILS-FIELDS POINT 9097		735399 759097 PROV SOILS-FIELDS POINT 9097	735398 759097 PROV SOILS-FIELDS POINT 9097	735400 759097 PROV SOILS-FIELDS POINT 9097	736806 759097 PROV SOILS-FIELDS FOINT 3097	735402 759097 PROV SOILS-FIELDS POINT 9097	735401 759097 PROV SOILS-FIELDS POINT 9097	738878 759097 PROV SOILS-FIELDS POINT 9097	736810 759097 PROV SOILS-FIELDS POINT 9097	736806 759097 PROV SULS-FIELDS FOINT 3097 736809 759097 PROV SOILS-FIELDS POINT 9097	736811 759097 PROV SOILS-FIELDS POINT 9097	736814 759097 PROV SOILS-FIELDS POINT 9097	736813 759097 PROV SOILS-FIELDS POINT	736812 736912 736913 PROV SOILS-FIELUS FUINT 3097 736815 759097 PROV SOILS-FIELUS POINT 9097	736816 759097 PROV SOILS-FIELDS POINT 9097	739148 759097 PROV SOILS-FIELDS POINT 9097	736819 759097 PROV SOILS-FIELLUS POINT 9097 736919 750007 DD/W SOILS-FIELLUS POINT 9097	736817 759097 PROV SOILS-FIELDS POINT 9097	739151 759097 PROV SOILS-FIELDS POINT 9097	739149 759097 PROV SOILS-FIELDS POINT 9097	739160 759097 PROV SOILS-FIELDS FOINT 5097 739162 769097 PROV SOILS-FIELDS POINT 9097	739155 759097 PROV SOILS-FIELDS POINT 9097	739156 759097 PROV SOILS-FIELDS POINT 9097		739153 759097 PROV SOILS-FIELUS POINT 5097 743063 759097 PROV SOILS-FIELUS POINT 9097			743055 759097 PROV SOILS-FIELDS POINT 9097	743059 759097 PROV SOILS-FIELDS POINT 9097 743059 759097 PROV SOILS-FIELDS POINT 9097		743060 759097 PROV SOILS-FIELDS POINT 9097	743061 759097 PROV SOILS-FIELDS POINT 9097	743072 759097 PROV SOILS-FIELDS POINT 9097	743073 759097 PROV SOILS-FIELDS POINT 9097
Internal ID In 733518	733517	733519	733520	733521	733522	420001	733626	734620	723657	733530	723536	733633	733535	733540	733537	733541	733538	733547	733546	733542	/33548	733549	795367	733552	735399	735398	735400	736805	735402	735401	738878	736810	736809	736811	736814	736813	736815	736816	739148	736010	736817	739151	739149	730152	739155	739156	739154	742053	739221	739157	743055	743059	743058	743060	743061	743072	743073

	1.1					73			- 77-	8.62 RI-PR-00INC-0-NETC-	τ.				8.11 RI-PR-00INC-0-NETC-				8.30 Rt-PR-00INC-0-NETC-	-	7.93 RI-PR-00INC-0-NETC-						_	-	- C	_	9.05 RI-PR-00INC-0-NETC-	00.041	13.63 RI-PR-ODINC-D-NETC- 13.63			
64340 61220	50740	54560	62220	61560	72000	58820	65100	59260	55400	62560	62040	65300	64020	67220	62840	61360	649.20	68420	62120	58600	61840	57540	59200	65680	50340	62200	57160	64360	69900	63060	59740	0000000	4500			
Dry Ton Dry Ton	Dry Ton	Dry Ton	Dry Ton	Dry Ton	Dry Ton	Dry Ton	Dry Ton	Dry Ton	Dry Ton	Dry Ton	Dry Ton	Dry Ton	Dry Ton	Dry Ton	Dry Ton	Dry Ton	Dry Ton	Dry Ton	Dry Ton	Dry Ton	Dry Ton	Dry Ton	Dry Ton	Dry Ton	Dry Ton	Dry Ton	Dry Ton	Dry Ton	Dry Ton	Dry Ton	Dry Ton		Dry Ton			
26.92 Pound 26.92 Pound		22.84 Pound	26.11 Pound	26.11 Pound	26.11 Pound	27.55 Pound	27.55 Pound	27.55 Pound	27.55 Pound	27.55 Pound	25.8 Pound	25.8 Pound	25,8 Pound	25.8 Pound	25.8 Pound	26.71 Pound	26.71 Pound	26.71 Pound	26.71 Pound	25.63 Pound	25.63 Pound	25.63 Pound	25.63 Pound	26.83 Pound	26.83 Pound	26.47 Pound	26,47 Pound	30,3 Pound	31.17 Pound	31.17 Pound	30.3 Pound	2450,58	72.61 Galion 72.61			
6016019 6016018	6016021	6016020	6016022	6016024	6016023	6016025	6016026	6016027	6016029	6016028	6016033	6016034	6016031	6016030	6016032	6016036	6016038	6016037	6016035	6016041	6016042	6016040	6016039	6016045	6016044	6016045	6016047	6016051	6016049	6016048	6016050		M 122			
10/22/2022 9097-01-INC-73 10/22/2022 9097-01-INC-73	10/23/2022 9097-01-INC-73	10/23/2022 9097-01-INC-73	10/24/2022 9097-01-INC-73	10/24/2022 9097-01-INC-73	10/24/2022 9097-01-INC-73	10/25/2022 9097-01-INC-73	10/25/2022 9097-01-INC-73	10/25/2022 9097-01-INC-73	10/25/2022 9097-01-INC-73	10/25/2022 9097-01-INC-73	10/26/2022 9097-01-INC-73	10/27/2022 9097-01-INC-73	10/27/2022 9097-01-INC-73	10/27/2022 9097-01-INC-73	10/27/2022 9097-01-INC-73	10/28/2022 9097-01-INC-73	10/28/2022 9097-01-INC-73	10/28/2022 9097-01-INC-73	10/28/2022 9097-01-INC-73	10/29/2022 9097-01-INC-73	10/29/2022 9097-01-INC-73	10/30/2022 9097-01-INC-73	10/30/2022 9097-01-INC-73	10/31/2022 9097-01-INC-73	10/31/2022 9097-01-INC-73	10/31/2022 9097-01-INC-73	10/31/2022 9097-01-INC-73		1077/2022 9097-01-INC-SCUM 122							
FIELDS POINT WWTI CAK	FIELDS POINT WWTI CAK	FIELDS POINT WWTI CAK	FIELDS POINT WWTI CAK	FIELDS POINT WWTI CAK	FIELDS POINT WWTI CAK	FIELDS POINT WWTH CAK	FIELDS POINT WWTH CAK	FIELDS POINT WWTI CAK	FIELDS POINT WWTI CAK	FIELDS POINT WWTI CAK	FIELDS POINT WWTI CAK	FIELDS POINT WWTI CAK	FIELDS POINT WWTI CAK	FIELDS POINT WW'TI CAK	FIELDS POINT WWTI CAK	FIELDS POINT WWTI CAK	FIELDS POINT WWTI CAK	FIELDS POINT WWTI CAK	FIELDS POINT WWTI CAK	FIELDS POINT WWTI CAK	FIELDS POINT WWTI CAK	FIELDS POINT WWTH CAK	FIELDS POINT WWTI CAK	FIELDS POINT WWTI CAK	FIELDS POINT WWTI CAK	FIELDS POINT WWTI CAK	FIELDS POINT WWTI CAK	FIELDS POINT WWTI CAK	FIELDS POINT WWTI CAK	FIELDS POINT WWTI CAK	FIELDS POINT WWTI CAK		FIELDS POINT WWTI LIQ			
97 01 97 01		-	-						32			10																					10 26			
743076 759097 PROV SOILS-FIELDS POINT 9097 743075 759097 PROV SOILS-FIELDS POINT 9097	746898 759057 PROV SOILS -FIELDS POINT 9097	743077 759097 PROV SOILS-FIELDS POINT 9097	746899 759097 PROV SOILS-FIELDS POINT 9097	746901 759097 PROV SOILS-FIELDS POINT 9097	746900 759097 PROV SOILS-FIELDS POINT 9097	746902 759097 PROV SOILS-FIELDS POINT 9097		746904 759097 PROV SOILS-FIELDS POINT 9097	746906 759097 PROV SOILS-FIELDS POINT 9097	746905 759097 PROV SOILS-FIELDS POINT 9097	750058 759097 PROV SOILS-FIELDS POINT 9097	750060 759097 PROV SOILS-FIELDS POINT 9097	746908 759097 PROV SOILS-FIELDS POINT 9097	746907 759097 PROV SOILS-FIELDS POINT 9097	750037 759097 PROV SOILS-FIELDS POINT 9097	750067 759097 PROV SOILS-FIELDS POINT 9097	750071 759097 PROV SOILS-FIELDS POINT 9097	750068 759097 PROV SOILS-FIELDS POINT 9097	750063 759097 PROV SOILS-FIELDS POINT 9097	750078 759097 PROV SOILS-FIELDS POINT 9097	750080 759097 PROV SOILS-FIELDS POINT 9097	750075 759097 PROV SOILS-FIELDS POINT 9097	750074 759097 PROV SOILS-FIELDS POINT 9097	750084 759097 PROV SOILS-FIELDS POINT 9097									733640 759097 PROV SOILS-FIELDS POINT 9097	ā		
743076	TAGROR	743077	746899	746901	746900	746902	746903	746904	746906	746905	750058	750060	746908	746907	750037	750067	750071	750068	750063	750078	750080	750075	750074	750084	750083	750192	750197	753396	750204	750198	753199		733640			



### Invoice

50 Synag 435 Williams Baltimore MD 21220	ro Northea Ct, Suite 100	st, LL	.C		Custome 70-NBC110	1		oc No.
Bill To Narragansett Ba Attn: A/P Depa One Service Ro Providence RI United States	ad X()	#3	174315 632625	5	12	E-M	AILED	
Terms Net 30	Due Date 12/1/2022	PO :	# 93 (BP OCT 2022)	Project 008365 7500	000 PROV SO	IL-BUCKI	LIN POINT	
Plant BUCKLIN POINT	An order description of the second	antity 163.79	Description WOONSOCKET CAKE D	DISPOSAL	and the second	OM ry Ton	Rate 533.65	Amount 87,406.53
H	1/53480	)	1			Invoid	e Total	\$87,406.53

#### Please note new remittance info below:

Remit To	
Synagro Technologies, Inc PO BOX 1367 Albany, NY 12201-1367	

Finance Charges will be applied to Past Due Invoices, For more information please contact Brandy Bolyard at (410) 537-6152 or email

Account Statement					
Current	1-30 Days	31-60 Days	61-90 Days	Over 90 Days	Acct Balance
492,542.94	0.00	0.00	0.00	0.00	\$492,542.94

Where Applied	RI-PR-00INC-0-NETC-	RI-PR-00INC-0-NETC-	RI-PR-00INC-0-NETC-	RI-PR-00INC-0-NETC-	RI-PR-00INC-0-NETC-	RI-PR-DOINC-0-NETC-	RI-PR-00INC-0-NETC-	RI-PR-00INC-0-NETC-	RI-PR-DOINC-0-NETC-	RI-PR-DOINC-0-NETC-	RI-PR-00INC-0-NETC-	RI-PR-00INC-0-NETC-	RI-PR-DOINC-0-NETC-	RI-PR-00INC-0-NETC-	RI-PR-00INC-0-NETC-	RI-PR-00INC-0-NETC-	RI-PR-00INC-0-NETC-	RI-PR-00INC-0-NETC-	RI-PR-00INC-0-NETC-	RI-PR-COINC-0-NETC-	RI-PR-00INC-0-NETC-	RI-PR-00INC-0-NETC-	RI-PR-00INC-0-NETC-	RI-PR-COINC-0-NETC-	RI-PR-COINC-0-NETC-		
Where	RI-PR-00IN	RI-PR-00IN	RI-PR-00IN	RI-PR-00IN	RI-PR-00IN	FI-PR-DOIN	FI-PR-00IN	FI-PR-00IN	RI-PR-00IN	RI-PR-00IN	RI-PR-00IN	FI-PR-00IN	RI-PR-DOIN	FI-PR-00IN	RI-PR-00IN	RI-PR-00IN	RI-PR-00IN	RI-PR-00IN	RI-PR-COIN	RI-PR-COIN	RI-PR-00IN	RI-PR-COIN	RI-PR-COIN	RI-PR-COIN	RI-PR-COIN		
Billing Quantity	7.29	4.99	5.40	4.43	4,94	6.66	7.33	7.25	7.25	7.34	6.83	6.68	6.30	6.63	6.63	6.65	7.31	6,64	6.39	6.52	6.25	7.65	6.98	7.08	6.40	163.79	
10	61800	44200	49380	40240	43860	54600	58200	59320	58660	59580	55600	55540	54240	58220	59900	60440	67280	59880	56540	55700	55400	65500	58740	60880	54720	1,408,420.0	
UOM (Billing) Net Weight	Dry Ton	Dry Ton	Dry Ton	Drv Ton	Dry Ton	Dry Ton	Dry Ton	Dry Ton	Dry Ton		Dry Ton	Dry Ton	Dry Ton	Dry Ton	Dry Ton	Dry Ton	Dry Ton	Dry Ton	Dry Ton	Dry Ton	Dry Ton	Dry Fon	Dry Ton	Dry Ton	Dry Ton		
% Solid Actual Ticket UOM	23.59 Pound	22.56 Pound	21.86 Pound	22.03 Pound	22.53 Pound	24.38 Pound	25.19 Pound	24.43 Pound	24.71 Pound	24.63 Pound	24.55 Pound	24.04 Pound	23.23 Pound	22.76 Pound	22.14 Pound	22 Pound	21.73 Pound	22.17 Pound	22.61 Pound	23,4 Pound	22.57 Pound	23.37 Pound	23.77 Pound	23.26 Pound	23,39 Pound	580.9	
Tickets % Sol	6015101	6015102	6015103	6015104	6015105	6015106	6015107	6015108	6015109	6015110	6015111	6015112	6015113	6015114	6015115	6015116	6015117	6015118	6015119	6015120	6015121	6015122	6015123	6015124	6015125		
Billing Item Code	10/3/2022 9097-02-INC-73	0/4/2022 9097-02-INC-73	0/5/2022 9097-02-INC-73	10/8/2022 9/97-02-INC-73	9097-02-INC-73	10/8/2022 9097-02-INC-73	0/10/2022 9097-02-INC-73	0/12/2022 9097-02-INC-73	0/13/2022 9097-02-INC-73	10/14/2022 9097-02-INC-73	0/15/2022 9097-02-INC-73	0/16/2022 9097-02-INC-73	0/18/2022 9097-02-INC-73	0/19/2022 9097-02-INC-73	0/20/2022 9097-02-INC-73	0/21/2022 9097-02-INC-73	0/22/2022 9097-02-INC-73	9097-02-INC-73	0/24/2022 9097-02-INC-73	9097-02-INC-73	0/26/2022 9097-02-INC-73	9097-02-INC-73	0/28/2022 9097-02-INC-73	9097-02-INC-73	0/31/2022 9097-02-INC-73		
Date Loaded	10/3/2022	10/4/2022	10/5/2022	10/6/2022	10/10/02	10/8/2022	10/10/2022	10/12/2022	10/13/2022	10/14/2022	10/15/2022	10/16/2022	10/18/2022	10/19/2022	10/20/2022	10/21/2022	10/22/2022	10/23/2022	10/24/2022	10/25/2022	10/26/2022	10/27/2022	10/28/2022	10/29/2022	10/31/2022		
Sludge Type		TI CAK	TI CAK	TLCAK	TECAK	TICAK	TI CAK	TI CAK	TI CAK	TI CAK	TI CAK	TI CAK	TI CAK	TI CAK	TI CAK	TF CAK	TI CAK	TI CAK	TI CAK	TI CAK	TI CAK	TI CAK	TI CAK	TI CAK	TF CAK		
Plant Name	BUCKLIN POINT WWTF CAK	BUCKLIN POINT WWTF CAK	BLICKLIN POINT WWTF CAK	BLICKIN DOINT WWTE CAK	BUCKLIN POINT WWTF CAK	BLICKI IN POINT WWTI CAK	BUCKLIN POINT WWTI CAK	BUCKLIN POINT WWTI CAK	BUCKLIN POINT WWTI CAK	BUCKLIN POINT WWTI CAK	BUCKLIN POINT WWTF CAK	BUCKLIN POINT WWTF CAK	BUCKLIN POINT WWTF CAK	BUCKLIN POINT WWTF CAK	BUCKLIN POINT WWTF CAK	BUCKLIN POINT WWTF CAK	BUCKLIN POINT WWTI CAK	BUCKLIN POINT WWTH CAK	BUCKLIN POINT WWTI CAK	BLICKLIN POINT WWTF CAK	BUCKI IN POINT WWTB CAK	BUCKLIN POINT WWTF CAK	BUCKLIN POINT WWTE CAK	BUCKLIN POINT WWTF CAK	BUCKI IN POINT WWTF CAK		
Plant	0	1 8	18	3 8	3 8	8 8	10	0	02	02	02	05	8	10	8	02	05	10	10	18	1 8	18	18	60	18	ł	
RMS#	200 IN POINT 9097	TO IN DOINT 9007	NO IN POINT 9097	VALIN FORM 2001	VILIN FOINT 9097	TKLIN FOINT 9097	7606 TNIOG NI DC	760 IN POINT 9097	2600 TNION NITRO	XILIN POINT 9097	CKLIN POINT 9097	200 TNIOU NI DK	7606 TNIOG NI IXC	THE POINT 9097	THE POINT 9097	TKI IN POINT 9097	2KI IN POINT 9097	TKI IN POINT 9097	7609 TNIOU NI DA	TRU POINT 9097	VILIN DOINT 9097	TKLIN POINT 9097	TRU POINT 9097	TKI IN POINT 9097	TKI IN POINT 9097		
Project	76000 PROV SOIL-BLICKLIN POINT 9097		750000 PROVISOIL-BUCKLIN POINT 9093	720000 FROV SOIL-BUCKLIN FOINT	750000 PROV SOIL-BUCKLIN FOINT 9097	750000 PKOV SOIL-BOOKLIN POINT	75000 PROV SOIL-BLICKLIN POINT 9097	75000 PROV SOIL-BLICKI IN POINT	750000 PROV SOIL-BUCKLIN POINT 9097	750000 PROV SOIL-BUCKLIN POINT	750000 PROV SOIL-BUCKLIN POINT 9097	76000 PROV SOIL-BUCKLIN POINT 9097	75000 PROV SOIL-BUCKI IN POINT 9097	75000 PROV SOIL-BUCKI IN POINT 9097	75000 PROV SOIL BUCKLIN POINT 9097	75000 PROV SOIL-BUCKLIN POINT 9097	750000 PROV SOIL-BUCKLIN POINT 9097	TEDODO PROV SOIL-BLICKI IN POINT 9097	750000 PROV SOIL-BUCKI IN POINT	TEDOOD DROW SOIL BLICKLIN POINT 409	ZEDOOD PROVISOIL-BOCKEIN FOINT 9097	750000 PROV SOIL-BUCKLIN POINT 9092	760000 PROVISOIL-BUCKIIN POINT	75000 PROV SOIL-BUCKLIN POINT 9097	750000 PDOV SOIL-BUCKI IN POINT	Ital	101
Internal ID	1.4					133513 1312 131																					-
Internal ID	733508	000001	BUCCC1	133310	/33512	133513	736306	136800	736801	736802	736804	TABAT	TATOOR	742040	SANGAT	DV0CV2	742050	742064	100001	746907	160051	10005	070001	020001	769902	000001	

YOUR PARTNER FO 50 Syna 435 William Baltimore MD 21220 Bill To	Ŕoad	world PUIS	Custo 70-NB	$\frac{12}{12}$	11ED	
Terms Net 30	Due Date 12/31/2022	PO # 373121 (FP NOV 2022)	Project 008364 759097 PRO	v soils-fields		x 768
Plant FIELDS POINT FIELDS POINT	WWTP	antity Description	IOSOLIDS - WOONSOCKET IQUID SCUM LOADS	UOM Dry Ton Dry Ton	Rate 533.65	Amount 426,546,45 13,143.80

Invoice Total	\$439,690.25

PAID

CHECK #

11/0	1534	80
MUL	1221	00

Please note new remittance info below:

Remit To Synagro Technologies, Inc PO BOX 1367 Albany, NY 12201-1367

Finance Charges will be applied to Past Due Invoices, For more information please contact Brandy Bolyard at (410) 537-6152 or email

Account Statement					
Current	1-30 Days	31-60 Days	61-90 Days	Over 90 Days	Acct Balance
536,158.16	0.00	0.00	0.00	0.00	\$536,158.16

11/1/2022         11/1/2022         11/1/2022         11/1/2022         11/1/2022         11/1/2022         11/1/2022         11/1/2022         11/1/2022         10/1/2022 <t< th=""><th>6016088 6016088 6016087 6016084 6016085 6016089 6016090 6016093</th><th>9097 91 9097 91 9097 9097</th><th></th></t<>	6016088 6016088 6016087 6016084 6016085 6016089 6016090 6016093	9097 91 9097 91 9097 9097	
11/1/2022 11/2022 11/2022 11/2/2022	6016088 6016088 6016087 6016084 6016085 6016085 6016089 6016090		
11/1/2022 11/1/2022 11/2/2022	6016088 6016087 6016087 6016084 6016085 6016085 6016089		
11/1/2022 11/1/2022 11/2/2022 11/2/2022 11/2/2022 11/2/2022 11/2/2022 11/2/2022 11/2/2022 11/2/2022 11/3/2022 11/3/2022 11/3/2022 11/3/2022 11/4/2022 11/4/2022 11/4/2022 11/5/2022	6016088 6016088 6016087 6016086 6016085 6016085		
11/1/2022 11/1/2022 11/2/2022 11/2/2022 11/2/2022 11/2/2022 11/2/2022 11/2/2022 11/2/2022 11/2/2022 11/3/2022 11/3/2022 11/3/2022 11/3/2022 11/3/2022 11/3/2022 11/3/2022 11/3/2022 11/5/2022	6016088 6016087 6016084 6016086 6016085		759097 PROV SOILS-FIELDS
11/1/2022 11/1/2022 11/2/2022 11/2/2022 11/2/2022 11/2/2022 11/2/2022 11/2/2022 11/2/2022 11/3/2022 11/3/2022 11/3/2022 11/3/2022 11/3/2022 11/3/2022 11/3/2022 11/3/2022 11/3/2022 11/5/2022	6016088 6016087 6016084 6016086		759097 PROV SOILS-FIELDS
11/1/2022 11/2022 11/2/2022 11/2/2022 11/2/2022 11/2/2022 11/2/2022 11/2/2022 11/2/2022 11/3/2022 11/3/2022 11/3/2022 11/3/2022 11/3/2022 11/4/2022 11/4/2022 11/5/2022	6016088 6016087 6016084		759097 PROV SOILS-FIELDS
11/1/2022 11/2022 11/2/2022 11/2/2022 11/2/2022 11/2/2022 11/2/2022 11/2/2022 11/2/2022 11/3/2022 11/3/2022 11/3/2022 11/3/2022 11/3/2022 11/3/2022 11/3/2022 11/3/2022 11/3/2022 11/5/2022	6016088		759097 PROV SOILS-FIELDS
11/1/2022 11/2022 11/2/2022 11/2/2022 11/2/2022 11/2/2022 11/2/2022 11/2/2022 11/3/2022	6016088		
11/1/2022 11/2022 11/2/2022 11/2/2022 11/2/2022 11/2/2022 11/2/2022 11/2/2022 11/3/2022			759097 PROV SOILS-FIELDS
11/1/2022 11/2022 11/2022 11/2/2022 11/2/2022 11/2/2022 11/2/2022 11/2/2022 11/3/2022	6016079		759097 PROV SOILS-FIELDS
11/1/2022 11/2022 11/2/2022 11/2/2022 11/2/2022 11/2/2022 11/2/2022 11/2/2022 11/3/2022	6016081		759097 PROV SOILS-FIELDS
11/1/2022 11/2022 11/2/2022 11/2/2022 11/2/2022 11/2/2022 11/2/2022 11/3/2022 11/3/2022 11/3/2022 11/3/2022 11/3/2022 11/3/2022 11/4/2022 11/4/2022 11/5/2022 11/5/2022 11/5/2022 11/5/2022 11/5/2022 11/7/2022 11/7/2022 11/7/2022 11/7/2022 11/7/2022 11/5/2022 11/7/2022 11/7/2022 11/5/2022 11/7/2022	6016082	1 9097	759097 PROV SOILS-FIELDS
11/1/2022 11/2022 11/2/2022 11/2/2022 11/2/2022 11/2/2022 11/2/2022 11/3/2022 11/3/2022 11/3/2022 11/3/2022 11/3/2022 11/3/2022 11/4/2022 11/4/2022 11/5/2022 11/5/2022 11/5/2022 11/5/2022 11/7/2022 11/7/2022 11/7/2022 11/7/2022 11/7/2022 11/7/2022	6016083		759097 PROV SOILS-FIELDS
11/1/2022 11/2022 11/2/2022 11/2/2022 11/2/2022 11/2/2022 11/2/2022 11/2/2022 11/3/2022 11/3/2022 11/3/2022 11/3/2022 11/3/2022 11/3/2022 11/3/2022 11/3/2022 11/3/2022 11/3/2022 11/3/2022 11/3/2022 11/3/2022 11/3/2022 11/3/2022 11/3/2022 11/3/2022 11/3/2022 11/3/2022	6016080		759097 PROV SOILS-FIELDS
11/1/2022 11/2022 11/2/2022 11/2/2022 11/2/2022 11/2/2022 11/2/2022 11/2/2022 11/3/2022 11/3/2022 11/3/2022 11/3/2022 11/3/2022 11/3/2022 11/3/2022 11/3/2022 11/3/2022 11/3/2022 11/3/2022 11/3/2022 11/3/2022 11/3/2022 11/3/2022 11/3/2022 11/3/2022	6016077	40.000	759097 PROV SOILS-FIELDS
11/1/2022 11/2022 11/2/2022 11/2/2022 11/2/2022 11/2/2022 11/2/2022 11/2/2022 11/3/2022 11/3/2022 11/3/2022 11/3/2022 11/3/2022 11/3/2022 11/3/2022 11/3/2022 11/3/2022 11/3/2022 11/3/2022 11/3/2022 11/3/2022 11/3/2022 11/3/2022 11/3/2022	6016074		759097 PROV SOILS-FIELDS
11/1/2022 11/2022 11/2/2022 11/2/2022 11/2/2022 11/2/2022 11/2/2022 11/2/2022 11/3/2022 11/3/2022 11/3/2022 11/3/2022 11/3/2022 11/3/2022 11/3/2022 11/3/2022 11/3/2022 11/3/2022 11/3/2022 11/3/2022 11/3/2022 11/3/2022 11/3/2022 11/3/2022	6016076	1 9097	759097 PROV SOILS-FIELDS
11/1/2022 11/2022 11/2/2022 11/2/2022 11/2/2022 11/2/2022 11/2/2022 11/2/2022 11/3/2022 11/3/2022 11/3/2022 11/3/2022 11/3/2022 11/3/2022 11/3/2022 11/3/2022 11/3/2022 11/3/2022 11/3/2022 11/3/2022 11/3/2022 11/3/2022	6016078	9097	759097 PROV SOILS-FIELDS
11/1/2022 11/2022 11/2/2022 11/2/2022 11/2/2022 11/2/2022 11/2/2022 11/2/2022 11/3/2022 11/3/2022 11/3/2022 11/3/2022 11/4/2022 11/3/2022 11/3/2022 11/3/2022 11/3/2022 11/3/2022 11/3/2022 11/3/2022	6016075	11 9097	759097 PROV SOILS-FIELDS
11/1/2022 11/2022 11/2/2022 11/2/2022 11/2/2022 11/2/2022 11/2/2022 11/2/2022 11/3/2022 11/3/2022 11/3/2022 11/4/2022 11/4/2022 11/5/2022 11/5/2022 11/5/2022	6016073	11 9097	
11/1/2022 11/2022 11/2/2022 11/2/2022 11/2/2022 11/2/2022 11/2/2022 11/2/2022 11/3/2022 11/3/2022 11/3/2022 11/3/2022 11/4/2022 11/4/2022 11/5/2022 11/5/2022	6016072	11 9097	759097 PROV SOILS-FIELDS
11/1/2022 11/2022 11/2/2022 11/2/2022 11/2/2022 11/2/2022 11/2/2022 11/2/2022 11/3/2022 11/3/2022 11/3/2022 11/3/2022 11/4/2022 11/4/2022 11/4/2022 11/5/2022	6016071	1 9097	
11/1/2022 11/2022 11/2/2022 11/2/2022 11/2/2022 11/2/2022 11/2/2022 11/2/2022 11/3/2022 11/3/2022 11/3/2022 11/3/2022 11/3/2022 11/4/2022 11/4/2022	6016070	1 9097	
11/1/2022 11/2022 11/2/2022 11/2/2022 11/2/2022 11/2/2022 11/2/2022 11/2/2022 11/3/2022 11/3/2022 11/3/2022 11/3/2022 11/3/2022 11/3/2022 11/3/2022 11/3/2022 11/3/2022	6016068	1 9097	
11/1/2022 11/2022 11/2/2022 11/2/2022 11/2/2022 11/2/2022 11/2/2022 11/2/2022 11/3/2022 11/3/2022 11/3/2022 11/3/2022 11/3/2022 11/3/2022 11/3/2022	6016069	1 9097	758023 759097 PROV SOILS-FIELDS POINT 01
11/1/2022 11/2022 11/2/2022 11/2/2022 11/2/2022 11/2/2022 11/2/2022 11/2/2022 11/3/2022 11/3/2022 11/3/2022 11/3/2022 11/3/2022	6016067	11 9097	758020 759097 PROV SOILS-FIELDS POINT 01
11/1/2022 11/1/2022 11/2/2022 11/2/2022 11/2/2022 11/2/2022 11/2/2022 11/3/2022 11/3/2022 11/3/2022 11/3/2022	6016063	11 9097	
11/1/2022 11/1/2022 11/2/2022 11/2/2022 11/2/2022 11/2/2022 11/2/2022 11/3/2022 11/3/2022 11/3/2022	6016065	1 9097	758015 759097 PROV SOILS-FIELDS POINT 01
11/1/2022 11/1/2022 11/2/2022 11/2/2022 11/2/2022 11/2/2022 11/2/2022 11/3/2022 11/3/2022	6016064	11 9097	758014 759097 PROV SOILS-FIELDS POINT01
11/1/2022 11/1/2022 11/2/2022 11/2/2022 11/2/2022 11/2/2022 11/2/2022 11/2/2022	6016066	1 9097	758017 759097 PROV SOILS-FIELDS POINT 01
11/1/2022 11/1/2022 11/2/2022 11/2/2022 11/2/2022 11/2/2022 11/2/2022	6016062	1 9097	758010 759097 PROV SOILS-FIELDS POINT 01
11/1/2022 11/1/2022 11/2/2022 11/2/2022 11/2/2022 11/2/2022	6016057	1 9097	
11/1/2022 11/1/2022 11/2/2022 11/2/2022 11/2/2022	6016058	7606 11	
11/1/2022 11/1/2022 11/2/2022 11/2/2022	6016060		759097 PROV SOILS-FIELDS
11/1/2022 11/1/2022 11/2/2022	6016059	1 9097	
11/1/2022 11/1/2022	6016061	1 9097	
11/1/2022	6016052	1 9097	759097 PROV SOILS-FIELDS
	6016056	1 9097	759097 PROV SOILS-FIELDS
11/1/2022	6016055	1 9097	759097 PROV SOILS-FIELDS
11/1/2022 11/1/2022 9097-01-INC-73	6016054	1 9097	
11/1/2022	6016053		
104171273 11/22/2022 1	6016127		
104171476 11/22/2022 11/22/2022 9097-01-DISP	6016128	01 9097	771254 759097 PROV SOILS-FIELDS POINT 01

11/27/2022 11/27/2022 11/28/2022 11/28/2022 11/28/2022 11/28/2022 11/29/2022 11/29/2022 11/29/2022 11/29/2022 11/30/2022 11/30/2022 11/30/2022 11/30/2022
11/27/2022 9097-01-INC-73 11/27/2022 9097-01-INC-73 11/28/2022 9097-01-INC-73 11/28/2022 9097-01-INC-73 11/28/2022 9097-01-INC-73 11/29/2022 9097-01-INC-73 11/29/2022 9097-01-INC-73 11/29/2022 9097-01-INC-73 11/30/2022 9097-01-INC-73 11/30/2022 9097-01-INC-73 11/30/2022 9097-01-INC-73

CAK CAK	Pound Pound Pound	Dry Ton Dry Ton	97620	28860 30560 28620	59620 51720 69000		29.81 25.86 34.50
CAK	Pound	Dry Ton	97620	28620	69000		34.50
CAK	Pound	Dry Ton	39760	30480	59280	59280 29.64	
CAK	Pound	Dry Ton	87480 23700	28560	58920	58920 29.46 65000 33 50	
CAK	Pound	Dry Ton	84940	28520	56420		28.21
CAK	Pound	Dry Ton	84900	30500	54400		27.20
CAK	Pound	Dry Ton	77200	30620	46580		23.29
CAK	Pound	Dry Ton	94300	28860	65440		32.72
CAK	Pound	Dry Ton	91340	28680	62660		31.33
CAK	Pound	Dry Ton	83060	28720	54340	54340 27.17	
CAK	Pound	Dry Ton	86240	30460	55780	-25	27.89
CAK	Pound	Dry Ton	91440	28720	62720		31.36
CAK	Pound	Dry Ton	92560 89680	30240 28460	62320		62320
CAK	Pound	Dry Ton	83580	30360		53220	53220 26.61
CAK	Pound	Dry Ton	91360	29140		62220	62220 31.11
CAK	Pound	Dry Ton	85360	30040	55320		55320
CAK	Pound	Dry Ton	92380	30600	61780		30.89
CAK	Pound	Dry Ton	91760	30340 29000	561420	61420 30.71 56140 28.07	
CAK	Pound	Dry Ton	84540	28860	55680		27.84
CAK	Pound	Dry Ton	86440	30040	56400		28.20
CAK	Pound	Dry Ton	81300	28780	52520	52520 26.26	
CAK	Pound	Dry Ton	90120	30460	59660		29.83
CAK	Pound	Dry Ton	87860	28700	59160		29.58
CAK	Pound	Dry Ton	84820	30340	54480		27.24
CAK	Pound	Dry Ton	94020 03640	30240	63780	63780 31.89	
CAK	Pound	Dry Ton	83140	28900	54240		27.12
CAK	Pound	Dry Ton	80820	30340	50480		25.24
CAK	Pound	Dry Ton	81600	29740	51860		25.93
CAK	Pound	Dry Ton	80640	28780	51860	51860 25.93	
CAK	Pound	Dry Ton	73160	28480	44680		22.34
CAK	Pound	Dry Ton	84820	30360	54460		27.23
CAK	Pound	Dry Ton	78200	28/40	49460		24./3
CAK	Pound	Dry Ton	085380	30220	56160	56160 28.08	

| CAK                 |
|---------------------|---------------------|---------------------|---------------------|---------------------|---------------------|---------------------|---------------------|---------------------|---------------------|---------------------|---------------------|---------------------|---------------------|---------------------|---------------------|---------------------|---------------------|---------------------|---------------------|---------------------|---------------------|---------------------|---------------------|---------------------|---------------------|---------------------|---------------------|---------------------|---------------------|---------------------|---------------------|---------------------|---------------------|---------------------|---------------------|---------------------|---------------------|---------------------|---------------------|---------------------|---------------------|---------------------|---------------------|---------------------|
| Pound               |
Dry Ton	Drv Ton	Dry Ton																																										
91380	89300	78940	89280	85640	80480	89400	82250	78360	87640	83960	83840	00068	81180	77860	80360	92580	87180	72100	65620	78100	81460	88720	82500	89500	88500	63520	85940	82960	88220	82600	87680	89380	91000	85500	86120	08603	78940	91240	83240	91060	91740	82980	78820	88440
30500	29800	29480	30680	29320	29660	29000	29440	29680	28920	28820	29180	28740	33520	29560	28560	32440	32600	32380	28820	28780	32460	28760	29000	28960	28500	28560	28920	28660	28540	30460	28480	29980	28700	29000	30240	30000	28500	30660	30800	30800	30420	31040	29440	28920
60880	59500	49460	58600	56320	50820	60400	52810	48680	58720	55140	54660	60260	47660	48300	51800	60140	54580	39720	36800	49320	49000	59960	53500	60540	60000	34960	57020	54300	59680	52140	59200	59400	62300	56500	55880	50980	50440	60580	52440	60260	61320	51940	49380	59520
30.44	29.75	24.73	29.30	28.16	25.41	30.20	26.41	24.34	29.36	27.57	27.33	30.13	23.83	24.15	25.90	30.07	27.29	19.86	18.40	24.66	24.50	29.98	26.75	30.27	30.00	17.48	28.51	27.15	29.84	26.07	29.60	29.70	31.15	28.25	27.94	25.49	25.22	30.29	26.22	30.13	30.66	25.97	24.69	29.76
27.04	27.02	27.02	27.02	26.2	26.93	26.93	26.93	26.93	26.72	26.72	26.72	26.4	26.4	27.28	27.28	25.79	25.79	25.01	25.01	25.01	27.29	27.29	27.29	27.29	27.29	27.81	27.81	27.81	27.81	26.56	26.56	26.56	26.56	35.48	35.48	35.48	35.48	31.44	31.44	30.64	30.64	27.56	27.56	27.56
8.23	8.04	6.68	7.92	7.38	6.84	8.13	7.11	6.56	7.85	7.37	7.30	7.95	6.29	6.59	7.07	7.76	7.04	4.97	4.60	6.17	6.69	8.18	7.30	8.26	8.19	4.86	7.93	7.55	8.30	6.92	7.86	7.89	8.27	10.02	9.91	9.04	8.95	9.52	8.24	9.23	9.39	7.16	6.81	8.20
RI-PR-DUINC-D-NEIC-	RI-PR-00INC-0-NETC-																																											

	799.30	2864.28	2,897.47	5794930	3095440	8890370			
RI-PR-00INC-0-NETC-	7.26	27.33	26.58	53160	32800	85960	Dry Ton	Pound	CAK
RI-PR-00INC-0-NETC-	7.39	27.33	27.02	54040	30740	84780	Dry Ton	Pound	CAK
RI-PR-00INC-0-NETC-	7.90	27.33	28.90	57800	31520	89320	Dry Ton	Pound	CAK
RI-PR-00INC-0-NETC-	7.03	27.33	25.73	51460	29160	80620	Dry Ton	Pound	CAK
RI-PR-00INC-0-NETC-	7.19	27.05	26.58	53160	35720	03888	Dry Ton	Pound	CAK
RI-PR-00INC-0-NETC-	7.54	27.05	27.88	55760	29040	84800	Dry Ton	Pound	CAK
RI-PR-00INC-0-NETC-	8.16	27.05	30.16	60320	28940	89260	Dry Ton	Pound	CAK
RI-PR-00INC-0-NETC-	7.42	27.05	27.42	54840	28620	83460	Dry Ton	Pound	CAK
RI-PR-00INC-0-NETC-	5.82	27.05	21.50	43000	28760	71760	Dry Ton	Pound	CAK
RI-PR-00INC-0-NETC-	7.78	28.35	27.45	54900	32420	87320	Dry Ton	Pound	CAK
RI-PR-00INC-0-NETC-	8.18	28.35	28.86	57720	28720	86440	Dry Ton	Pound	CAK
RI-PR-00INC-0-NETC-	8.21	28.35	28.97	57940	32300	90240	Dry Ton	Pound	CAK
RI-PR-00INC-0-NETC-	8.84	28.35	31.17	62340	28720	91060	Dry Ton	Pound	CAK
RI-PR-00INC-0-NETC-	6.80	26.69	25.49	50980	30600	81580	Dry Ton	Pound	CAK
RI-PR-00INC-0-NETC-	7.17	26.69	26.88	53760	28740	82500	Dry Ton	Pound	CAK

SYNAGE YOUR PARTNER FOR A CLEANER. GREEN 50 Synagro Northe 435 Williams Ct, Suite 100 Baltimore MD 21220	east, LLC	Linvoice Custome 70-NBC110		Doc No. 4487
Bill To Narragansett Bay Commission Attn: A/P Department One Service Road Providence RI 2905 United States	374515	Grn (	P32789	
Terms Due Date	PO#	Project		
Net 30 12/31/2022	373793 (BP NOV 2022)	008365 750000 PROV SO	IL-BUCKLIN POINT	
Plant Q BUCKLIN POINT WWTP	uantity Description 180.77 WOONSOCKET CAKE DI		OM Rate ry Ton 533.6	Amount 5 96,467.91
			Invoice Total	\$96,467,91



PAID

DEC 2 0 2022 CHECK #

Please note new remittance info below:

Remit To	
Synagro Technologies, Inc PO BOX 1367 Albany, NY 12201-1367	

Finance Charges will be applied to Past Due Invoices, For more information please contact Brandy Bolyard at (410) 537-6152 or email

Account Statement						
Current	1-30 Da	ys	31-60 Days	61-90 Days	Over 90 Days	Acct Balance
536,158.16		0.00	0.00	0.00	0.00	\$536,158.16

					750000 PROV SOIL-BUCKLIN POINT 02		769950 750000 PROV SOIL-BUCKLIN POINT 02		750000 PROV SOIL-BUCKLIN POINT 02					750000 PROV SOIL-BUCKLIN POINT 02	750000 PROV SOIL-BUCKLIN POINT 02			750000 PROV SOIL-BUCKLIN POINT 02	750000 PROV SOIL-BUCKLIN POINT 02				758004 750000 PROV SOIL-BUCKLIN POINT 02	759514 750000 PROV SOIL-BUCKLIN POINT 02	757999 750000 PROV SOIL-BUCKLIN POINT 02	0 750000 PROV SOIL-BUCKLIN POINT 02	Internal ID Project Plant
	9097	9097	7606	9097	9097	9097	2606	9097	9097	2606	9097	9097	9097	9097	9097	9097	9097	9097	9097	9097	9097	9097	9097	9097	9097	9097	RMS# Truck Num
	6015151	6015150	÷	6015148	6015147	6015146	6015145	6015144	5015143	6015142	6015141	6015140	6015139	6015138	6015137	6015136	6015135	6015134	6015133	6015132	6015131	6015130	6015129	6015128	6015127	6015126	Ticket#
			104176050																								Delivery Ticket# Da
	11/30/2022	11/29/2022	11/28/2022	11/27/2022	11/25/2022	11/24/2022	11/23/2022	11/22/2022	11/21/2022	11/20/2022	11/19/2022	11/18/2022	11/17/2022	11/16/2022	11/15/2022	11/14/2022	11/11/2022	11/10/2022	11/9/2022	11/8/2022	11/7/2022	11/5/2022	11/4/2022	11/3/2022	11/2/2022	11/1/2022	Date Loaded
	11/30/2022 9097-02-INC-73	11/29/2022 9097-02-INC-73	11/28/2022 9097-02-DISP2	11/27/2022 9097-02-INC-73	11/25/2022 9097-02-INC-73	11/24/2022 9097-02-INC-73	11/23/2022 9097-02-INC-73	11/22/2022 9097-02-INC-73	11/21/2022 9097-02-INC-73	11/20/2022 9097-02-INC-73	11/19/2022 9097-02-INC-73	11/18/2022 9097-02-INC-73	11/17/2022 9097-02-INC-73	11/16/2022 9097-02-INC-73	11/15/2022 9097-02-INC-73	11/14/2022 9097-02-INC-73	11/11/2022 9097-02-INC-73	11/10/2022 9097-02-INC-73	11/9/2022 9097-02-INC-73	11/8/2022 9097-02-INC-73	11/7/2022 9097-02-INC-73	11/5/2022 9097-02-INC-73	11/4/2022 9097-02-INC-73	11/3/2022 9097-02-INC-73	11/2/2022 9097-02-INC-73	11/1/2022 9097-02-INC-73	Date Applied Billing hem Code
	CAK	CAK	CAK	CAK	CAK	CAK	CAK	CAK	CAK	CAK	CAK	CAK	CAK	CAK	CAK	CAK	CAK	CAK	CAK	CAK	CAK	CAK	CAK	CAK	CAK	CAK	RMS Product Type
	Pound	Pound	Pound	Pound	Pound	Pound	Pound	Pound	Pound	Pound	Pound	Pound	Pound	Pound	Pound	Pound	Pound	Pound	Pound	Pound	Pound	Pound	Pound	Pound	Pound	Pound	Ticket UOM
	Dry Ton	Dry Ton	Dry Ton	Dry Ton	Dry Ton	Dry Ton	Dry Ton	Dry Ton	Dry Ton	Dry Ton	Dry Ton	Dry Ton	Dry Ton	Dry Ton	Dry Ton	Dry Ton	Dry Ton	Dry Ton	Dry Ton	Dry Ton	Dry Ton	Dry Ton	Dry Ton	Dry Ton	Dry Ton	Dry Ton	Billing LOM
2,383,500.0 804,100.0 1,579,400.0	90040	96860	99720	91880	93980	94620	94440	89720	92660	88500	91460	75000	94680	92720	95580	92360	93880	92640	96020	94100	90380	90540	88900	84580	91320	86920	Gross
4,100.0 1,57	30720	33360	33260	32760	28840	32600	29040	30980	30320	30780	41450	28900	32780	29340	30520	30420	28940	30380	30920	31400	29100	29860	30240	29140	29080	28950	Tare No
	59320	63500	66460	59120	65140	62020	65400	58740	62340	57720	50000	46100	61900	63380	65060	61940	64940	62260	65100	62700	61280	60680	09986	55440	62240	57960	Net Weight M
789.70	29.66	31.75	33.23	29.56	32.57	31.01	32.70	29.37	31.17	28.86	25.00	23.05	30.95	31.69	32.53	30,97	32.47	31.13	32.55	31.35	30.64	30.34	29.33	21.12	31.12		2
595.4 18	21.56											-33													1		D
180.77	6.40 RI-PR-00INC-0-NETC-	7.39 RI-PR-00INC-0-NETC-	7.35 RI-PR-0LFIL-0-RIRC-	-	7.48 RI-PR-00INC-0-NETC-		-		~	6.77 RI-PR-00INC-0-NETC-							7.23 RI-PR-00INC-0-NETC-	~					-		7.29 RI-PR-00INC-0-NETC-		- 22/

			30-Nov	29-Nov	28-Nov	27-Nov	26-Nov	25-Nov	24-Nov	23-Nov	22-Nov	21-Nov	20-Nov	19-Nov	18-Nov	17-Nov	16-Nov	15-Nov	14-Nov	13-Nov	12-Nov	11-Nov	10-Nov	9-Nov	8-Nov	7-Nov	6-Nov	5-Nov	4-Nov	3-Nov	2-Nov	1-Nov	Nov-22 M
			29.66	31.75	33.23	29.56		32.57	31.01	32.7	29.37	31.17	28.86	25	23.05	30.95	31.69	32.53	30.97			32.47	31.13	32.55	31.35	30.64		30.34	29.33	27.72	31.12	28.98	Nov-22 WT-WOON WT-JHSTN
	TOTAL																																ISTN
Total Dry Tons	789.7	0	29.66	31.75	33.23	29.56	0	32.57	31.01	32.7	29.37	31.17	28.86	25	23.05	30.95	31.69	32.53	30.97	0	0	32.47	31.13	32.55	31.35	30.64	0	30.34	29.33	27.72	31.12	28.98	TOTAL BP
	0.00	0.00	21.56	23.28	22.12	22.14	22.15	22.97	23.05	23.13	23.74	23.72	23.47	24.00	23.04	23.13	22.66	23.35	22.12			22.28	22.44	23.57	22.79	21.77		22.50	23.17	22.41	23.43	23.56	P FI
180.77 \$96,468	180.77	0.00	6.39	7.39	7.35	6.54	0.00	7.48	7.15	7.56	6.97	7.39	6.77	6.00	5.31	7.16	7.18	7.60	6.85			7.23	6.99	7.67	7.14	6.67		6.83	6.80	6.21	7.29	6.83	533.65
ТО			30-Nov	29-Nov	28-Nov	27-Nov	26-Nov	25-Nov	24-Nov	23-Nov	22-Nov	21-Nov	20-Nov	19-Nov	18-Nov	17-Nov	16-Nov	15-Nov	14-Nov	13-Nov	12-Nov	11-Nov	10-Nov	9-Nov	8-Nov	7-Nov	6-Nov	5-Nov	4-Nov	3-Nov	2-Nov	1-Nov	
Grit & Rags Total Tons		31	30	29	28	27	26	25	24	23	22	21	20	19	18	17	16	15	14	13	12	11	10	9	8	7	9	сı	4	ω	2	1	F
	25.46		11.06															9.63														4.77	RAGS \$GI
32.56 \$4,884	7.10				7.10																												\$ GRIT \$150.00
\$2,116																																	
	0.00																																Liquid Hau BP
	49.56	2.00	3.04	1.70	1.66		1.80	1.68		2.82	2.34	1.75	1.51	0.82	2.44	2.48	1.76	1.87	1.74				2.02	1.76	1.63	2.00		2.64	2.57	2.16	1.62	1.66	Li DT
	0.00																																-

Project	Date Loaded	Ticket# Ti	Ticket UOM
008364 NARRAGANSETT BAY COMMISSION (70-NBC110) : 759097 PROV SOILS-FIELDS POINT		123	allon
008364 NARRAGANSETT BAY COMMISSION (70-NBC110) : 759097 PROV SOILS-FIELDS POINT	11/1/2022	6016052 Pound	ound
008364 NARRAGANSETT BAY COMMISSION (70-NBC110) : 759097 PROV SOILS-FIELDS POINT	11/1/2022	6016053 Pound	ound
008364 NARRAGANSETT BAY COMMISSION (70-NBC110) : 759097 PROV SOILS-FIELDS POINT	11/1/2022	6016054 Pound	ound
NARRAGANSETT BAY COMMISSION (70-NBC110): 759097	11/1/2022	6016055 Pound	ound
008364 NARRAGANSETT BAY COMMISSION (70-NBC110) : 759097 PROV SOILS-FIELDS POINT	11/1/2022	6016056 Pound	ound
008364 NARRAGANSETT BAY COMMISSION (70-NBC110) : 759097 PROV SOILS-FIELDS POINT	11/2/2022	6016057 Pound	bund
008364 NARRAGANSETT BAY COMMISSION (70-NBC110) : 759097 PROV SOILS-FIELDS POINT	11/2/2022	6016058 Pound	bund
008364 NARRAGANSETT BAY COMMISSION (70-NBC110) : 759097 PROV SOILS-FIELDS POINT	11/2/2022	6016059 Pound	bund
008364 NARRAGANSETT BAY COMMISSION (70-NBC110) : 759097 PROV SOILS-FIELDS POINT	11/2/2022	6016060 Pound	bund
008364 NARRAGANSETT BAY COMMISSION (70-NBC110) : 759097 PROV SOILS-FIELDS POINT	11/2/2022	6016061 Pound	bund
008364 NARRAGANSETT BAY COMMISSION (70-NBC110) : 759097 PROV SOILS-FIELDS POINT	11/3/2022	6016062 Pound	bund
008364 NARRAGANSETT BAY COMMISSION (70-NBC110) : 759097 PROV SOILS-FIELDS POINT	11/3/2022	6016063 Pound	bund
008364 NARRAGANSETT BAY COMMISSION (70-NBC110) : 759097 PROV SOILS-FIELDS POINT	11/3/2022	6016064 Pound	bund
008364 NARRAGANSETT BAY COMMISSION (70-NBC110) : 759097 PROV SOILS-FIELDS POINT	11/3/2022	6016065 Pound	bund
008364 NARRAGANSETT BAY COMMISSION (70-NBC110) : 759097 PROV SOILS-FIELDS POINT	11/3/2022	6016066 Pound	bund
008364 NARRAGANSETT BAY COMMISSION (70-NBC110) : 759097 PROV SOILS-FIELDS POINT	11/4/2022	6016067 Pound	pund
008364 NARRAGANSETT BAY COMMISSION (70-NBC110) : 759097 PROV SOILS-FIELDS POINT	11/4/2022	6016068 Pound	pund
008364 NARRAGANSETT BAY COMMISSION (70-NBC110) : 759097 PROV SOILS-FIELDS POINT	11/4/2022	6016069 Pound	bund
008364 NARRAGANSETT BAY COMMISSION (70-NBC110) : 759097 PROV SOILS-FIELDS POINT	11/5/2022	6016070 Pound	bund
008364 NARRAGANSETT BAY COMMISSION (70-NBC110) : 759097 PROV SOILS-FIELDS POINT	11/5/2022	6016071 Pound	bund
008364 NARRAGANSETT BAY COMMISSION (70-NBC110) : 759097 PROV SOILS-FIELDS POINT	11/6/2022	6016072 Pound	bund
008364 NARRAGANSETT BAY COMMISSION (70-NBC110) : 759097 PROV SOILS-FIELDS POINT	11/6/2022	6016073 Pound	bund
008364 NARRAGANSETT BAY COMMISSION (70-NBC110) : 759097 PROV SOILS-FIELDS POINT	11/7/2022	6016074 Pound	bund
008364 NARRAGANSETT BAY COMMISSION (70-NBC110) : 759097 PROV SOILS-FIELDS POINT	11/7/2022	6016075 Pound	bund
008364 NARRAGANSETT BAY COMMISSION (70-NBC110) : 759097 PROV SOILS-FIELDS POINT	11/7/2022	6016076 Pound	bund
008364 NARRAGANSETT BAY COMMISSION (70-NBC110) : 759097 PROV SOILS-FIELDS POINT	11/7/2022	6016077 Pound	bund
008364 NARRAGANSETT BAY COMMISSION (70-NBC110) : 759097 PROV SOILS-FIELDS POINT	11/7/2022	6016078 Pound	bund
008364 NARRAGANSETT BAY COMMISSION (70-NBC110) : 759097 PROV SOILS-FIELDS POINT	11/8/2022	6016079 Pound	bund
008364 NARRAGANSETT BAY COMMISSION (70-NBC110) : 759097 PROV SOILS-FIELDS POINT	11/8/2022	6016080 Pound	bund
008364 NARRAGANSETT BAY COMMISSION (70-NBC110) : 759097 PROV SOILS-FIELDS POINT	11/8/2022	6016081 Pound	bund
008364 NARRAGANSETT BAY COMMISSION (70-NBC110) : 759097 PROV SOILS-FIELDS POINT	11/8/2022	6016082 Pound	bund
008364 NARRAGANSETT BAY COMMISSION (70-NBC110) : 759097 PROV SOILS-FIELDS POINT	11/8/2022	6016083 Pound	bund

BAY COMMISSION (7:0-NBC110): 75:9097 PROV SOILS-FIELDS POINT         11/9/2022           BAY COMMISSION (7:0-NBC110): 75:9097 PROV SOILS-FIELDS POINT         11/10/2022           BAY COMMISSION (7:0-NBC110): 75:9097 PROV SOILS-FIELDS POINT         11/10/2022           BAY COMMISSION (7:0-NBC110): 75:9097 PROV SOILS-FIELDS POINT         11/10/2022           BAY COMMISSION (7:0-NBC110): 75:9097 PROV SOILS-FIELDS POINT         11/11/2022           BAY COMMISSION (7:0-NBC110): 75:9097 PROV SOILS-FIELDS POINT         11/14/2022           BAY COMMISSION (7:0-NBC110): 75:9097 PROV SOILS-FIELDS POINT         11/14/2022           BAY COMMISSION (7:0-NBC110): 75:9097 PROV SOILS-FIELDS POINT         11/14/2022           BAY COMMISSION (7:0-NBC110)	6016117 Pound	11/17/2022	008364 NARRAGANSETT BAY COMMISSION (70-NBC110) : 759097 PROV SOILS-FIELDS POINT
BAY COMMISSION (7)-NBC110]: 759097 PROV SOILS-FIELDS POINT         11/9/2022           BAY COMMISSION (7)-NBC110]: 759097 PROV SOILS-FIELDS POINT         11/19/2022           BAY COMMISSION (7)-NBC110]: 759097 PROV SOILS-FIELDS POINT         11/10/2022           BAY COMMISSION (7)-NBC110]: 759097 PROV SOILS-FIELDS POINT         11/10/2022           BAY COMMISSION (7)-NBC110]: 759097 PROV SOILS-FIELDS POINT         11/11/2022           BAY COMMISSION (7)-NBC110]: 759097 PROV SOILS-FIELDS POINT         11/14/2022           BAY COMMINSSION (7)-NBC110]: 759097 PROV SOILS-FIELDS POINT	6016116 Pound	11/17/2022	(70-NBC110):
BAY COMMISSION (70-NBC110) : 759097 PROV SOILS-FIELDS POINT         11/9/2022           BAY COMMISSION (70-NBC110) : 759097 PROV SOILS-FIELDS POINT         11/9/2022           BAY COMMISSION (70-NBC110) : 759097 PROV SOILS-FIELDS POINT         11/9/2022           BAY COMMISSION (70-NBC110) : 759097 PROV SOILS-FIELDS POINT         11/10/2022           BAY COMMISSION (70-NBC110) : 759097 PROV SOILS-FIELDS POINT         11/10/2022           BAY COMMISSION (70-NBC110) : 759097 PROV SOILS-FIELDS POINT         11/10/2022           BAY COMMISSION (70-NBC110) : 759097 PROV SOILS-FIELDS POINT         11/10/2022           BAY COMMISSION (70-NBC110) : 759097 PROV SOILS-FIELDS POINT         11/11/2022           BAY COMMISSION (70-NBC110) : 759097 PROV SOILS-FIELDS POINT         11/12/2022           BAY COMMISSION (70-NBC110) : 759097 PROV SOILS-FIELDS POINT         11/12/2022           BAY COMMISSION (70-NBC110) : 759097 PROV SOILS-FIELDS POINT         11/12/2022           BAY COMMISSION (70-NBC110) : 759097 PROV SOILS-FIELDS POINT         11/12/2022           BAY COMMISSION (70-NBC110) : 759097 PROV SOILS-FIELDS POINT         11/12/2022           BAY COMMISSION (70-NBC110) : 759097 PROV SOILS-FIELDS POINT         11/14/2022           BAY COMMISSION (70-NBC110) : 759097 PROV SOILS-FIELDS POINT         11/14/2022           BAY COMMISSION (70-NBC110) : 759097 PROV SOILS-FIELDS POINT         11/14/2022               BAY COMMISSION (70-NBC110) : 759097 PROV S	6016115 Pound	11/17/2022	008364 NARRAGANSETT BAY COMMISSION (70-NBC110) : 759097 PROV SOILS-FIELDS POINT
$\begin{array}{c c c c c c c c c c c c c c c c c c c $	6016114 Pound	11/17/2022	008364 NARRAGANSETT BAY COMMISSION (70-NBC110) : 759097 PROV SOILS-FIELDS POINT
POINT11/9/2022POINT11/9/2022POINT11/9/2022POINT11/9/2022POINT11/10/2022POINT11/10/2022POINT11/10/2022POINT11/10/2022POINT11/10/2022POINT11/11/2022POINT11/11/2022POINT11/11/2022POINT11/11/2022POINT11/11/2022POINT11/11/2022POINT11/13/2022POINT11/13/2022POINT11/14/2022POINT11/14/2022POINT11/14/2022POINT11/15/2022POINT11/15/2022POINT11/15/2022POINT11/15/2022POINT11/16/2022POINT11/16/2022POINT11/16/2022POINT11/16/2022	6016113 Pound	11/17/2022	008364 NARRAGANSETT BAY COMMISSION (70-NBC110) : 759097 PROV SOILS-FIELDS POINT
POINT11/9/2022POINT11/9/2022POINT11/9/2022POINT11/10/2022POINT11/10/2022POINT11/10/2022POINT11/10/2022POINT11/10/2022POINT11/10/2022POINT11/11/2022POINT11/11/2022POINT11/11/2022POINT11/11/2022POINT11/11/2022POINT11/11/2022POINT11/11/2022POINT11/11/2022POINT11/11/2022POINT11/13/2022POINT11/14/2022POINT11/14/2022POINT11/14/2022POINT11/15/2022POINT11/15/2022POINT11/15/2022POINT11/16/2022POINT11/16/2022POINT11/16/2022	6016112 Pound	11/16/2022	008364 NARRAGANSETT BAY COMMISSION (70-NBC110) : 759097 PROV SOILS-FIELDS POINT
BAY COMMISSION (70-NBC110): 759097 PROV SOILS-FIELDS POINT         11/9/2022           BAY COMMISSION (70-NBC110): 759097 PROV SOILS-FIELDS POINT         11/10/2022           BAY COMMISSION (70-NBC110): 759097 PROV SOILS-FIELDS POINT         11/11/2022           BAY COMMISSION (70-NBC110): 759097 PROV SOILS-FIELDS POINT         11/11/2022           BAY COMMISSION (70-NBC110): 759097 PROV SOILS-FIELDS POINT         11/11/2022           BAY COMMISSION (70-NBC110): 759097 PROV SOILS-FIELDS POINT         11/12/2022           BAY COMMISSION (70-NBC110): 759097 PROV SOILS-FIELDS POINT         11/12/2022           BAY COMMISSION (70-NBC110): 759097 PROV SOILS-FIELDS POINT         11/14/2022           BAY COMMISSION (70-NBC110): 759097 PROV SOILS-FIELDS POINT         11/14/2022           BAY COMMISSION (70-NBC110): 759097 PROV SOILS-FIELDS POINT         11/14/2022           BAY COMMISSION (70-NBC110): 759097 PROV SOILS-FIELDS POINT<	6016111 Pound	11/16/2022	008364 NARRAGANSETT BAY COMMISSION (70-NBC110) : 759097 PROV SOILS-FIELDS POINT
$\begin{array}{c c c c c c c c c c c c c c c c c c c $	6016110 Pound	11/16/2022	(70-NBC110): 759097 PROV SOILS-FIELDS
$\begin{array}{c c c c c c c c c c c c c c c c c c c $	6016109 Pound	11/16/2022	(70-NBC110): 759097 PROV SOILS-FIELDS
$\begin{array}{c c c c c c c c c c c c c c c c c c c $	6016108 Pound	11/15/2022	008364 NARRAGANSETT BAY COMMISSION (70-NBC110) : 759097 PROV SOILS-FIELDS POINT
POINT11/9/2022POINT11/9/2022POINT11/9/2022POINT11/9/2022POINT11/10/2022POINT11/10/2022POINT11/10/2022POINT11/10/2022POINT11/10/2022POINT11/11/2022POINT11/11/2022POINT11/11/2022POINT11/11/2022POINT11/11/2022POINT11/11/2022POINT11/11/2022POINT11/11/2022POINT11/13/2022POINT11/13/2022POINT11/14/2022POINT11/14/2022POINT11/14/2022POINT11/14/2022POINT11/14/2022POINT11/14/2022POINT11/14/2022POINT11/14/2022POINT11/14/2022POINT11/14/2022POINT11/14/2022POINT11/14/2022POINT11/14/2022POINT11/14/2022POINT11/14/2022POINT11/14/2022POINT11/14/2022POINT11/15/2022	6016107 Pound	11/15/2022	008364 NARRAGANSETT BAY COMMISSION (70-NBC110) : 759097 PROV SOILS-FIELDS POINT
POINT         11/9/2022           POINT         11/9/2022           POINT         11/9/2022           POINT         11/9/2022           POINT         11/9/2022           POINT         11/9/2022           POINT         11/10/2022           POINT         11/10/2022           POINT         11/10/2022           POINT         11/10/2022           POINT         11/11/2022           POINT         11/11/2/2022           POINT         11/11/2/2022           POINT         11/13/2022           POINT         11/11/2/2022	6016106 Pound	11/15/2022	008364 NARRAGANSETT BAY COMMISSION (70-NBC110) : 759097 PROV SOILS-FIELDS POINT
POINT11/9/2022POINT11/9/2022POINT11/9/2022POINT11/9/2022POINT11/10/2022POINT11/10/2022POINT11/10/2022POINT11/10/2022POINT11/10/2022POINT11/11/2022POINT11/11/2022POINT11/11/2022POINT11/11/2022POINT11/11/2022POINT11/11/2022POINT11/11/2022POINT11/11/2022POINT11/11/2022POINT11/13/2022POINT11/14/2022POINT11/14/2022POINT11/14/2022POINT11/14/2022	6016105 Pound	11/15/2022	008364 NARRAGANSETT BAY COMMISSION (70-NBC110) : 759097 PROV SOILS-FIELDS POINT
BAY COMMISSION (70-NBC110): 759097 PROV SOILS-FIELDS POINT         11/9/2022           BAY COMMISSION (70-NBC110): 759097 PROV SOILS-FIELDS POINT         11/10/2022           BAY COMMISSION (70-NBC110): 759097 PROV SOILS-FIELDS POINT         11/11/2022           BAY COMMISSION (70-NBC110): 759097 PROV SOILS-FIELDS POINT         11/11/2/2022           BAY COMMISSION (70-NBC110): 759097 PROV SOILS-FIELDS POINT         11/11/2/2022           BAY COMMISSION (70-NBC110): 759097 PROV SOILS-FIELDS PO	6016104 Pound	11/14/2022	008364 NARRAGANSETT BAY COMMISSION (70-NBC110) : 759097 PROV SOILS-FIELDS POINT
$\begin{array}{c c c c c c c c c c c c c c c c c c c $	6016103 Pound	11/14/2022	008364 NARRAGANSETT BAY COMMISSION (70-NBC110) : 759097 PROV SOILS-FIELDS POINT
$\begin{array}{c c c c c c c c c c c c c c c c c c c $	6016102 Pound	11/14/2022	(70-NBC110): 759097 PROV SOILS-FIELDS
$\begin{array}{c c c c c c c c c c c c c c c c c c c $	6016101 Pound	11/14/2022	008364 NARRAGANSETT BAY COMMISSION (70-NBC110) : 759097 PROV SOILS-FIELDS POINT
$\begin{array}{c c c c c c c c c c c c c c c c c c c $	6016100 Pound	11/13/2022	008364 NARRAGANSETT BAY COMMISSION (70-NBC110) : 759097 PROV SOILS-FIELDS POINT
$\begin{array}{c c c c c c c c c c c c c c c c c c c $	6016099 Pound	11/13/2022	008364 NARRAGANSETT BAY COMMISSION (70-NBC110) : 759097 PROV SOILS-FIELDS POINT
$\begin{array}{c c c c c c c c c c c c c c c c c c c $	6016098 Pound	11/12/2022	008364 NARRAGANSETT BAY COMMISSION (70-NBC110) : 759097 PROV SOILS-FIELDS POINT
COMMISSION (70-NBC110): 759097 PROV SOILS-FIELDS POINT         11/9/2022           COMMISSION (70-NBC110): 759097 PROV SOILS-FIELDS POINT         11/10/2022           COMMISSION (70-NBC110): 759097 PROV SOILS-FIELDS POINT         11/11/2022	6016097 Pound	11/12/2022	008364 NARRAGANSETT BAY COMMISSION (70-NBC110) : 759097 PROV SOILS-FIELDS POINT
$\begin{array}{c ccccccccccccccccccccccccccccccccccc$	6016096 Pound	11/11/2022	NARRAGANSETT BAY COMMISSION (70-NBC110) : 759097 PROV SOILS-FIELDS
11/9/2022 11/9/2022 11/9/2022 11/9/2022 11/9/2022 11/10/2022 11/10/2022 11/10/2022 11/10/2022 11/10/2022 11/10/2022 11/11/2022	6016095 Pound	11/11/2022	(70-NBC110): 759097 PROV SOILS-FIELDS
11/9/2022 11/9/2022 11/9/2022 11/9/2022 11/9/2022 11/10/2022 11/10/2022 11/10/2022 11/10/2022 11/10/2022	6016094 Pound	11/11/2022	008364 NARRAGANSETT BAY COMMISSION (70-NBC110) : 759097 PROV SOILS-FIELDS POINT
11/9/2022 11/9/2022 11/9/2022 11/9/2022 11/1/9/2022 11/10/2022 11/10/2022 11/10/2022 11/10/2022	6016093 Pound	11/10/2022	008364 NARRAGANSETT BAY COMMISSION (70-NBC110) : 759097 PROV SOILS-FIELDS POINT
11/9/2022 11/9/2022 11/9/2022 11/9/2022 11/9/2022 11/10/2022 11/10/2022 11/10/2022	6016092 Pound	11/10/2022	008364 NARRAGANSETT BAY COMMISSION (70-NBC110) : 759097 PROV SOILS-FIELDS POINT
11/9/2022 11/9/2022 11/9/2022 11/9/2022 11/9/2022 11/1/0/2022 11/10/2022	6016091 Pound	11/10/2022	008364 NARRAGANSETT BAY COMMISSION (70-NBC110) : 759097 PROV SOILS-FIELDS POINT
COMMISSION (70-NBC110): 759097 PROV SOILS-FIELDS POINT         11/9/2022	6016090 Pound	11/10/2022	008364 NARRAGANSETT BAY COMMISSION (70-NBC110) : 759097 PROV SOILS-FIELDS POINT
11/9/2022 11/9/2022 11/9/2022 11/9/2022 11/9/2022	6016089 Pound	11/10/2022	NARRAGANSETT BAY COMMISSION (70-NBC110) : 759097 PROV SOILS-FIELDS
11/9/2022 11/9/2022 11/9/2022 11/9/2022	6016088 Pound	11/9/2022	NARRAGANSETT BAY COMMISSION (70-NBC110) : 759097 PROV SOILS-FIELDS
11/9/2022 11/9/2022 11/9/2022	6016087 Pound	11/9/2022	NARRAGANSETT
11/9/2022 11/9/2022	6016086 Pound	11/9/2022	008364 NARRAGANSETT BAY COMMISSION (70-NBC110) : 759097 PROV SOILS-FIELDS POINT
POINT 11/9/2022	6016085 Pound	11/9/2022	008364 NARRAGANSETT BAY COMMISSION (70-NBC110) : 759097 PROV SOILS-FIELDS POINT
	6016084 Pound	11/9/2022	008364 NARRAGANSETT BAY COMMISSION (70-NBC110) : 759097 PROV SOILS-FIELDS POINT

6016150 Pound	11/29/2022	008364 NARRAGANSETT BAY COMMISSION (70-NBC110) : 759097 PROV SOILS-FIELDS POINT
6016149 Pound	11/29/2022	008364 NARRAGANSETT BAY COMMISSION (70-NBC110) : 759097 PROV SOILS-FIELDS POINT
6016148 Pound	11/29/2022	008364 NARRAGANSETT BAY COMMISSION (70-NBC110) : 759097 PROV SOILS-FIELDS POINT
6016147 Pound	11/29/2022	008364 NARRAGANSETT BAY COMMISSION (70-NBC110) : 759097 PROV SOILS-FIELDS POINT
6016146 Pound	11/28/2022	008364 NARRAGANSETT BAY COMMISSION (70-NBC110) : 759097 PROV SOILS-FIELDS POINT
6016145 Pound	11/28/2022	008364 NARRAGANSETT BAY COMMISSION (70-NBC110) : 759097 PROV SOILS-FIELDS POINT
6016144 Pound	11/28/2022	008364 NARRAGANSETT BAY COMMISSION (70-NBC110) : 759097 PROV SOILS-FIELDS POINT
6016143 Pound	11/28/2022	008364 NARRAGANSETT BAY COMMISSION (70-NBC110) : 759097 PROV SOILS-FIELDS POINT
6016142 Pound	11/27/2022	008364 NARRAGANSETT BAY COMMISSION (70-NBC110) : 759097 PROV SOILS-FIELDS POINT
6016141 Pound	11/27/2022	008364 NARRAGANSETT BAY COMMISSION (70-NBC110) : 759097 PROV SOILS-FIELDS POINT
6016140 Pound	11/26/2022	008364 NARRAGANSETT BAY COMMISSION (70-NBC110) : 759097 PROV SOILS-FIELDS POINT
6016139 Pound	11/25/2022	008364 NARRAGANSETT BAY COMMISSION (70-NBC110) : 759097 PROV SOILS-FIELDS POINT
6016138 Pound	11/25/2022	008364 NARRAGANSETT BAY COMMISSION (70-NBC110) : 759097 PROV SOILS-FIELDS POINT
6016137 Pound	11/25/2022	008364 NARRAGANSETT BAY COMMISSION (70-NBC110) : 759097 PROV SOILS-FIELDS POINT
6016136 Pound	11/24/2022	008364 NARRAGANSETT BAY COMMISSION (70-NBC110) : 759097 PROV SOILS-FIELDS POINT
6016135 Pound	11/23/2022	008364 NARRAGANSETT BAY COMMISSION (70-NBC110) : 759097 PROV SOILS-FIELDS POINT
6016134 Pound	11/23/2022	008364 NARRAGANSETT BAY COMMISSION (70-NBC110) : 759097 PROV SOILS-FIELDS POINT
6016133 Pound	11/23/2022	008364 NARRAGANSETT BAY COMMISSION (70-NBC110) : 759097 PROV SOILS-FIELDS POINT
6016132 Pound	11/23/2022	008364 NARRAGANSETT BAY COMMISSION (70-NBC110) : 759097 PROV SOILS-FIELDS POINT
6016131 Pound	11/22/2022	008364 NARRAGANSETT BAY COMMISSION (70-NBC110) : 759097 PROV SOILS-FIELDS POINT
6016130 Pound	11/22/2022	008364 NARRAGANSETT BAY COMMISSION (70-NBC110) : 759097 PROV SOILS-FIELDS POINT
6016129 Pound	11/22/2022	008364 NARRAGANSETT BAY COMMISSION (70-NBC110) : 759097 PROV SOILS-FIELDS POINT
6016128 Pound	11/22/2022	008364 NARRAGANSETT BAY COMMISSION (70-NBC110) : 759097 PROV SOILS-FIELDS POINT
6016127 Pound	11/22/2022	008364 NARRAGANSETT BAY COMMISSION (70-NBC110) : 759097 PROV SOILS-FIELDS POINT
6016126 Pound	11/21/2022	008364 NARRAGANSETT BAY COMMISSION (70-NBC110) : 759097 PROV SOILS-FIELDS POINT
6016125 Pound	11/21/2022	008364 NARRAGANSETT BAY COMMISSION (70-NBC110) : 759097 PROV SOILS-FIELDS POINT
6016124 Pound	11/20/2022	008364 NARRAGANSETT BAY COMMISSION (70-NBC110) : 759097 PROV SOILS-FIELDS POINT
6016123 Pound	11/20/2022	008364 NARRAGANSETT BAY COMMISSION (70-NBC110) : 759097 PROV SOILS-FIELDS POINT
6016122 Pound	11/19/2022	008364 NARRAGANSETT BAY COMMISSION (70-NBC110) : 759097 PROV SOILS-FIELDS POINT
6016121 Pound	11/19/2022	008364 NARRAGANSETT BAY COMMISSION (70-NBC110) : 759097 PROV SOILS-FIELDS POINT
6016120 Pound	11/18/2022	008364 NARRAGANSETT BAY COMMISSION (70-NBC110) : 759097 PROV SOILS-FIELDS POINT
6016119 Pound	11/18/2022	008364 NARRAGANSETT BAY COMMISSION (70-NBC110) : 759097 PROV SOILS-FIELDS POINT
6016118 Pound	11/18/2022	008364 NARRAGANSETT BAY COMMISSION (70-NBC110) : 759097 PROV SOILS-FIELDS POINT
124 Gallon	11/18/2022	008364 NARRAGANSETT BAY COMMISSION (70-NBC110) : 759097 PROV SOILS-FIELDS POINT

6016155 Pound	11/30/2022	008364 NARRAGANSETT BAY COMMISSION (70-NBC110) : 759097 PROV SOILS-FIELDS POINT
6016154 Pound	11/30/2022	008364 NARRAGANSETT BAY COMMISSION (70-NBC110) : 759097 PROV SOILS-FIELDS POINT
6016153 Pound	11/30/2022	008364 NARRAGANSETT BAY COMMISSION (70-NBC110) : 759097 PROV SOILS-FIELDS POINT
6016152 Pound	11/30/2022	008364 NARRAGANSETT BAY COMMISSION (70-NBC110) : 759097 PROV SOILS-FIELDS POINT
6016151 Pound	11/29/2022	008364 NARRAGANSETT BAY COMMISSION (70-NBC110) : 759097 PROV SOILS-FIELDS POINT

84820	94020	90120	93640	84540	88460	86440	85140	81300	91760	92380	85360	08706	83580	91360	08968	83060	91440	86240	92560	95100	84940	77200	84900	94300	91340	87480	89760	88940	97620	93700	0	Gross/End Weight
30340	30240	30460	29020	28860	31820	30040	29000	28780	30340	30600	30040	29960	30360	29140	28460	28720	28720	30460	30240	28640	28520	30620	30500	28860	28680	28560	30480	30120	28620	28700	0	Tare/Start Weight
54480		59660	64620	55680		56400	56140	52520	61420	61780	55320	60820	53220	62220	61220	54340	62720	55780	62320	66460	56420	46580	54400	65440	62660	58920	59280	58820	00069	65000		Ticket Quantity

88720	81460	89500	82500	88500	63520	88220	82960	85940	82600	89380	87680	91000	78940	86120	08608	85500	83240	91240	91060	91740	88440	82980	78820	78200	82260	86380	84820	73160	83140	80820	85300	80640	υπάτο
28760	32460	28960	29000	28500	28560	28540	28660	28920	30460	29980	28480	28700	28500	30240	30000	29000	30800	30660	30800	30420	28920	31040	29440	28740	28680	30220	30360	28480	28900	30340	28700	28780	04.107
59960	49000	60540	53500	60000	34960	59680	54300	57020	52140	59400	59200	62300	50440	55880	50980	56500	52440	60580	60260	61320	59520	51940	49380	49460	53580	56160	54460	44680	54240	50480	56600	51860	DOT C

L2120	25770	22222
55760	29040	84800
43000	28760	71760
54840	28620	83460
62340	28720	91060
57940	32300	90240
54900	32420	87320
57720	28720	86440
53760	28740	82500
50980	30600	81580
60880	30500	91380
58600	30680	89280
49460	29480	78940
59500	29800	89300
56320	29320	85640
60400	29000	89400
48680	29680	78360
52810	29440	82250
50820	29660	80480
55140	28820	83960
54660	29180	83840
58720	28920	87640
59620	28860	88480
51720	30560	82280
60260	28740	00068
47660	33520	81180
51800	28560	80360
48300	29560	77860
54580	32600	87180
60140	32440	92580
39720	32380	72100
49320	28780	78100
36800	28820	65620
		and the second se

2897.465	5794930		
	53160	32800	85960
	57800	31520	89320
	54040	30740	84780
	51460	29160	80620
	60320	28940	89260

50 French St Rehoboth, Ma 02769 508-336-4665 FAX 508-336-4467

# Invoice

INVOICE NO. DATE 7/14/2021 7043

BILL TO	
NARRAGANSETT BAY COMMISSION ATTN: ACCOUNTS PAYABLE ONE SERVICE RD PROVIDENC, RI 02905	

SHIP TO	
102 CAMPBELL AVENUE RUMFORD, RI	

P.O. NO.	TERMS	REP	SHIP DATE	SHIP VIA	FOB	PROJECT
			7/14/2021		SWITCH	
QTY		DESCR	RIPTION		RATE	AMOUNT
	<ol> <li>20 YD ROLL OI RIRRC SLIP #10</li> <li>20 YD ROLL OI RIRRC SLIP #10 Sales Tax</li> </ol>	03877482 FF SLIP #4937			340.00 340.00 7.00%	340.00 340.00 0.00
					Total	\$680.0

50 French St Rehoboth, Ma 02769 508-336-4665 FAX 508-336-4467

# Invoice

 DATE
 INVOICE NO.

 7/20/2021
 7047

BILL TO NARRAGANSETT BAY COMMISSION ATTN: ACCOUNTS PAYABLE ONE SERVICE RD PROVIDENC, RI 02905

SHIP TO	
102 CAMPBELL AVE RUMFORD, RI	

P.O. NO.	TERMS	REP	SHIP DATE	SHIP VIA	FOB	PROJECT
			7/20/2021		SWITCH	
QTY		DESC	RIPTION		RATE	AMOUNT
	1 20 YD ROLL O RIRRC SLIP # Sales Tax				340.00 7.00%	340.00
					Total	\$340.0

50 French St Rehoboth, Ma 02769 508-336-4665 FAX 508-336-4467

# Invoice

 DATE
 INVOICE NO.

 7/2/2021
 7041

BILL TO	
NARRAGANSETT BAY COMMISSION	
ATTN: ACCOUNTS PAYABLE	
ONE SERVICE RD	
PROVIDENC, RI 02905	

SHIP TO	
102 CAMPBELL AVE.	
RUMFORD, RI	

P.O. NO.	TERMS	REP	SHIP DATE	SHIP VIA	FOB	PROJECT
			7/2/2021		SWITCH	
QTY		DESC	RIPTION		RATE	AMOUNT
	1 20 YD ROLL O RIRRC SLIP #1 Sales Tax	DD SLIP # 4886 03871547			340.00 7.00%	340.00
					Total	\$340.0

50 French St Rehoboth, Ma 02769 508-336-4665 FAX 508-336-4467

BILL TO	SHIP TO
NARRAGANSETT BAY COMMISSION	
ATTN: ACCOUNTS PAYABLE	
ONE SERVICE RD	
PROVIDENC, RI 02905	

P.O. NO.	TERMS	REP	SHIP DATE	SHIP VIA	FOB	PROJECT
			7/30/2021			
QTY		DESC	RIPTION		RATE	AMOUNT
	1 20YD ROLL OF RIRRC SLIP # 1 Sales Tax	F SLIP # 5004 03886977			340.00 7.00%	340.0
				   т	otal	\$340.

# Invoice

 DATE
 INVOICE NO.

 7/30/2021
 7051

50 French St Rehoboth, Ma 02769 508-336-4665 FAX 508-336-4467

## Invoice

 DATE
 INVOICE NO.

 8/18/2021
 7057

BILL TO NARRAGANSETT BAY COMMISSION ATTN: ACCOUNTS PAYABLE ONE SERVICE RD PROVIDENC, RI 02905

SHIP TO	
102 CAMPBELL ACE	
RUMFORD, RI	

P.O. NO.	TERMS	REP	SHIP DATE	SHIP VIA	FOB	PROJECT
			8/18/2021		SWITCH	
QTY		DESC	RIPTION		RATE	AMOUNT
	1 20 YD ROLL O RIRRC SLIP # 1 Sales Tax	FF SLIP # 5072 103896903			340.00 7.00%	340.00
	I				Total	\$340.00

50 French St Rehoboth, Ma 02769 508-336-4665 FAX 508-336-4467

**BILL TO** 

4407	
	SHIP TO
ISSION	

NARRAGANSETT BAY COMMISSION ATTN: ACCOUNTS PAYABLE ONE SERVICE RD PROVIDENC, RI 02905

P.O. NO.	TERMS	REP	SHIP DATE	SHIP VIA	FOB	PROJECT
			7/30/2021			
QTY		DESC	RIPTION		RATE	AMOUNT
	1 20YD ROLL OF RIRRC SLIP # 1 Sales Tax	F SLIP # 5004 03886977			340.00 7.00%	340.0
	1				Fotal	\$340.0

## Invoice

1

DATE INVOICE NO. 7/30/2021 7051

50 French St Rehoboth, Ma 02769 508-336-4665 FAX 508-336-4467

2008001X	n	v	0	i ana	С	e

DATE INVOICE NO. 8/9/2021 7054

BILL TO NARRAGANSETT BAY COMMISSION ATTN: ACCOUNTS PAYABLE ONE SERVICE RD PROVIDENC, RI 02905

SHIP TO	
102 CAMPBELL AVE	
RUMFORD, RI	

P.O. NO.	TERMS	REP	SHIP DATE	SHIP VIA	FOB	PROJECT
			8/9/2021			
QTY		DESCR	RIPTION		RATE	AMOUNT
	1 20 YD ROLL OF RIRRC SLIP# 10 Sales Tax	F SLIP # 5040 3892063			340.00 7.00%	340.00
				1	Total	\$340.0

50 French St Rehoboth, Ma 02769 508-336-4665 FAX 508-336-4467

THE OWNER OF	n	v	0	-	С	e
			~		9	~

DATE INVOICE NO. 8/23/2021 7058

BILL TO	
NARRAGANSETT BAY COMMISSION	
ATTN: ACCOUNTS PAYABLE	
ONE SERVICE RD	
PROVIDENC, RI 02905	

SHIP TO	
102 CAMPBELL AVE RUMFORD, RI	

P.O. NO.	TERMS	REP	SHIP DATE	SHIP VIA	FOB	PROJECT
			8/23/2021		SWITCH	
QTY		DESC	RIPTION		RATE	AMOUNT
	1 20 YD ROLL O RIRRC SLIP # Sales Tax	FF SLIP # 5097 103899804			340.00 7.00%	340.00
	I			.	Total	\$340.00

50 French St Rehoboth, Ma 02769 508-336-4665 FAX 508-336-4467

# Invoice

DATE INVOICE NO. 9/1/2021 7066

BILL TO		
NARRAGANSETT BAY COMMIS	SION	
ATTN: ACCOUNTS PAYABLE		
ONE SERVICE RD		
PROVIDENC, RI 02905		
	<i><i>x</i></i>	

102 CAMPBELL AV	Έ	
RUMFORD, RI		

P.O. NO.	TERMS	REP	SHIP DATE	SHIP VIA	FOB	PROJECT
			9/1/2021		SWITCH	
QTY		DESCI	RIPTION		RATE	AMOUNT
	1 20 YD ROLL O RIRRC SLIP # 1 Sales Tax				340.00 7.00%	340.0
					Total	\$340.0

50 French St Rehoboth, Ma 02769 508-336-4665 FAX 508-336-4467

=		-	
In	VIA	10	0
	vo		

 DATE
 INVOICE NO.

 9/10/2021
 7067

BILL TO	
NARRAGANSETT BAY COMMISSION ATTN: ACCOUNTS PAYABLE ONE SERVICE RD PROVIDENC, RI 02905	

SHIP TO	
102 CAMPBELL AVE	
RUMFORD, RI	

P.O. NO.	TERMS	REP	SHIP DATE	SHIP VIA	FOB	PROJECT
			9/10/2021		SWITCH	
QTY		DESC	RIPTION		RATE	AMOUNT
	1 20 YD ROLL O RIRRC SLIP # 1 Sales Tax	FF SLIP # 5137			340.00 7.00%	340.0
					Fotal	\$340.0

50 French St Rehoboth, Ma 02769 508-336-4665 FAX 508-336-4467

n	V	0	D DOMEST	С	e

DATE INVOICE NO. 9/24/2021 7073

1 1

P.O. NO.	TERMS	REP	SHIP DATE	SHIP VIA	FOB	PROJECT
			9/24/2021		SWITCH	
QTY		DESC	RIPTION		RATE	AMOUNT
	1 20 YD ROLL O RIRRC SLIP # Sales Tax	FF SLIP # 5175 103919683			340.00 7.00%	340.00
	I			-	Fotal	\$340.0

50 French St Rehoboth, Ma 02769 508-336-4665 FAX 508-336-4467

n	v	0	Di Insunto	С	e

DATE INVOICE NO.

NARRAGANSETT BAY COMMISSION	
ATTN: ACCOUNTS PAYABLE	
ONE SERVICE RD	
PROVIDENC, RI 02905	

SHIP TO	
102 CAMPBELL AVE RUMFORD, RI	

P.O. NO.	TERMS	REP	SHIP DATE	SHIP VIA	FOB	PROJECT
			10/25/2021		SWITCH	
QTY		DESC	RIPTION		RATE	AMOUNT
	1 20 YD ROLL OI RIRRC SLIP # 1 Sales Tax				340.00 7.00%	340.0
	I				Total	\$340.0

50 French St Rehoboth, Ma 02769 508-336-4665 FAX 508-336-4467

## Invoice

 DATE
 INVOICE NO.

 10/4/2021
 7077

BILL TO	
NARRAGANSETT BAY COMMISSION ATTN: ACCOUNTS PAYABLE ONE SERVICE RD PROVIDENC, RI 02905	

SHIP TO	
102 CAMPBELL AVE RUMFORD, RI	

P.O. NO.	TERMS	REP	SHIP DATE	SHIP VIA	FOB	PROJECT
			10/4/2021		SWITCH	
QTY		DESC	RIPTION		RATE	AMOUNT
	1 20 YD ROLL OF RIRRC SLIP # 1 Sales Tax				340.00 7.00%	340.00
	•				Total	\$340.00

50 French St Rehoboth, Ma 02769 508-336-4665 FAX 508-336-4467

# Invoice

 DATE
 INVOICE NO.

 11/9/2021
 7085

BILL TO	
NARRAGANSETT BAY COMMISSION ATTN: ACCOUNTS PAYABLE ONE SERVICE RD PROVIDENC, RI 02905	

_

P.O. NO.	TERMS	REP	SHIP DATE	SHIP VIA	FOB	PROJECT
			11/9/2021		SWITCH	
QTY		DESC	RIPTION		RATE	AMOUNT
	1 20 YD ROLL O RIRRC SLIP # Sales Tax				340.00 7.00%	340.0
				l	Fotal	\$340.0

50 French St Rehoboth, Ma 02769 508-336-4665 FAX 508-336-4467

10000	n	v	0	D DAMES	С	e
-		_	-	-	-	-

DATE INVOICE NO.

BILL TO NARRAGANSETT BAY COMMISSION ATTN: ACCOUNTS PAYABLE ONE SERVICE RD PROVIDENC, RI 02905

SHIP TO	
102 CAMPBELL AVE RUMFORD, RI	

P.O. NO.	TERMS	REP	SHIP DATE	SHIP VIA	FOB	PROJECT
			11/29/2021		SWITCH	
QTY		DESC	RIPTION		RATE	AMOUNT
	RIRRC SLIP #	OFF SLIP # 5420			340.00 340.00 7.00%	340.0 340.0 0.0
					Total	\$680.

50 French St Rehoboth, Ma 02769 508-336-4665 FAX 508-336-4467

n	V	0	II INNEED	С	e	

DATE INVOICE NO.

BILL TO	
NARRAGANSETT BAY COMMISSION	
ATTN: ACCOUNTS PAYABLE	1
ONE SERVICE RD	1
PROVIDENC, RI 02905	

SHIP TO	
102 CAMPBELL AVE RUMFORD, RI	

P.O. NO.	TERMS	REP	SHIP DATE	SHIP VIA	FOB	PROJECT
			11/17/2021		SWITCH	
QTY		DESC	RIPTION		RATE	AMOUNT
	1 20 YD ROLL O RIRRC SLIP # 1 Sales Tax				340.00 7.00%	340.00
					Total	\$340.0

50 French St Rehoboth, Ma 02769 508-336-4665 FAX 508-336-4467

# Invoice

DATE INVOICE NO. 12/16/2021 7098

BILL TO	SHIP TO	
NARRAGANSETT BAY COMMISSION ATTN: ACCOUNTS PAYABLE ONE SERVICE RD PROVIDENC, RI 02905	102 CAMPBELL AVE RUMFORD, RI	

P.O. NO.	TERMS	REP	SHIP DATE	SHIP VIA	FOB	PROJECT
			12/16/2021		SWITCH	
QTY		DESCI	RIPTION		RATE	AMOUNT
	1 20 YD ROLL O RIRRC SLIP # 3 Sales Tax				340.00 7.00%	340.00
	1				Total	\$340.0

50 French St Rehoboth, Ma 02769 508-336-4665 FAX 508-336-4467

# Invoice

DATE INVOICE NO. 1/12/2022 7152

NARRAGANSETT BAY COMMISSION
ATTN: ACCOUNTS PAYABLE
ONE SERVICE RD
PROVIDENC, RI 02905

RIRRC SLIP # 103983774	P.O. NO.	TERMS	REP	SHIP DATE	SHIP VIA	FOB	PROJECT
1 20 YD ROLL OFF SLIP # 5457 340.00 340. RIRRC SLIP # 103983774				1/12/2022		SWITCH	
RIRRC SLIP # 103983774	QTY	1	DESC	RIPTION		RATE	AMOUNT
		RIRRC SLIP # 1					340.0

SHIP TO

102 CAMPBELL AVE RUMFORD, RI

50 French St Rehoboth, Ma 02769 508-336-4665 FAX 508-336-4467

# Invoice

DATE INVOICE NO. 1/3/2022 7116

BILL TO	
NARRAGANSETT BAY COMMISSION ATTN: ACCOUNTS PAYABLE ONE SERVICE RD PROVIDENC, RI 02905	

P.O. NO.	TERMS	REP	SHIP DATE	SHIP VIA	FOB	PROJECT
			1/3/2022		SWITCH	
QTY		DESC	RIPTION		RATE	AMOUNT
	1 20 YD ROLL OF RIRRC SLIP #10 Sales Tax				340.00 7.00%	340.00
					Total	\$340.00

50 French St Rehoboth, Ma 02769 508-336-4665 FAX 508-336-4467

	n	v	o	i	C	е
•		v	v	•	C	C

DATE INVOICE NO. 1/14/2022 7153

NARRAGANSETT BAY COMMISSION ATTN: ACCOUNTS PAYABLE
ONE SERVICE RD
PROVIDENC, RI 02905

P.O. NO.	TERMS	REP	SHIP DATE	SHIP VIA	FOB	PROJECT
			1/14/2022		SWITCH	
QTY		DESC	RIPTION		RATE	AMOUNT
	1 20 YD ROLL O RIRRC SLIP # Sales Tax	FF SLIP # 5584 103985764			340.00 7.00%	340.0
	1			'·	Total	\$340.0

50 French St Rehoboth, Ma 02769 508-336-4665 FAX 508-336-4467

# Invoice

 DATE
 INVOICE NO.

 2/4/2022
 7213

BILL TO	SHIP TO	
NARRAGANSETT BAY COMMISSION ATTN: ACCOUNTS PAYABLE ONE SERVICE RD PROVIDENC, RI 02905	102 CAMPBELL AVE RUMFORD, RI	

P.O. NO.	TERMS	REP	SHIP DATE	SHIP VIA	FOB	PROJECT
			2/4/2022		SWITCH	
QTY		DESC	RIPTION		RATE	AMOUNT
	1 20 YD ROLL O RIRRC SLIP # Sales Tax	FF SLIP # 5592 103995030			340.00 7.00%	340.00
	1			I .	Total	\$340.00

50 French St Rehoboth, Ma 02769 508-336-4665 FAX 508-336-4467

## Invoice

 DATE
 INVOICE NO.

 2/2/2022
 7207

BILL TO	SHIP TO	
NARRAGANSETT BAY COMMISSION ATTN: ACCOUNTS PAYABLE ONE SERVICE RD PROVIDENC, RI 02905	102 CAMPBELL AVE RUMFORD, RI	

P.O. NO.	TERMS	REP	SHIP DATE	SHIP VIA	FOB	PROJECT
			2/2/2022		SWITCH	
QTY		DESC	RIPTION		RATE	AMOUNT
	1 20 YD ROLL O RIRRC SLIP #1 Sales Tax	FF SLIP # 5587 03994234			340.00 7.00%	340.00
				'.	Total	\$340.0

50 French St Rehoboth, Ma 02769 508-336-4665 FAX 508-336-4467

# Invoice

 DATE
 INVOICE NO.

 2/9/2022
 7230

BILL TO	SHIP TO	
NARRAGANSETT BAY COMMISSION ATTN: ACCOUNTS PAYABLE ONE SERVICE RD PROVIDENC, RI 02905	102 CAMPBELL AVE RUMFORD, RI	

P.O. NO.	TERMS	REP	SHIP DATE	SHIP VIA	FOB	PROJECT
			2/9/2022		SWITCH	
QTY		DESCI	RIPTION		RATE	AMOUNT
	1 20 YD ROLL O RIRRC SLIP # Sales Tax				340.00 7.00%	340.0
	L			I	Total	\$340.0

50 French St Rehoboth, Ma 02769 508-336-4665 FAX 508-336-4467

## Invoice

 DATE
 INVOICE NO.

 2/23/2022
 7252

BILL TO	SHIP TO	
NARRAGANSETT BAY COMMISSION ATTN: ACCOUNTS PAYABLE ONE SERVICE RD PROVIDENC, RI 02905	102 CAMPBELL AVE RUMFORD, RI	

P.O. NO.	TERMS	REP	SHIP DATE	SHIP VIA	FOB	PROJECT
			2/23/2022		SWITCH	
QTY		DESCI	RIPTION		RATE	AMOUNT
	1 20 YD ROLL O RIRRC SLIP # 1 Sales Tax				340.00 7.00%	340.00
	I				Total	\$340.00

50 French St Rehoboth, Ma 02769 508-336-4665 FAX 508-336-4467

# Invoice

 DATE
 INVOICE NO.

 2/24/2022
 7254

BILL TO	SHIP TO	
NARRAGANSETT BAY COMMISSION ATTN: ACCOUNTS PAYABLE ONE SERVICE RD PROVIDENC, RI 02905	102 CAMPBELL AVE RUMFORD, RI	

P.O. NO.	TERMS	REP	SHIP DATE	SHIP VIA	FOB	PROJECT
			2/24/2022		SWITCH	
QTY		DESC	RIPTION		RATE	AMOUNT
	1 20 YD ROLL O RIRRC SLIP #1 Sales Tax	FF SLIP # 5633 04003669			340.00 7.00%	340.00
	l				Total	\$340.00

50 French St Rehoboth, Ma 02769 508-336-4665 FAX 508-336-4467

# Invoice

DATE INVOICE NO. 3/14/2022 7290

BILL TO NARRAGANSETT BAY COMMISSION ATTN: ACCOUNTS PAYABLE ONE SERVICE RD PROVIDENC, RI 02905

SHIP TO	
102 CAMPBELL AVE	
RUMFORD, RI	

P.O. NO.	TERMS	REP	SHIP DATE	SHIP VIA	FOB	PROJECT
			3/14/2022		SWITCH	
QTY		DESC	RIPTION		RATE	AMOUNT
	1 20 YD ROLL O RIRRC SLIP # 1 1 SWITCH LOCA CHARGE Sales Tax	104012929	R SLIP # 5685 PSTER 3/11/2022 1	EXTRA	340.00 150.00 7.00%	340.0 150.0 0.0
				I .	Total	\$490.0

50 French St Rehoboth, Ma 02769 508-336-4665 FAX 508-336-4467

s	n	11	2		0	е
1	11	v	U	Ľ	6	5
						0.0751

DATE INVOICE NO. 2/9/2022 7230

BILL TO	SHIP TO
NARRAGANSETT BAY COMMISSION ATTN: ACCOUNTS PAYABLE ONE SERVICE RD PROVIDENC, RI 02905	102 CAMPBELL AVE RUMFORD, RI

P.O. NO.	TERMS	REP	SHIP DATE	SHIP VIA	FOB	PROJECT
			2/9/2022		SWITCH	
QTY		DESC	RIPTION		RATE	AMOUNT
	1 20 YD ROLL OI RIRRC SLIP # 1 Sales Tax				340.00 7.00%	340.0
					Total	\$340.0

50 French St Rehoboth, Ma 02769 508-336-4665 FAX 508-336-4467

In	vc	in	-
	vu		,C

BILL TO	
NARRAGANSETT BAY COMMISSION ATTN: ACCOUNTS PAYABLE ONE SERVICE RD PROVIDENC, RI 02905	

0. NO.		TERMS	REP	SHIP DATE	SHIP VIA	FOB	PROJECT
				3/24/2022		SWITCH	
QTY	1		DESC	RIPTION		RATE	AMOUNT
		20 YD ROLL OFI RIRRC SLIP # 10 20 YD ROLL OFI RIRRC SLIP # 10 Sales Tax	4019224 F SLIP # 5735			340.00 340.00 7.00%	340.0 340.0 0.0

Total

\$680.00

SHIP TO

RUMFORD, RI

102 CAMPBELL AVE

DATE	INVOICE NO.
3/24/2022	7294

50 French St Rehoboth, Ma 02769 508-336-4665 FAX 508-336-4467

n	11	5		1	0
11	¥	0	Ľ	-	5

DATE INVOICE NO. 3/15/2022 7292

BILL TO	
NARRAGANSETT BAY COMMISSION	
ATTN: ACCOUNTS PAYABLE	
ONE SERVICE RD	
PROVIDENC, RI 02905	

102 CAMPBEL			
PROVIDENCE,	, RI		

SLIP # 104013571	P.O. NO.	TERMS	REP	SHIP DATE	SHIP VIA	FOB	PROJECT
1 20 YD ROLL OFF SLIP # 5693 340.00 340.00				3/15/2022		SWITCH	
SLIP # 104013571	QTY		DESC	RIPTION		RATE	AMOUNT
		SLIP # 1040135	FF SLIP # 5693 71				340.0

50 French St Rehoboth, Ma 02769 508-336-4665 FAX 508-336-4467

# Invoice

 DATE
 INVOICE NO.

 4/5/2022
 7295

BILL TO	
NARRAGANSETT BAY COMMISSION	
ATTN: ACCOUNTS PAYABLE	
ONE SERVICE RD	
PROVIDENC, RI 02905	

SHIP TO	
102 CAMPBELL AVE	
RUMFORD, RI	

P.O. NO.	TERMS	REP	SHIP DATE	SHIP VIA	FOB	PROJECT
			4/5/2022		SWITCH	
QTY		DESC	RIPTION		RATE	AMOUNT
	1 20 YD ROLL O RIRRC SLIP # Sales Tax	PFF SLIP # 5813 104026457			340.00 7.00%	340.00
	1				Fotal	\$340.0

50 French St Rehoboth, Ma 02769 508-336-4665 FAX 508-336-4467

In	IV	Dic	ce

 DATE
 INVOICE NO.

 4/7/2022
 7296

BILL TO	
NARRAGANSETT BAY COMMISSION	
ATTN: ACCOUNTS PAYABLE ONE SERVICE RD	
PROVIDENC, RI 02905	

SHIP TO	
102 CAMPBELL AVE	
RUMFORD, RI	

P.O. NO.	TERMS	REP	SHIP DATE	SHIP VIA	FOB	PROJECT
			4/7/2022		SWITCH	
QTY		DESC	RIPTION		RATE	AMOUNT
	1 20 YD ROLL O RIRRC SLIP 10 Sales Tax	FF SLIP # 5801 4027266			340.00 7.00%	340.0
	I				Total	\$340.0

50 French St Rehoboth, Ma 02769 508-336-4665 FAX 508-336-4467

# Invoice

 DATE
 INVOICE NO.

 4/19/2022
 7298

BILL TO	SHIP TO	
NARRAGANSETT BAY COMMISSION ATTN: ACCOUNTS PAYABLE ONE SERVICE RD PROVIDENC, RI 02905	102 CAMPBELL AVE RUMFORD, RI	

P.O. NO.	TERMS	REP	SHIP DATE	SHIP VIA	FOB	PROJECT
			4/19/2022		SWITCH	
QTY		DESCRIPTION				AMOUNT
	1 20 YD ROLL OF RIRRC SLIP #10 Sales Tax	F SLIP # 5845 4035453			340.00 7.00%	340.00
						\$340.00

50 French St Rehoboth, Ma 02769 508-336-4665 FAX 508-336-4467

'n	v	0	-	С	е

DATE INVOICE NO. 4/20/2022 7299

BILL TO	
NARRAGANSETT BAY COMMISSION	
ATTN: ACCOUNTS PAYABLE	
ONE SERVICE RD	
PROVIDENC, RI 02905	

SHIP TO		
102 CAMPBELL AVE RUMFORD, RI		

P.O. NO.	TERMS	REP	SHIP DATE	SHIP VIA	FOB	PROJECT
			4/20/2022		SWITCH	
QTY		DESCI	RIPTION		RATE	AMOUNT
	1 20 YD ROLL OF RIRRC SLIP # 1 Sales Tax				340.00 7.00%	340.00
					Total	\$340.0

50 French St Rehoboth, Ma 02769 508-336-4665 FAX 508-336-4467

In	V	0	IC	e	
 1					1

DATE INVOICE NO. 5/12/2022 7306

**BILL TO** NARRAGANSETT BAY COMMISSION ATTN: ACCOUNTS PAYABLE ONE SERVICE RD PROVIDENC, RI 02905

P.O. NO.	TERMS	REP	SHIP DATE	SHIP VIA	FOB	PROJECT
			5/12/2022		SWITCH	
QTY		DESC	RIPTION		RATE	AMOUNT
	1 20 YD ROLL OF RIRRC SLIP # 1 Sales Tax	FF SLIP # 5907 04049910			340.00 7.00%	340.00
					Total	\$340.00

SHIP TO

# Involoo

50 French St Rehoboth, Ma 02769 508-336-4665 FAX 508-336-4467

# Invoice

DATE INVOICE NO. 5/25/2022 7311

BILL TO	
NARRAGANSETT BAY COMMISSION ATTN: ACCOUNTS PAYABLE ONE SERVICE RD PROVIDENC, RI 02905	

102 CAMPBELL AVE	
EAST PROVIDENCE, RI	

RIRRC SLIP # 104058946	P.O. NO.	TERMS	REP	SHIP DATE	SHIP VIA	FOB	PROJECT
1 20 YD ROLL OFF SLIP # 5909 340.00 340 RIRRC SLIP # 104058946				5/25/2022		SWITCH	
RIRRC SLIP # 104058946	QTY		DESC	RIPTION		RATE	AMOUNT
		RIRRC SLIP # 1					340.0

50 French St Rehoboth, Ma 02769 508-336-4665 FAX 508-336-4467

# Invoice

DATE INVOICE NO. 6/15/2022 7321

BILL TO	
NARRAGANSETT BAY COMMISSION ATTN: ACCOUNTS PAYABLE	
ONE SERVICE RD	
PROVIDENC, RI 02905	

P.O. NO.	TERMS	REP	SHIP DATE	SHIP VIA	FOB	PROJECT
			6/15/2022		SWITCH	
QTY		DESC	RIPTION		RATE	AMOUNT
	1 20 YD ROLL OI RIRRC SLIP # 1 1 FUEL SURCHA Sales Tax	04071675			340.00 25.00 7.00%	340.00 25.00 0.00
					Total	\$365.00

SHIP TO

102 CAMPBELL AVE RUMFORD, RI

50 French St Rehoboth, Ma 02769 508-336-4665 FAX 508-336-4467

# Invoice

6/29/2022 7332

BILL TO	
NARRAGANSETT BAY COMMISSION	
ATTN: ACCOUNTS PAYABLE ONE SERVICE RD	
PROVIDENC, RI 02905	

P.O. NO.	TERMS	REP	SHIP DATE	SHIP VIA	FOB	PROJECT
			6/29/2022		SWITCH	
QTY		DESC	RIPTION		RATE	AMOUNT
	20 YD ROLL OF RIRRC SLIP # 10 FUEL SURCHAI Sales Tax	F SLIP # 6231 04081870			340.00 25.00 7.00%	340.00 25.00 0.00

Total

\$365.00

SHIP TO

102 CAMPBELL AVE RUMFORD, RI

INVOICE NO. DATE

50 French St Rehoboth, Ma 02769 508-336-4665 FAX 508-336-4467

# Invoice

 DATE
 INVOICE NO.

 7/13/2022
 7338

NARRAGANSETT BAY COMMISSION ATTN: ACCOUNTS PAYABLE	
ONE SERVICE RD	
PROVIDENC, RI 02905	

102 CAMPBELL A	VE	
RUMFORD, RI		

P.O. NO.	TERMS	REP	SHIP DATE	SHIP VIA	FOB	PROJECT
			7/13/2022		SWITCH	
QTY		DESC	RIPTION		RATE	AMOUNT
	1 20 YD ROLL O 1 FUEL SURCHA Sales Tax	FF SLIP # 6314 ARGE			340.00 25.00 7.00%	340.0 25.0 0.0
				   ¬	Fotal	\$365.0

50 French St Rehoboth, Ma 02769 508-336-4665 FAX 508-336-4467

# Invoice

 DATE
 INVOICE NO.

 8/11/2022
 7350

BILL TO	SHIP TO	
NARRAGANSETT BAY COMMISSION ATTN: ACCOUNTS PAYABLE ONE SERVICE RD PROVIDENC, RI 02905	102 CAMPBELL AVE RUMFORD, RI	

P.O. NO.	TERMS	REP	SHIP DATE	SHIP VIA	FOB	PROJECT
			8/11/2022		SWITCH	
QTY		DESC	RIPTION		RATE	AMOUNT
	1 20 YD ROLL O RIRRC SLIP # 1 FUEL SURCH/ Sales Tax	104107831			340.00 25.00 7.00%	340.00 25.00 0.00
					Total	\$365.0

50 French St Rehoboth, Ma 02769 508-336-4665 FAX 508-336-4467

Invoice	
IIIVUIG	i

 DATE
 INVOICE NO.

 8/2/2022
 7346

BILL TO	
NARRAGANSETT BAY COMMISSION	
ATTN: ACCOUNTS PAYABLE	
ONE SERVICE RD	
PROVIDENC, RI 02905	

						,	
P.O. NO.		TERMS	REP	SHIP DATE	SHIP VIA	FOB	PROJECT
				8/2/2022		SWITCH	
QTY	-		DESC	RIPTION		RATE	AMOUNT
		20 YD ROLL O RIRRC SLIP # 1 FUEL SURCHA Sales Tax	04102546			340.00 25.00 7.00%	340.00 25.00 0.00
						Total	\$365.00

SHIP TO

102 CAMPBELL AVE RUMFORD, RI

50 French St Rehoboth, Ma 02769 508-336-4665 FAX 508-336-4467

Invo	ice

DATE INVOICE NO. 8/11/2022 7350

	BILL TO	
	NARRAGANSETT BAY COMMISSION	
ONE SERVICE PD	ATTN: ACCOUNTS PAYABLE	
UNE SERVICE RD	ONE SERVICE RD	
PROVIDENC, RI 02905	PROVIDENC, RI 02905	

QTY         DESCRIPTION         RATE         AMOUNT           1         20 YD ROLL OFF SLIP # 6360 RIRCC SLIP # 104107831         340.00         340.00         340.00           1         FUEL SURCHARGE Sales Tax         52.00         25.00         7.00%         0.00	P.O. NO.	TERMS	REP	SHIP DATE	SHIP VIA	FOB	PROJECT
1         20 YD ROLL OFF SLIP # 6360         340.00         340.00           RIRRC SLIP # 104107831         25.00         25.00				8/11/2022		SWITCH	
RIRRC SLIP # 104107831           1         FUEL SURCHARGE         25.00         25.00	QTY		DESCI	RIPTION		RATE	AMOUNT
		RIRRC SLIP # 1 1 FUEL SURCHA	04107831			25.00	25.0

50 French St Rehoboth, Ma 02769 508-336-4665 FAX 508-336-4467

# Invoice

 DATE
 INVOICE NO.

 9/12/2022
 7360

BILL TO NARRAGANSETT BAY COMMISSION ATTN: ACCOUNTS PAYABLE ONE SERVICE RD PROVIDENC, RI 02905

SHIP TO	
102 CAMPBELL AVE	
RUMFORD, RI	

P.O. NO.	TERMS	REP	SHIP DATE	SHIP VIA	FOB	PROJECT
			9/12/2022		SWITCH	
QTY		DESC	RIPTION		RATE	AMOUNT
	1 20 YD ROLL OI RIRRC SLIP # 1 1 FUEL SURCHA Sales Tax	04125464			340.00 25.00 7.00%	340.00 25.00 0.00
				l ,	Total	\$365.0

50 French St Rehoboth, Ma 02769 508-336-4665 FAX 508-336-4467

Ir	۱V	ni	C	ρ
	1 4 1		0	6

DATE INVOICE NO. 10/5/2022 7366

BILL TO	
NARRAGANSETT BAY COMMISSION	
ATTN: ACCOUNTS PAYABLE	
ONE SERVICE RD	
PROVIDENC, RI 02905	

SHIP TO	
102 CAMPBELL AVE RUMFORD, RI	

RIRRC SLIP # 104140742           1         FUEL SURCHARGE         25.00         25.0	P.O. NO.	TERMS	REP	SHIP DATE	SHIP VIA	FOB	PROJECT
1         20 YD ROLL OFF SLIP # 6536         340.00         340.00           1         RIRRC SLIP # 104140742         25.00         25.00           1         FUEL SURCHARGE         25.00         25.00				10/5/2022		SWITCH	
RIRRC SLIP # 104140742           1         FUEL SURCHARGE         25.00         25.0	QTY		DESC	RIPTION		RATE	AMOUNT
		RIRRC SLIP # 1 1 FUEL SURCHA	04140742			25.00	340.0 25.0 0.0

50 French St Rehoboth, Ma 02769 508-336-4665 FAX 508-336-4467

# Invoice

DATE INVOICE NO.

BILL TO	
NARRAGANSETT BAY COMMISSION ATTN: ACCOUNTS PAYABLE ONE SERVICE RD PROVIDENC, RI 02905	

P.O. NO.	TERMS	REP	SHIP DATE	SHIP VIA	FOB	PROJECT
			11/2/2022		SWITCH	
QTY		DESC	RIPTION		RATE	AMOUNT
	1 20 YD ROLL OI RIRRC SLIP # 1 1 FUEL SURCHA Sales Tax	04158194			340.00 25.00 7.00%	340.00 25.00 0.00
					Total	\$365.0

SHIP TO

RUMFORD, RI

102 CAMPBELL AVE

50 French St Rehoboth, Ma 02769 508-336-4665 FAX 508-336-4467

	n	v	0	i	С	e
•	•••	w	~	•	0	0

DATE INVOICE NO.

BILL TO	
NARRAGANSETT BAY COMMISSION	
ATTN: ACCOUNTS PAYABLE	
ONE SERVICE RD	
PROVIDENC, RI 02905	

SHIP TO	
102 CAMPBELL AVE	
RUMFORD, RI	

P.O. NO.	TERMS	REP	SHIP DATE	SHIP VIA	FOB	PROJECT
			11/28/2022		SWITCH	
QTY		DESC	RIPTION		RATE	AMOUNT
	1 20 YD ROLL O RIRRC SLIP #1 1 FUEL SURCHA Sales Tax	04174240			340.00 25.00 7.00%	340.0 25.0 0.0
					Total	\$365.0

50 French St Rehoboth, Ma 02769 508-336-4665 FAX 508-336-4467

# Invoice

DATE INVOICE NO. 12/6/2022 7397

BILL TO	
NARRAGANSETT BAY COMMISSION	
ATTN: ACCOUNTS PAYABLE	
ONE SERVICE RD	
PROVIDENC, RI 02905	

SHIP TO	
102 CAMPBELL AVE RUMFORD, RI	

P.O. NO.	TERMS	REP	SHIP DATE	SHIP VIA	FOB	PROJECT
			12/6/2022		SWITCH	
QTY		DESC	RIPTION		RATE	AMOUNT
	1 20 YD ROLL O RIRRC SLIP # 1 FUEL SURCHA Sales Tax	104179392			340.00 25.00 7.00%	340.00 25.00 0.00
					Total	\$365.0

50 French St Rehoboth, Ma 02769 401-438-3000 FAX 401-434-0114

n	v	0	i	С	e

DATE INVOICE NO. 11/30/2022 7396

NARRAGANSETT BAY COMMISSION	
ATTN: ACCOUNTS PAYABLE	
ONE SERVICE RD	
PROVIDENC, RI 02905	

P.O. NO.	TERMS	REP	SHIP DATE	SHIP VIA	FOB	PROJECT
			11/30/2022		SWITCH	
QTY		DESCI	RIPTION		RATE	AMOUNT
	1       20 YD ROLL OI         RIRRC SLIP # 1         1       FUEL SURCHA         Sales Tax	04175868			340.00 25.00 7.00%	340.00 25.00 0.00
					Total	\$365.0

50 French St Rehoboth, Ma 02769 401-438-3000 FAX 401-434-0114

# Invoice

DATE INVOICE NO. 12/22/2022 7421

BILL TO
NARRAGANSETT BAY COMMISSION ATTN: ACCOUNTS PAYABLE ONE SERVICE RD PROVIDENC, RI 02905

102 CAMPBELL AVE	
RUMFORD, RI	

P.O. NO.	TERMS	REP	SHIP DATE	SHIP VIA	FOB	PROJECT
			12/22/2022		SWITCH	
QTY		DESC	RIPTION		RATE	AMOUNT
	1 20 YD ROLL O RIRRC SLIP # 1 1 FUEL SURCHA Sales Tax	104189079			340.00 25.00 7.00%	340.0 25.0 0.0
					Total	\$365.0

50 French St Rehoboth, Ma 02769 401-438-3000 FAX 401-434-0114

	nu	101	00
	1 I V	U	ce
-			

DATE INVOICE NO.

BILL TO	
NARRAGANSETT BAY COMMISSION	
ATTN: ACCOUNTS PAYABLE	
ONE SERVICE RD	
PROVIDENC, RI 02905	

PROVIDENC	CE RD C, RI 02905					
P.O. NO.	TERMS	REP	SHIP DATE	SHIP VIA	FOB	PROJECT
			12/27/2022		SWITCH	
QTY		DESCI	RIPTION		RATE	AMOUNT
	RIRRC SLIP # 10	1 20 YD ROLL OFF SLIP # 6991 RIRRC SLIP # 104190474 FUEL SURCHARGE Sales Tax			340.00 25.00 7.00%	340.00 25.00 0.00

SHIP TO

102 CAMPBELL AVE RUMFORD, RI

Total

\$365.00

The Narragansett Bay Commission One Service Road Providence, Rhode Island 02905

401 • 461 • 8848 401 • 461 • 6540 FAX

http://www.narrabay.com



Vincent J. Mesolella Chairman

Pul Pinault, P.E. Executive Director

### Amended and Reinstated Biosolids Processing Services Agreement

### Notice to Proceed from

### Narragansett Bay Commission to

#### **Rhode Island Resource Recovery Corporation**

Rhode Island Resource Recovery Corporation 65 Shun Pike Johnston, Rhode Island 02919 Attention: Executive Director

Providence Soils, LLC. c/o Synagro Northeast, Inc. 199 Municipal Road Waterbury, CT 06708 Attention: Region Vice President

PSLLC/Synagro Technologies, Inc. 1800 Bering Drive Houston, TX 77057 Attention: General Counsel

As of May 1, 2004 and pursuant to Section 3.1 of the Amended and Reinstated Biosolids Processing Services Agreement executed on April 30, 2004 by the Rhode Island Resource Recovery Corporation and the Narragansett Bay Commission, the Narragansett Bay Commission hereby gives Notice to Proceed with the services contemplated therein to Rhode Island Resource Recovery Corporation.

Paul Pinault, P.E. Executive Director

a clean bay today a

AMENDED AND REINSTATED BIOSOLIDS PROCESSING SERVICES AGREEMENT

THIS BIOSOLIDS PROCESSING SERVICES AGREEMENT is made as of this <u>30</u><sup>th</sup> day of <u>April</u>, 2004, by and between RHODE ISLAND RESOURCE RECOVERY CORPORATION, a public corporation of the State of Rhode Island created pursuant to Title 23, Chapter 19 of Rhode Island General Laws ("R.I.G.L."), having its principal offices at 65 Shun Pike, Johnston, Rhode Island 02919 ("RIRRC"), and NARRAGANSETT BAY COMMISSION, a public corporation of the State of Rhode Island created pursuant to Title 46, Chapter 25 of R.I.G.L., having its principal offices at One Service Road, Providence, RI 02905 ("NBC", and, together with RIRRC, the "Parties" or either one or individually, "Party").

#### WITNESSETH:

WHEREAS, RIRRC operates a landfill facility (the "Landfill") in Johnston, Rhode Island, where it currently receives municipal biosolids generated by certain Rhode Island wastewater treatment plants; and

WHEREAS, RIRRC desires to phase out the landfilling of municipal biosolids in order to extend the useful life of the Landfill and to create a more economical and environmentally sound statewide processing and recycling plan for the beneficial reuse of Rhode Island municipal biosolids; and

WHEREAS, RIRRC, in furtherance of its desire to phase out the landfilling of municipal biosolids, desires to engage a subcontractor to design, construct, operate and maintain a regional biosolids processing facility that could process all Rhode Island municipal biosolids currently disposed of at the Landfill, and certain biosolids generated by other Rhode Island generators, in a manner that would permit their beneficial reuse; and

WHEREAS, to effectuate its desire to phase out the landfilling of municipal biosolids at the Landfill and utilize a regional biosolids processing facility to process municipal

biosolids, RIRRC issued a Request for Qualifications/Request for Proposals (the "RFP"), dated September 23, 1998 for the design, construction, operation and maintenance of a regional biosolids processing facility that could process all Rhode Island municipal biosolids currently disposed of at the Landfill, and certain biosolids generated by other Rhode Island generators, in a manner that would permit their beneficial reuse; and

WHEREAS, upon completion of the RFP process, RIRRC selected a proposal submitted by Residual Technologies, Limited Partnership, a Delaware limited partnership ("RESTEC"), to execute the requirements and specifications contained in the RFP; and

WHEREAS, NBC owns and operates two wastewater treatment plants in the State of Rhode Island that generate biosolids, including the Field's Point Wastewater Treatment Plant located at 2 Ernest Street, Providence, Rhode Island 02905 ("Field's Point") and the Bucklin Point Wastewater Treatment Plant located at 102 Campbell Avenue, East Providence, Rhode Island 02916 ("Bucklin Point"); and

WHEREAS, NBC desires to have all of its municipal biosolids generated at Field's Point and Bucklin Point managed by RIRRC and/or its subcontractor and RIRRC desires to do such management; and

WHEREAS, NBC desires that RIRRC, as part of the management services, design, permit, construct and operate a regional biosolids processing facility as well as improved dewatering facilities at the Bucklin Point and Field's Point Wastewater Treatment Plants; and

WHEREAS, RESTEC formed Providence Soils, LLC, ("PSLLC") a Rhode Island limited liability corporation and wholly owned subsidiary of Synagro Technologies Inc. ("Synagro"), for the specific purpose of managing the NBC biosolids for RIRRC and performing the obligations, in accordance with Applicable Laws, to permit, design, construct, operate, and maintain a regional biosolids processing facility to process the municipal biosolids currently

disposed of at the Landfill, and certain biosolids generated by other Rhode Island generators, in a manner that would permit their beneficial reuse.

NOW, THEREFORE, in consideration of the mutual covenants and conditions herein contained, the Parties hereto mutually agree as follows:

#### **ARTICLE I**

### **DEFINITIONS AND CONSTRUCTION**

Section 1.1 <u>Definitions</u>. When capitalized and used in this Agreement the following terms have the meanings set forth below:

"Acceptable Biosolids" means all Biosolids which at the time they are received by RIRRC in accordance with this Agreement: (a) comply with all applicable federal, state and local laws and regulations, including but not limited to 40 C.F.R. §§ 503 et seq., (b) comply with DEM quality standards with respect to heavy metals, (c) are not Hazardous Waste, and (d) do not otherwise deviate in any material respect from general industry standards for Biosolids.

"Affiliate" means, with respect to any Person, any other Person that directly or indirectly controls or is controlled by or is under common control with such Person.

"Agreement" means this Amended and Reinstated Biosolids Processing Services Agreement between RIRRC and NBC, together with all the Schedules hereto, as the same may from time to time be amended, modified or supplemented in accordance with the terms hereof.

"Annual Cycle" means a period consisting of 12 consecutive Billing Periods, commencing with the Billing Period beginning on the Commencement Date or the next Billing Period thereafter if the first Billing Period is not a complete calendar month, and each succeeding period of twelve (12) consecutive Billing Periods, except that the last Annual Cycle shall end on the date of termination of this Agreement, and in the case of said last Annual Cycle, the

obligations of the Parties hereto shall be adjusted to reflect the actual length of such Annual Cycle.

"Applicable Laws" means all laws, rules, ordinances, rulings and regulations, in effect as of the Contract Date, of any federal, state or local Governmental Authority having jurisdiction over the Facility, the WWTFs, the Processing Services, the Dewatering Services or the Transportation Services, including, without limitation, any such Environmental Laws.

"Applicable Permits" means any permit, authorization, license or similar Governmental Approval required by Applicable Laws to be obtained or maintained in connection with the Facility, the WWTFs Improvements Services, the Dewatering Services, the Processing Services or the Transportation Services.

"Backup Services" has the meaning set forth in Section 4.6 hereof.

"Billing Period" means each calendar month, except that (a) the first Billing Period shall begin on the earlier of the Commencement Date or the date on which RIRRC begins rendering any services pursuant to Section 4.13 hereof, and shall continue to the last day of the calendar month in which such date occurs, and (b) the last Billing Period shall end on the last day of the final Contract Year.

"Biosolids" means the liquid, semisolid or solid substances, including primary and secondary sludge, thickened and digested sludge, sludge cake and scum, produced by a wastewater treatment plant as a result of the treatment process, but not including grit and screenings.

"Bucklin Point" has the meaning set forth in the recitals to this Agreement.

"Business Day" means any of the five working days, Monday through Friday.

"CERCLA" means the Comprehensive Environmental Response, Compensation and Liability Act of 1980, as amended 42 U.S.C. §§ 960, et seq.

"C.F.R." means the Code of Federal Regulations.

"Change in Law" means (a) the enactment, adoption, amendment, promulgation, modification, change of interpretation or repeal after the Contract Date by any Governmental Authority (including, without limitation, NBC, RIRRC, DEM or EPA) of any federal, state or local statute, ordinance, code, rule, regulation or executive order that was not so enacted, adopted, promulgated, modified, interpreted or repealed on or before the Contract Date, or (b) the imposition by, or a change of interpretation by, a Governmental Authority (including, without limitation, NBC, RIRRC, DEM or EPA) after the Contract Date of any material conditions in connection with the issuance, renewal or modification of any official permit, license or approval, which in the case of either (a) or (b) establishes requirements more burdensome than the most stringent requirements applicable to the WWTFs Improvements Services, Processing Services, Dewatering Services and Transportation Services provided for herein as of the Contract Date.

"Commencement Date" means the date upon which all final Governmental Approvals for the WWTFs Improvements have been issued by the DEM, the WWTFs Improvements have been accepted by NBC and the WWTFs Improvements are placed into commercial operation.

"Construction Period" means, for each of the WWTF Improvements and the Facility individually, the period beginning on the date upon which the last of the conditions specified in Section 11.1 hereof is satisfied for such facility and ending on the date of issuance of all final Governmental Approvals for operation of the facility in question.

"Contract Date" means the date of this Agreement and specifically does not refer to the July 31, 2000 date of the original Biosolids Processing Services Agreement between RIRRC and NBC.

"Contract Year" means the consecutive twelve (12) month period beginning same and ending December 51st, except that the first Contract Year shall commence on the Commencement Date and shall end on the following December 31st, and the last Contract Year shall end on the date of the termination of this Agreement, and in the case of said first and last Contract Years, the obligations of the Parties hereto shall be adjusted to reflect the actual length of such Contract Years.

"Cost Substantiation" means, with respect to any cost, a certificate executed and delivered to NBC by an authorized representative of RIRRC setting forth, in reasonable detail, the amount of and basis for such cost and stating that such cost was or will be actually incurred as a direct result of an event giving RIRRC the right to reimbursement under this Agreement and further stating that such cost is a competitive and reasonable price for the service or materials supplied.

"CPIU" shall mean the Consumer Price Index, All Items, for Urban Wage Earners and Clerical Workers for the Boston, Massachusetts Statistical Area, as published by the U.S. Department of Labor in the Bureau of Labor Statistics Series #CWURA103SA0 CPI Detailed Report for Selected Areas in Table 11 for the month of November in the year immediately prior to the year in which the calculation to which CPIU applies is made. If, at any time that escalation is to be calculated in accordance with this Agreement, CPIU is not available or is substantially altered with respect to base, component elements, timing or publication, a comparable index reasonably satisfactory to RIRRC and NBC shall be used or, failing agreement, a comparable index shall be selected pursuant to the Dispute resolution provisions of Section 12.12 hereof.

"CPIU Base" shall mean the Consumer Price Index, All Items, for Urban Wage Earners and Clerical Workers for the Boston, Massachusetts Statistical Area, as published by the U.S. Department of Labor in the Bureau of Labor Statistics Series #CWURA103SA0 CPI Detailed Report for Selected Areas in Table 11 for the month of August, 2001. The Index for August 2001 shall be calculated by taking the average of the Indices for July and September 2001.

"DEM" means the Rhode Island Department of Environmental Management.

"Dewatering Facilities" has the meaning set forth in Section 3.3(b) hereof.

"Dewatering Services" means those services to be rendered by RIRRC to NBC pursuant to this Agreement with respect to dewatering NBC Biosolids, including, without limitation, operating and maintaining thickening and/or dewatering equipment and providing polymer, or other thickening/coagulating chemicals.

"Dispose" or "Disposal" means the act of, or the making of arrangements for, the discharging, depositing, injecting, recycling, reusing or placing of NBC Biosolids or any other material into or on any land for final disposal.

"Dispute" has the meaning set forth in Section 12.12 hereof.

**"DPUC"** means the Division of Public Utilities & Carriers, created pursuant to Title 39, Chapter 1 of R.I.G.L. as amended form time to time, and its successors and assigns.

"Dry Ton" means the unit of weight (in Tons) of dewatered Biosolids representing the weight of Biosolids free from moisture, calculated by multiplying the number of wet Tons of Biosolids (i.e., Biosolids as received by RIRRC including the moisture contained therein) by the percentage solids content of the Biosolids expressed as a decimal.

"Environmental Laws" means all federal, state and local laws, rules, ordinances, rulings and regulations in effect as of the Contract Date relating to pollution or protection of human health or the environment (including, without limitation, ambient air, surface water, ground water, wastewater, land surface or subsurface strata), including, without limitation, laws, rules, ordinances, rulings and regulations relating to emissions, discharges, releases or threatened releases of Hazardous Waste, or otherwise relating to the manufacture, processing, refining, distribution, use, treatment, storage, disposal, transport, recycling, reporting or handling of Hazardous Waste, and including, without limitation, such laws, rules, ordinances, rulings and regulations as applied to or because of the generation, transportation, treatment or disposal of Biosolids.

"EPA" means the United States Environmental Protection Agency.

"Escalation Factor" has the meaning set forth in Section 5.2 hereof.

"Event of Default" means those events of default as described in Sections 8.1 and 8.2 of this Agreement.

"Exhibit" means each exhibit, schedule or annex to this Agreement, as such exhibit, schedule or annex may be modified or supplemented from time to time in accordance with the Agreement.

"Facility" means the regional biosolids processing facility to be permitted, designed, constructed, operated and maintained in accordance with Section 3.2(a) by RIRRC at the Facility Site, including the land, all real estate improvements and any Biosolids Processing equipment, fixtures, buildings and related facilities and specifically does not mean the WWTFs Improvements.

"Facility Plan(s)" means the NBC's Field's Point Wastewater Treatment Facility Dewatering and Incinerator Improvements Final Report Facility Plan Amendment, dated July

1997 and the NBC's Final Wastewater Treatment and Solids Management Facilities Plan Amendment for the Bucklin Point Wastewater Treatment Facility, dated August 1997.

"Facility Site" has the meaning set forth in Section 3.2(a) hereof.

"Field's Point" has the meaning set forth in the recitals to this Agreement.

"Field's Point Emergency" means the occurrence of an event that hinders the NBC's ability to dewater and/or incinerate its Biosolids at Field's Point, including but not limited to a denial and/or prohibition by RIDEM, contained in the applicable NBC permits or otherwise, for operation of its incinerator in the same manner as is currently operated.

"Force Majeure Event" as used in Sections 5.5 and 8.4 hereof means any act, event or condition if the same has had, or may reasonably be expected to have, a material adverse effect on the rights or the obligations of the Parties to this Agreement and if such act, event or condition is beyond the reasonable control of the Party relying thereon as justification for not performing an obligation or complying with any condition required of such Party under this Agreement and is the direct and proximate cause of such failure to perform or comply. Force Majeure Event shall include, but not be limited to, any of the following:

(a) an act of God, landslide, lightning, earthquake, fire, flood, explosion, acts of a public enemy, war, blockade, insurrection, riot or civil disturbance, labor disturbance, strike, hurricane, tornado, blizzard or ice storm (but not including reasonably anticipated weather conditions normal for the geographic area of the place of performance of the Party's obligations), and perils of the sea and air; and

(b) a delay or denial in receiving any permit, authorization or consent from any Governmental Authority required in order for RIRRC or NBC to perform its obligations under this Agreement, so long as RIRRC or NBC demonstrates that it has diligently pursued such permit, authorization or consent.

It is expressly understood and agreed that, notwithstanding any other provision of this definition, the following shall not constitute Force Majeure Events:

(i) adverse changes in the financial ability of any Party to perform its obligations hereunder; and

(ii) the consequences of errors of design, construction, startup and shutdown, compliance testing, operation or maintenance of the Facility or the WWTFs
 Improvements on the part of RIRRC or any of its employees, agents, contractors, subcontractors, suppliers or Affiliates; and

- (iii) an act of gross negligence or intentional wrongdoing on the part of the party seeking force majeure protection; and
- (iv) a Change in Law.

"Governmental Approval" means (a) any authorization, consent, approval, license, lease, ruling, permit, tariff, rate, certification, exemption, filing, variance, claim, order, judgment, decree or publication of, by or with, (b) any notice to, (c) any declaration of, or (d) any registration with, any Governmental Authority.

"Governmental Authority" means any federal, state, municipal, local, territorial or other governmental department, commission, board, bureau, agency, regulatory authority, instrumentality, or judicial or administrative body.

"Hazardous Waste" means materials the handling, transportation, Processing or Disposal of which would subject RIRRC or NBC to liability under, or would otherwise contravene, Subtitle C of the Resource Conservation and Recovery Act of 1976, 42 U.S.C. §§ 6901 et seq., CERCLA or any analogous state law.

"Indemnified Party" has the meaning set forth in Section 9.5(a) hereof.

"Indemnifying Party" has the meaning set forth in Section 9.5(a) hereof.

"Landfill" has the meaning set forth in the recitals to this Agreement.

"NBC" means the Narragansett Bay Commission, a public corporation of the State of Rhode Island created pursuant to R.I.G.L. Title 46, Chapter 25, as amended from time to time, and its successors and assigns.

"NBC Biosolids" means Acceptable Biosolids that are made available to RIRRC by NBC pursuant to this Agreement (that is, all municipal biosolids which are Acceptable Biosolids and which are generated at Field's Point and Bucklin Point); provided however, that Biosolids from both Field's Point and Bucklin Point shall be deemed to be Acceptable Biosolids only if they have a minimum monthly average solids content of 1% at each WWTF.

"NBC Fees" has the meaning set forth in Section 4.7(b) hereof.

"Notice to Proceed" has the meaning set forth in Section 3.1.

"Other Biosolids" means Acceptable Biosolids originating from generators, other than NBC, who are parties to agreements for the Processing of such Acceptable Biosolids at the Facility.

"Party(ies)" has the meaning set forth in the preamble to this Agreement.

"Pass-through Costs" means those costs for which RIRRC is entitled to reimbursement (subject to the requirement for Cost Substantiation) through the Service Fee pursuant to Section 5.3 hereof.

"Person" means any individual or business or governmental entity, including, without limitation, any corporation, partnership, limited liability company, Governmental Authority or business trust.

"Pre-Construction Permits" means those required Applicable Permits that must be obtained before construction of the Facility or the WWTFs Improvements may begin.

"Prior Processing Services" has the meaning set forth in Section 4.13 hereof.

"Prior Processing Services Fee" has the meaning set forth in Section 5.1(c) hereof.

"Process" or "Processing" means to treat Biosolids by means of dewatering, thickening, drying, stabilizing, gasification, incineration, chemical treatment and composting, and generally in a manner intended to achieve, at a minimum, compliance with 40 C.F.R. Part 503.

"Processed Biosolids" means the material produced as a result of RIRRC's Processing of Biosolids in accordance with the terms of this Agreement.

"Processing Services" means those services to be rendered by RIRRC to NBC with respect to NBC Biosolids pursuant to this Agreement, including, without limitation, all services, including but not limited to Backup Services, necessary for the acceptance and Processing of NBC Biosolids.

"Processing Services Date" means the date upon which all final Governmental Approvals necessary for operation of the WWTFs Improvements and the Facility have been issued by the DEM, and the WWTFs Improvements and the Facility are placed into commercial operation or as set forth in Section 8.6.

"Project" means the design, construction, maintenance and operation of the Facility, the WWTF Improvements and all other associated improvements.

"Project Schedule" has the meaning set forth in Section 3.1(d) hereof.

"PUC" means the Public Utilities Commission, created pursuant to Title 39, Chapter 1 of R.I.G.L. as amended form time to time, and its successors and assigns.

"Representatives" of a Party means such Party's directors, officers, partners, members, employees, agents, consultants, advisors and other representatives, including, without limitation, such Party's legal counsel, accountants, engineers and technicians.

"Return Water" means all wastewater generated in the operation of the Facility and the WWTF Improvements, including, without limitation, centrate or filtrate water from the dewatering of Biosolids.

"RIRRC" means the Rhode Island Resource Recovery Corporation, a public Corporation of the State of Rhode Island created pursuant to Title 23, Chapter 19 of R.I.G.L., as amended from time to time, and its successors and assigns.

"Service Fee" means the fee payable to RIRRC or RIRRC's designee by NBC for RIRRC's performance of the Processing Services, Dewatering Services and Transportation Services, as calculated pursuant to Section 5.1(a) hereof.

"Shall" or "shall" means shall or shall cause its Representatives and Subcontractors.

"Subcontractor" has the meaning set forth in Section 6.1 hereof.

"Term" has the meaning set forth in Section 2.1 hereof.

"Testing Services Fee" has the meaning set forth in Section 5.1(b) hereof.

"Third Party Claim" has the meaning set forth in Section 9.5(a) hereof.

"Ton" means a short ton of two thousand (2,000) pounds.

"Transportation Services" means those transportation services provided to NBC pursuant to Section 4.3 hereof.

"Unacceptable Biosolids" means all NBC Biosolids that are made available to RIRRC by NBC other than Acceptable Biosolids.

"Variable Service Fee" has the meaning set forth in Section 5.1 hereof.

"WWTFs" means, collectively, Bucklin Point and Field's Point.

"WWTFs Improvements" means those improvements to the WWTFs to be designed, constructed, permitted and compliance tested by RIRRC pursuant to Section 3.3 hereof.

"WWTFs Improvements Services" shall mean (i) all aspects of the design, financing, construction, permitting, startup and shakedown, and compliance testing of the WWTFs Improvements to be completed by RIRRC pursuant to Section 3.3 hereof and (ii) the furnishing of all materials, labor, equipment, tools, supplies, transportation, administration, insurance and incidentals, and other services and items required for the full performance and completion by RIRRC of the requirements of Section 3.3 hereof.

"WWTFs Improvements Design Documents" has the meaning set forth in Section 3.3(b) hereof.

"WWTFs Improvements Preliminary Plans" means the technical specifications for the design of the WWTFs Improvements set forth on Exhibit 2 hereto.

Section 1.2 Construction. In this Agreement:

(a) the terms "hereby", "hereof", "hereto", "herein", "hereunder" and any similar terms refer to this Agreement;

(b) words of the masculine gender shall mean and include correlative words of the feminine and neuter genders and words importing the singular number shall mean and include the plural number and vice versa;

(c) any headings preceding the text of the several Articles and Sections of this is a several any table of contents hereto, shall be solely for convenience of reference, shall not constitute a part of this Agreement, and shall not affect its meaning, construction or effect;

(d) all Exhibits attached to this Agreement shall be considered to be incorporated within any Section or Article hereof solely by reference thereto;

(e) all references to the term of this Agreement, without further specification, shall include all extensions and renewals hereof (if any);

(f) all references to Exhibits, Schedules, Articles or Sections, without further identification of the document in which they are located, are references to Exhibits to, Schedules to, Articles of or Sections of this Agreement, as the case may be;

(g) the term "hereafter" means after the Contract Date of this Agreement; and

(h) the terms "day" or "days" refer to calendar day(s).

#### **ARTICLE II**

#### **TERM OF AGREEMENT**

Section 2.1 Term. The term of this Agreement (the "Term") shall be for a period commencing on the Commencement Date and ending on the earlier of (i) the date which is twenty (20) years after the Commencement Date; or (ii) the date of termination of this Agreement as provided in Section 8.4 hereof.

### **ARTICLE III**

#### THE FACILITY AND THE WWTFs IMPROVEMENTS SERVICES

Section 3.1 Notice to Proceed. NBC shall issue to RIRRC a written Notice to Proceed with the Services contemplated herein within ten days of receipt of approval from the DPUC and/or PUC, if applicable, as contemplated by Section 10.2(b).

Section 3.2 Facility. (a) RIRRC shall cause PSLLC to design, permit, construct, start-up and shakedown a Facility to be located on a specific site owned or controlled and operated by PSLLC. The Facility Site shall not be located in Johnston, RI at the Central Landfill or in the field's point area of Providence, RI, however nothing in this paragraph shall, in any way, limit or restrict the NBC's ability to process biosolids or any other activity within the site boundary of the Fields Point WWTF. With respect to permitting of the Facility, RIRRC's obligation under this Section 3.2 is to cause PSLLC to make all commercially reasonable efforts to obtain the necessary Governmental Approvals for the Facility. PSLLC shall make a good faith effort to provide an acceptable Facility Site in the State of Rhode for location of the Facility and PSLLC shall be the applicant for the permitting and construction of the Facility. If through no fault of RIRRC, RIRRC is unable to obtain the necessary Governmental Approvals for the Facility, RIRRC may terminate this Agreement pursuant to Section 8.4 herein.

(b) Subject to Section 3.2(a), RIRRC's design, permitting, construction, startup and shakedown, compliance testing, operation and maintenance of the Facility shall be done in compliance with Applicable Laws.

(c) Eacility Performance Testing. Upon completion of the construction of the Facility, RIRRC shall demonstrate that the Facility meets all capacity requirements and operates as designed and can process NBC Biosolids such that (i) the Processed Biosolids produced at the Facility meet the regulatory standards for Class A Biosolids set forth in 40 C.F.R. Part 503; and

(ii) the Processed Biosolids meet requirements set forth by the regulatory agencies with jurisdiction for beneficial use.

(d) After receipt of all necessary permits and approvals in accordance with Section 11.1, the Facility shall be ready to accept and Process Biosolids in accordance with the color is the fact on Fakibit 1 (the "Project Schedule"), and subject to any amendment or waivers agreed to pursuant to Section 12.10 hereof.

(e) RIRRC shall accept Biosolids from NBC at the Facility at least 8 hours per day, Monday through Friday and a ½ day on Saturday, 52 weeks per year.

(f) By this Agreement, other than as specifically set forth herein, the NBC shall have no responsibility, obligation or liability relative to the design, permitting, construction, startup and shakedown, compliance testing, operation and/or maintenance of the Facility.

(g) NBC shall grant to RIRRC any easements on its property determined by the Parties to be reasonably necessary for completion and operation of the Project.

Section 3.3 <u>WWTFs Improvements Services</u>.

Except as otherwise expressly set forth herein, and subject to the specific requirements of the WWTFs Improvements Preliminary Plans as set forth on Exhibit 2, RIRRC shall perform the WWTFs Improvements Services, including, without limitation, any and all work and services required or appropriate in connection with the design, construction, permitting, startup and shakedown, and compliance testing of the WWTFs Improvements, and shall provide all materials, labor, equipment, tools, supplies, transportation, administration, insurance, incidentals and other services and items required for the full performance and completion of the requirements of this Section 3.3. Without limiting the foregoing, RIRRC shall perform the following as part of the WWTFs Improvements Services:

(a) Scheduling. The initial project schedule for the WWTFs Improvements Services is included as part of the Project Schedule as set forth on Exhibit 1. RIRRC shall be responsible for using all reasonable efforts to cause the performance of the WWTFs Improvements Services to proceed in accordance with the Project Schedule, and for coordinating and incorporating the schedules of all Subcontractors into the Project Schedule.

(b) Design. RIRRC shall prepare plans and specifications for the construction of the WWTFs Improvements (the "WWTFs Improvements Design Documents"). Said WWTFs Improvements Design Documents shall be consistent with the requirements of the WWTFs Improvements Preliminary Plans. NBC shall provide RIRRC direction and guidelines for the spacing and location of the WWTFs Improvements at the WWTFs. RIRRC shall submit the WWTFs Improvements Design Documents to the NBC for review and comment. Without limiting the foregoing, the WWTFs Improvements Preliminary Plans and the WWTFs Improvements Design Documents shall provide in detail for the installation and operation of dewatering and cake load-out facilities (the "Dewatering Facilities") which shall be located as more particularly described on Exhibit 3 and Exhibit 4 attached hereto. The WWTFs Improvements Design Documents shall be suitable for submission to RIDEM for approval

(c) Procurement. RIRRC shall procure and pay for, as an independent contractor and not as agent for NBC, all materials, labor, equipment, tools, supplies, transportation, administration, insurance, incidentals and other services and items (whether on or off the Facility Site or the WWTFs) required for the full performance and completion by RIRRC of the WWTFs Improvements Services.

(d) Construction. RIRRC shall construct the WWTFs Improvements, or cause the WWTFs Improvements to be constructed, and complete the WWTFs Improvements Services, or cause the WWTFs Improvements Services to be completed, in accordance with the terms and conditions of this Agreement. RIRRC shall complete construction of each of the WWTFs Improvements as set forth in the Project Schedule. RIRRC's construction plans shall include

procedures for environmental protection, security at the WWTFs, and physical protection of property adjacent to the areas of the WWTFs where the WWTFs Improvements Services are performed during the Construction Period. RIRRC shall inspect or cause to be inspected all materials and equipment to be incorporated in the WWTFs Improvements, and shall reject or revise those items or procedures determined not to be in compliance with the WWTFs Improvements Preliminary Plans, the WWTFs Improvements Design Documents or this Agreement. RIRRC shall (i) require all Subcontractors to perform their portions of the WWTFs Improvements Services in accordance with the WWTFs Improvements Preliminary Plans, the WWTFs Improvements Design Documents and this Agreement, (ii) in performing the duties incident to such responsibility, RIRRC shall issue to the Subcontractors such directives and impose such restrictions as may be required to obtain compliance by the Subcontractors with the relevant terms thereof, and (iii) shall indemnify NBC with respect to the acts and omissions of the Subcontractors in accordance with Section 9.2 hereof.

(e) Operation and Maintenance. RIRRC shall not interfere with the NBC's operation and maintenance of the WWTFs Improvements, including but not limited to equipment and pumps, located at the WWTFs, relative to the NBC's compliance with existing NBC commitments, obligations, restrictions and union and labor contracts.

(f) <u>Plant Water</u>. NBC shall provide plant effluent water to RIRRC needed for the proper operation of the WWTFs Improvements at no cost to RIRRC.

(g) Labor and Personnel. RIRRC shall provide, or cause to be provided all labor and personnel required in connection with the WWTFs Improvements Services, including, without limitation: (i) professional engineers licensed to perform engineering services in the State of Rhode Island; (ii) a WWTFs Improvements Services engineer and lead structural, mechanical, electrical, instrumentation and control, civil, cost and schedule engineers, and procurement, construction, startup and shakedown, and compliance testing supervisors; (iii) a project manager or other representative who shall be fully acquainted with the WWTFs

19

Improvements Services and shall have the authority to administer this Agreement on behalf of RIRRC; and (iv) quality assurance personnel.

(h) Permitting. RIRRC shall prepare applications, apply in a timely manner, and use all commercially reasonable efforts to obtain and maintain in effect those Applicable Termine which RITURC may hereafter determine are required for the undertaking and completion of the WWTFs Improvements Services and the rendering of the Processing Services, Dewatering Services and Transportation Services.

(i) Eacility Plans. NBC shall be responsible for updating its Facility Plan(s) on file with DEM for both Field's Point and Bucklin Point, as deemed necessary by DEM.
 RIRRC shall cooperate, as needed, with the NBC in this regard.

(j) Royalties and License Fees. RIRRC shall pay all required royalties and license fees and shall procure, as required, the appropriate proprietary rights, licenses, agreements and permissions for materials, methods, processes and systems incorporated into the WWTFs Improvements. In performing the WWTFs Improvements Services hereunder, RIRRC shall not incorporate into the WWTFs Improvements any materials, methods, processes or systems that involve the use of any confidential information, intellectual property or proprietary rights that, to RIRRC's knowledge, RIRRC does not have the right to use.

(k) Labor Relations. RIRRC shall be responsible for all labor relations matters relating to the WWTFs Improvements Services (other than with respect to Representatives of NBC) and shall at all times use all reasonable commercial efforts to maintain harmony among personnel employed in connection with the WWTFs Improvements Services. RIRRC shall at all times use all reasonable commercial efforts and its judgment as an experienced contractor to adopt and implement policies and practices designed to avoid work stoppages, slowdowns, disputes and strikes.

(1) Inspection and Expediting. RIRRC shall perform all inspection, expediting, quality control and traffic services as are reasonably required for performance of the WWTFs Improvements on a timely basis. RIRRC's responsibilities under this Section 3.2(1) shall include, without limitation, inspecting all materials and equipment both on and off the WWTFs that comprise or will comprise part of the WWTFs Improvements, or that are to be used in performance of the WWTFs Improvements Services hereunder.

(m) Access to WWTEs. During the Construction Period and at all times during the Term of this Agreement, NBC shall control the WWTFs. For construction activities, NBC shall provide RIRRC, its Subcontractors and their respective Representatives with access to the WWTFs, as follows: (i) to Bucklin Point from Monday through Friday between the hours of 7:00 a.m. and 5:00 p.m. and on Saturday between the hours of 7:00 a.m. and noon, (ii) to Field's Point from Monday through Saturday between the hours of 7:00 a.m. and 5:00 p.m. RIRRC acknowledges that NBC is responsible for safety and security at the WWTFs and agrees that RIRRC will, and will require its Subcontractors and Representatives to, comply with all rules and regulations of NBC regarding access to and activities at the WWTFs.

(n) Clean-Up and Waste Disposal. RIRRC shall keep those areas of the WWTFs in which RIRRC performs the WWTFs Improvements Services reasonably free from accumulation of waste materials, rubbish and other debris resulting from construction of the WWTFs Improvements and shall employ spill containment consistent with NBC's stormwater permit and spill control program.

(o) Startup and Shakedown. The WWTFs Improvements Services shall include the startup and shakedown of all components of the WWTFs Improvements in accordance with the manufacturers' recommendations, calibration of controls, and all other startup and shakedown functions customarily performed in accordance with standard industry practice.

(p) <u>WWTFs Improvement Performance Testing</u>. Upon completion of the construction of the WWTFs Improvements, RIRRC will conduct performance testing on the WWTFs Improvements in accordance with standard industry practice to determine whether the WWTFs Improvements meet the WWTFs Improvements Preliminary Plans.

Section 3.4 <u>Beneficial Reuse Fermit</u>. RIRRC shall make all reasonable commercial efforts to obtain the necessary permits to beneficially reuse the Processed Biosolids.

Section 3.5 Noncompliance with Project Schedule. (a) The Parties have mutually agreed to the Project Schedule referenced in Sections 3.2 and 3.3 hereof to effectuate the commencement, execution and completion of the Project. If RIRRC fails to commence the Dewatering Services contemplated in Sections 4.2(a)(i) and 4.2(b)(i) hereof by the Commencement Date, NBC may terminate this Agreement in accordance with Section 8.4. If RIRRC fails to provide the services contemplated in Section 4.2(a)(ii), if applicable, NBC may terminate this Agreement in accordance with Section 8.4. If RIRRC fails to provide the services contemplated in Section 4.2(b)(ii), if applicable, NBC may terminate this Agreement in accordance with Section 8.4. If RIRRC fails to make application for the Pre-Construction Permits for the WWTFs Improvements within 180 days of the Notice to Proceed, NBC may terminate this Agreement in accordance with Section 8.4. If, through no fault of NBC, Construction of the WWTFs Improvements is not completed by March 1, 2006, as modified by Force Majeure, NBC may terminate this Agreement in accordance with Section 8.4. If RIRRC fails to commence construction of the Facility by September 1, 2006, NBC may terminate this Agreement in accordance with Section 8.4. If, through no fault of NBC, Construction of the Facility is not completed by September 1, 2007, as modified by Force Majeure, NBC may terminate this Agreement in accordance with Section 8.4, subject to Section 8.6 herein.

(b) The failure of NBC to exercise its termination rights under this Section shall in no way constitute a waiver of NBC to exercise its existing or subsequent termination rights.

Section 3.6 Compliance with Applicable Laws. RIRRC shall comply with and shall perform the WWTFs Improvements Services, including, without limitation, the design and construction of the WWTFs Improvements, in compliance with all Applicable Laws. Notwithstanding the foregoing, the effect of any Change in Law enacted after the Contract Date on the Service Fee calculated in accordance with Section 5.1 hereof shall be determined in accordance with said Section.

### ARTICLE IV

## **BIOSOLIDS TRANSPORTATION AND PROCESSING SERVICES**

Section 4.1 <u>Commitment to Tender NBC Biosolids</u>. Commencing on the Commencement Date, NBC shall make available all NBC Biosolids to RIRRC at the WWTFs on the terms set forth in Sections 4.2 and 4.3 hereof and RIRRC shall accept all NBC Biosolids made available to RIRRC by the NBC.

Section 4.2 <u>Commitment to Provide Dewatering Services</u>. Subject to Section 4.13, on and after the Commencement Date, RIRRC shall provide the following Dewatering Services to NBC:

#### (a) Bucklin Point.

 (i) RIRRC shall accept all NBC Biosolids made available to RIRRC at Bucklin Point and provide Dewatering Services for such NBC's Biosolids generated at Bucklin Point as contemplated by the WWTFs Improvements Preliminary Plans and WWTFs Design Documents. NBC shall provide RIRRC access to Bucklin Point's dewatering building 24 hours per day, seven days per week to perform the Dewatering Services, subject to Section 3.3(m) hereof.

- (ii) In the event that those WWTFs Improvements to be constructed at Bucklin Point have not been completed by December 31, 2004, RIRRC shall accept and dispose of all NBC Biosolids made available to RIRRC commencing on January 1, 2005. In the event that RIRRC utilizes temporary mobile dewatering equipment, adequate odor control as specifed by NBC, shall be used. NBC shall use its best efforts to maintain the solids content of its Biosolids as currently exists.
- (iii) No Other Biosolids may be dewatered at Bucklin Point other than NBC Biosolids which are generated at Bucklin Point.
- (b) Field's Point

(i) RIRRC shall accept all NBC Biosolids made available to RIRRC at Field's Point and provide Dewatering Services for such NBC's Biosolids generated at Field's Point as contemplated by the WWTFs Improvement Preliminary Plans and WWTFs Design Documents. NBC shall provide RIRRC access to Field's Point 24 hours per day, seven days per week to perform the Dewatering Services, subject to Section 3.3(m) hereof.

(ii) In the event that those WWTFs Improvements to be constructed at Field's Point have not been completed within 18 months from the Notice to Proceed, RIRRC shall accept and dispose of all NBC Biosolids made available to RIRRC. In the event that RIRRC utilizes temporary mobile dewatering equipment, adequate odor control, as specified by NBC, shall be used.

- (iii) Prior to the Commencement Date and with at least 90 days written notice to NBC, RIRRC may elect to begin to accept and dispose of all NBC Biosolids made available to RIRRC from Field's Point at a date earlier than the 18 month anniversary from the Notice to Proceed but not earlier than January 1, 2005.
- (iv) No Other Biosolids may be dewatered at Field's Point other than NBC Biosolids which are generated at Field's Point.

Section 4.3Commitment to Provide Transportation and ProcessingServices.On and after the Commencement Date, RIRRC shall provide the followingTransportation Services and Processing Services to NBC:

(a) Bucklin Point. Upon performance of the Dewatering Services contemplated in Section 4.2(a) hereof, RIRRC shall transport such NBC Biosolids for Processing and shall Process and Dispose of all such NBC Biosolids. NBC shall provide RIRRC access to Bucklin Point from Monday through Friday between the hours of 7:00 a.m. and 5:00 p.m. and on Saturday between the hours of 7:00 a.m. and noon to perform such Transportation Services.

(b) Field's Point. Upon performance of the Dewatering Services contemplated in Section 4.2(b) hereof, RIRRC shall transport such NBC Biosolids for Processing and shall Process and Dispose of all such NBC Biosolids.

Section 4.4 Commitment to Process NBC Biosolids. On and after the Processing Services Date, RIRRC shall accept a minimum of 50% of all NBC Biosolids for Processing at the Facility and shall Process said percentage of NBC Biosolids at the Facility.

Section 4.5Commitment to Accept Processed Biosolids. On and after theProcessing Services Date, RIRRC shall utilize NBC Processed Biosolids from the Facility in a

beneficial re-use program so that a minimum of 50% of all NBC Biosolids are used in a beneficial re-use manner.

Section 4.6 Backup Services. On and after the Processing Services Date, in the event that RIRRC is unable to provide Processing Services at the Facility for any reason, KIRRC shan accept all NBC Biosolids that would otherwise be Processed by KIRRC at the Facility and arrange for their transportation, Processing and Disposal at a suitable alternative location in accordance with all Federal, State and local laws and regulations ("Backup Services").

Section 4.7 Return Water - Facility. (a) If applicable, based on the Facility Site, RIRRC shall transport via truck to NBC and NBC shall accept from RIRRC the Return Water generated at the Facility during Processing so long as the Return Water is derived from the Processing of NBC Biosolids, and is of an amount and characteristics which are mutually agreeable to RIRRC and NBC, such agreement not to be unreasonably withheld. Prior to the Processing Services Date NBC shall notify RIRRC as to which of the WWTFs the Return Water is to be returned. Upon 24 hours notice to RIRRC, NBC may change the specified WWTF.

(b) RIRRC shall be responsible for obtaining, complying with and paying for all necessary Governmental Approvals required for the discharge of Return Water from the Facility, including, if applicable, a Sewer Connection Permit and an Industrial Wastewater Discharge Permit, and for paying NBC the standard fees imposed by NBC on industrial users (the "NBC Fees"), subject to Section 5.3(a)(ii). With respect to Return Water not attributable to the Processing of NBC Biosolids from the Facility, RIRRC shall be responsible for paying NBC the standard fees imposed by NBC responsible for paying NBC the standard fees industrial users (the "NBC Frees"). NBC Biosolids from the Facility, RIRRC shall be responsible for paying NBC the standard fees imposed by NBC on similar industrial users (the "NBC Fees"). NBC shall use best efforts to cooperate with and assist RIRRC in obtaining the applicable permits.

(c) RIRRC shall maintain such records as are reasonably necessary to allocate among Return Water attributable to NBC Biosolids, and any Other Biosolids Processed at the Facility.

Section 4.8 Procurement. RIRRC shall provide and pay for all materials, labor, tools, equipment, containers, utilities, supplies, transportation, administration, insurance, incidentals and other services and items necessary for the rendering of the Dewatering Services, Transportation Services, and Processing Services.

Socioa 4.9 Meighing of Deliverian

(a) RIRRC shall maintain or cause to be maintained appropriate measurement equipment at the Facility for the purpose of determining the total tonnage of NBC Biosolids entering and leaving the Facility. RIRRC shall use certified scales to weigh and determine the tonnage of NBC Biosolids being transported from the WWTF Improvements to locations other than the Facility.

(b) If at any time testing of the measurement equipment used by RIRRC indicates that such equipment does not meet applicable accuracy requirements, the records actually recorded during the preceding thirty (30) days shall be adjusted by mutual agreement of RIRRC and NBC. If such measurement equipment is incapacitated or is being tested, RIRRC shall estimate as accurately as practicable the quantities required to be determined pursuant to this Section 4.9 on the basis of truck volumes and estimated data obtained from historical information. These estimates shall take the place of actual measurement records during the measurement equipment outage. If NBC shall disagree with RIRRC's estimate and the Parties fail to resolve such disagreement, the Dispute shall be resolved in accordance with Section 12.12 hereof, and historical quantities shall be utilized pending the resolution of such Dispute.

Section 4.10 Service Coordination: Personnel.

(a) RIRRC shall on the Contract Date and from time to time thereafter,
 designate in writing one person to act as its service coordinator, with respect to the day-to-day
 matters which may arise during the performance of this Agreement, and such person shall have

authority pursuant to such written designation to transmit instructions and receive information and confer with NBC's service coordinator.

(b) NBC shall, on the Contract Date and from time to time thereafter, designate in writing a person to act as its service coordinator, with respect to the day-to-day matters which may arise during the performance of this Agreement, and such person shall have authority pursuant to such written designation to transmit instructions and receive information and confer with RIRRC's service coordinator.

(c) A representative of RIRRC shall be designated to respond to emergencies twenty-four (24) hours a day during the performance of this Agreement.

(d) All RIRRC personnel and its agents shall be qualified for their positions and shall have all necessary licenses required by Applicable Laws.

## Section 4.11 <u>Record Keeping and Reporting.</u>

(a) RIRRC shall establish and maintain an information system to provide storage and ready retrieval of data regarding its performance of the Dewatering Services, Transportation Services and Processing Services, including, but not limited to, all information reasonably necessary to verify calculations made pursuant to this Agreement. NBC may with full cooperation of RIRRC, inspect the Dewatering Facilities and the Facility and the information system and data to determine whether RIRRC is accurately recording the information reasonably necessary to make the calculations required by this Agreement. RIRRC shall maintain written daily records of the identity of each vehicle delivering NBC Biosolids to the Facility and the amount of such NBC Biosolids delivered. RIRRC shall maintain all daily measurement records for the longer of (x) a period of five (5) years, or (y) such period as is required by applicable law, and shall provide copies of such records to NBC upon request.

(b) RIRRC shall provide NBC in writing, by the tenth (10th) Business Day of each Billing Period, the following operating data for the prior Billing Period: (1) the quantity of NBC Biosolids accepted by RIRRC at the WWTFs; (2) the quantity of NBC Biosolids accepted for Backup Services pursuant to Section 4.6 hereof; (3) the quantity of Return Water delivered to Field's Point and Bucklin Point if applicable and a reasonable allocation of such Return Water among NBC Biosolids, and Other Biosolids; and (4) an accounting for each Annual Cycle pursuant to Section 5.1.

## Section 4.12 <u>Unacceptable Biosolids</u>.

(a) RIRRC shall at all times have the right but not the obligation to test and analyze, at its own cost, NBC Biosolids to determine whether the NBC Biosolids are Acceptable Biosolids. All such testing and analysis shall be conducted and performed by Rhode Island or federal certified laboratories and other qualified personnel. RIRRC shall promptly give NBC copies of any test results that indicate that NBC Biosolids are Unacceptable Biosolids and shall provide NBC with a split sample of any such NBC Biosolids.

(b) If NBC knows or determines that the NBC Biosolids to be delivered to RIRRC during a specified period of time will be Unacceptable Biosolids, NBC shall promptly notify RIRRC in writing, describing in detail why such NBC Biosolids are Unacceptable Biosolids.

(c) RIRRC shall arrange for the Processing or Disposal, at NBC's cost pursuant to 5.3(a)(i), of all NBC Biosolids made available to RIRRC that RIRRC determines are Unacceptable Biosolids in the most cost effective manner, utilizing entities and methods that are fully licensed and permitted for such Processing or Disposal.

(d) RIRRC shall not knowingly accept any Biosolids at the Facility the acceptance, Processing or Disposal of which would cause a violation of any Applicable Laws.

### Section 4.13 <u>Processing Services Prior to the Processing Services Date.</u>

Notwithstanding anything to the contrary contained in the Article IV, RIRRC shall provide the following Prior Processing Services prior to the Processing Service Date:

(a) Commencing on the Notice to Proceed and ceasing on the Commencement
 Date, in the event of a Field's Point Emergency, RIRRC shall accept, Process and Dispose of all
 NBC Biosolids generated at Field's Point and tendered to RIRRC.

(b) Commencing on the Commencement Date and ceasing on the Processing Services Date, in the event that RIRRC is unable to provide the Dewatering Services at the WWTFs contemplated in Section 4.2 hereof for any reason, RIRRC shall accept and dispose of all NBC Biosolids made available to RIRRC in accordance with all Federal, State and local laws and regulations.

Section 4.14 Operating Procedures and Scheduled Maintenance. RIRRC shall develop written operating procedures and a written maintenance schedule for the WWTF Improvements and the Facility that comply with all Applicable Laws, including Environmental Laws, and Applicable Permits, and shall use its best efforts to operate and maintain the Facility in accordance therewith. RIRRC shall update such operating procedures and maintenance schedule from time to time to ensure that they remain consistent with the standard industry practice.

## ARTICLE V

#### FEES

#### Section 5.1 Se

<u>Service Fee.</u>

(a) As more specifically set forth in this Article V, in consideration of the Dewatering Services, Transportation Services, and Processing Services provided by RIRRC

under this Agreement, commencing on the Commencement Date, NBC shall pay a Service Fee for each Billing Period calculated in accordance with the following formula:

Service Fee = VSF + PC

where:

VSF = Variable Service Fee, which shall be the product of (i) times (ii); where (i) equals \$325 multiplied by the EF, in accordance with Section 5.2, and (ii) equals the number of Dry Tons of NBC Biosolids accepted, dewatered, Processed and/or Disposed by RIRRC during the billing period.

> PC = Pass-through Costs, which shall be determined in accordance with Section 5.3 hereof;

(b) In the event that RIRRC renders any Dewatering Services, Transportation Services, and Processing Services to NBC prior to the Processing Services Date during a performance testing schedule mutually agreed to by RIRRC and NBC and conducted pursuant to Section 3.2 (c), 3.3(o) and/or 3.3(p) and so long as NBC Biosolids are fully Processed and Disposed by RIRRC without returning any portion of said NBC Biosolids to either Field's Point or Bucklin Point for treatment, NBC shall pay a Testing Services Fee to RIRRC for each Billing Period equal to \$325 times the number of dry Tons of NBC Biosolids accepted, Dewatered, Processed and Disposed by RIRRC during such Billing Period.

(c) In the event that RIRRC renders any Prior Processing Services to NBC pursuant to Section 4.13, NBC shall pay a services fee to RIRRC for each Billing Period equal to \$325 times the number of dry Tons of NBC Biosolids accepted by RIRRC during such Billing Period ("Prior Processing Services Fee").

(d) Notwithstanding anything contained herein to the contrary, in the event, following the Contract Date, a Change in Law occurs that imposes significantly more stringent obligations upon RIRRC and specifically materially adversely affects RIRRC's ability to perform its obligations hereunder, the Parties agree to negotiate in good faith an adjustment to the Service Fee to reasonably compensate RIRRC to perform its obligations hereunder in compliance with said Change in Law. If the Parties are unable to agree to such adjustment, the Parties shall proceed with the Dispute Procedures set forth in Section 12.12 hereof.

(e) Notwithstanding Sections 5.1(a), 5.1(b), 5.1(c), and 5.1(d) hereof, nothing in this Agreement shall be construed to obligate the NBC to pay a Service Fee unless RIRRC provides the Dewatering Services, Transportation Services, Processing Services, Backup Services, or Prior Processing Services contemplated herein this Agreement, or unless RIRRC is ready, willing and able to provide the Dewatering Services, Transportation Services, Processing Services, Backup Services, or Prior Processing Services and the NBC fails to make its Biosolids available for such services.

Section 5.2 Escalation Factor. The Escalation Factor (EF) shall be the CPIU divided by the CPIU Base, and the application of the Escalation Factor may result in an increase but not a decrease of the components of the Service Fee to which the Escalation Factor is applicable. In each year, the Escalation Factor shall be calculated using CPIU for the month of November in the year immediately preceding the year in which the Escalation Factor is calculated, and shall be effective as of January 1st of such year through December 31st of such year. Notwithstanding the above, the Escalation Factor from (i) the Commencement Date until a period of twelve (12) months after the Commencement Date or (ii) the Processing Services Date, whichever is later shall be 1.0. Notwithstanding anything contained in this Article 5 hereof, calculation of the Escalation Factor shall not become applicable until the Processing Services Date and shall not be calculated or applied to any Testing Services Fee invoiced pursuant to Section 5.1(b) or any Prior Processing Services Fee invoiced pursuant to Section 5.1(c).

However, the Escalation Factor shall be calculated and applied to all Service Fees invoiced pursuant to Section 5.1(a), including those which arise out of the performance of Backup Services pursuant to Section 4.6.

# Section 5.3 Pass-through Costs.

- (a) The Pass-through Costs shall consist of:
  - (i) the incremental cost of loading, transporting and Disposal of Unacceptable Biosolids and Hazardous Waste over the cost of loading, transporting and Disposal of NBC Biosolids as described in Section 4.12 hereof;
  - (ii) the actual cost of the NBC Fees attributable to NBC Biosolids;
  - (iii) any adjustment to the Service Fee pursuant to Section 5.1(d) hereof;
  - (iv) the incremental costs of insurance incurred as a result of NBC's adjustment of required insurance policies or amount in accordance with Section 7.5.

(b) All costs referred to in Section 5.3(a) shall be allocated to each Billing Period in accordance with generally accepted accounting principles.

(c) RIRRC shall provide NBC with Cost Substantiation for any costs incurred by RIRRC for which RIRRC seeks compensation as a Pass-through Cost in accordance with this Section 5.3.

Section 5.4 Payment. NBC shall pay all Service Fees, Prior Processing Service Fees and Testing Services Fee to RIRRC or its designee as submitted in writing to NBC. Said payment arrangements to a designee shall be at the request and for the accommodation of

RIRRC. The Service Fee shall be paid within 30 days of NBC's receipt of an invoice in form and substance reasonably satisfactory to NBC.

Section 5.5 Force Majeure Costs. Except as provided for in Section 5.1(d), in the event of a Force Majeure Event, excepting a Force Majeure Event caused by a labor dispute or union strike, RIRRC shall bear any and all incremental increased costs associated with the continuation of providing the Dewatering Services, Transportation Services and Processing Services hereunder due to conditions caused by the Force Majeure Event. NBC shall not be responsible for any increased costs associated with said continuation of providing the Dewatering Services, Transportation Services and Processing Services.

### **ARTICLE VI**

## **SUBCONTRACTORS**

Section 6.1 Subcontractors. RIRRC shall select only those vendors, suppliers, materialmen, consultants and other subcontractors (the "Subcontractors") as have, in the reasonable opinion of RIRRC, attained a standard of reliability and performance comparable to RIRRC's. NBC shall have the right to approve all Subcontractors that are retained by RIRRC to perform any material part of the WWTFs Improvements Services, Dewatering Services, Transportation Services and Processing Services hereunder, which approval shall not be unreasonably withheld, conditioned or delayed.

Section 6.2 Payment to Subcontractors. RIRRC shall be solely responsible for paying each Subcontractor and any other Person to whom any amount is due for services, labor, equipment, materials or supplies in connection with the services to be performed by RIRRC hereunder with respect to the Facility and the rendering of the WWTFs Improvements Services, Dewatering Services, Transportation Services and Processing Services hereunder. RIRRC shall indemnify and hold harmless NBC with respect to the acts and omissions of the

Subcontractors, and for all amounts due to such Subcontractors and other persons, in accordance with Section 9.2 hereof.

Section 6.3 No Privity. Excepting the third party beneficiary rights contemplated in Section 12.18 herein, NBC shall not be deemed by virtue of this Agreement to have any contractual obligation to or relationship with any Subcontractor or any other person who has rendered services, labor, equipment, materials or supplies in connection with the services to be performed by RIRRC with respect to the Facility and the WWTFs Improvements Services, Dewatering Services, Transportation Services and Processing Services hereunder

## **ARTICLE VII**

#### **INSURANCE OBLIGATIONS**

## Section 7.1 General.

(a) RIRRC shall provide proof of insurance in the form provided for in Sections 7.2 and 7.3 hereof, and keep such insurance in full force and effect during the Term of this Agreement.

(b) Insurance coverage shall be evidenced by a Certificate of Insurance submitted in a form reasonably acceptable to NBC.

(c) Insurance coverage shall be provided by (i) an insurance company licensed to provide insurance in the State of Rhode Island and that has an A.M. Best or S&P Insurance Rating minimum of "A" or (ii) a surplus line carrier authorized to write business in the State of Rhode Island that has an A.M. Best or S&P Insurance Rating minimum of "A".

(d) Each policy shall provide that NBC will receive thirty (60) days' advance notice of cancellation, non-renewal, or reduction, except that ten (10) days notice will be provided in the event of cancellation for non-payment. Each policy shall provide that the

insuring company shall not be released of its obligations if it fails to satisfy such notice requirements.

Section 7.2 Required Coverage. Prior to the commencement of any construction activities and through the Term of this Agreement, RIRRC shall obtain and keep or shall cause its Subcontractors or independent contractors and their respective Representatives to obtain and keep in force during the Term of this Agreement the following insurance:

(a) Commercial general liability on an occurrence basis to include all operations and premises coverages, protective liability, products liability, and broad form general liability for limits of not less than \$1,000,000 each occurrence and \$3,000,000 aggregate limits. A per location aggregate shall apply. RIRRC and its subcontractor shall include NBC as an additional insured on a primary non-contributing basis.

(b) Comprehensive Automobile Liability to include all owned, hired, leased and non-owned vehicles for a combined single limit (CSL) of liability of \$1,000,000 each accident. RIRRC and its subcontractor shall include NBC as an additional insured on a primary non-contributing basis

(c) Statutory workers compensation for all of RIRRC's employees and its Subcontractors' or independent contractors' and their respective Representatives and employees, at the Project, complying with the statutes of the State of Rhode Island, to include an Employers Liability B coverage limit of \$500,000/\$500,000/\$500,000.

(d) Pollution Liability with limits of \$5,000,000 each occurrence, \$5,000,000 each pollution condition to include damages due to claims for "bodily injury", "property damage" or "cleanup costs" that result from "pollution conditions" at, on or emanating from the Project. The policy shall include coverage for pollution conditions from transported cargo. RIRRC and its subcontractor shall include NBC as an additional insured on a primary non-contributing basis

(e) Umbrella Liability Policy for limits of \$15,000,000 Bodily Injury and Property Damage limit each occurrence with a self-retention not to exceed \$100,000. All limits of the general liability, automobile liability and workers compensation conforming to the minimum underlying requirements of the umbrella liability policy. RIRRC and its subcontractor shall include NBC as an additional insured on a primary non-contributing basis.

Section 7.3 Waiver. RIRRC and its subcontractors and independent subcontractors shall waive all rights against NBC and their agents, officers, directors and employees for recovery of damages to the extent these damages are covered by commercial general liability, commercial auto liability, pollution liability, workers compensation and employers liability and commercial umbrella liability insurance maintained pursuant to this Section 7.

Section 7.4 Inquiries of Insurance Carriers. NBC reserves the right to request that RIRRC make direct inquiries to any of RIRRC's insurance carriers and RIRRC agrees to promptly make such inquiries to any of RIRRC's insurance carriers and obtaining any reasonably desired information.

Section 7.5 Adjustments. NBC may, subject to the approval of RIRRC, adjust the requirements herein for policies and amounts of insurance required under this Article VII to reflect inflation and changes in insurance market conditions, and any increase in insurance costs resulting from such adjustment shall be included as a Pass-through Cost hereunder.

Section 7.6 Maintenance Reserve. From and after the Commencement Date, RIRRC shall cause its Subcontractor, PSLLC/Synagro, to maintain a maintenance letter of credit, payment bond or similar instrument in favor of, and in form and substance reasonably satisfactory to NBC in the amount of \$200,000 less the amount of any maintenance or similar reserve established under the terms of its financing for the Project. The terms of such maintenance letter of credit, payment bond or other instrument shall permit NBC to draw down

up to \$100,000 upon a) an early termination of RIRRC's agreement with its Subcontractor, PSLLC/Synagro, and b) upon certification by NBC that the amount so drawn is necessary to remedy RIRRC's failure to maintain the WWTFs Improvements in accordance with the terms of this Agreement or to place the WWTFs in a condition that permits for the continued operation for the intended purpose of receiving and dewatering Biosolids.

# **ARTICLE VIII**

# **DEFAULT AND TERMINATION**

Section 8.1 Events of Default by RIRRC. Each of the following shall constitute an Event of Default on the part of RIRRC:

(a) The failure or refusal by RIRRC to fulfill any of its material obligations under this Agreement (except those matters covered by Sections 8.1 (b), 8.1(c), and 8.1(d)) which shall be Events of Default as described in said Sections) provided, however, that no such failure or refusal shall constitute an Event of Default giving NBC the rights set forth in Section 8.3 of this Agreement unless and until:

(i) NBC shall have given written notice to RIRRC stating that an
 Event of Default (to be described in reasonable detail in such notice) has occurred
 or exists which will, unless corrected, give rise to the rights set forth in Section
 8.3 of this Agreement; and

(ii) RIRRC shall not have commenced reasonable action to correct such default within thirty (30) days or corrected such default within one hundred twenty (120) days from the date of the notice given pursuant to Section 8.1(a)(i) hereof, unless a longer period is otherwise agreed.

(b) The failure on the part of RIRRC to pay any amount required to be paid under this Agreement within thirty (30) days after receipt of written demand from NBC stating in such notice that the failure to pay shall constitute an Event of Default giving rise to a right to terminate this Agreement.

(c) Any material misrepresentation by RIRRC in this Agreement with respect to the representations contained herein or a breach of the warranties contained herein.

(d) A material change in the existence of RIRRC due to repeal or modification of Rhode Island General Laws, § 23-19-1, et seq.

Section 8.2Events of Default by NBC.Each of the following shallconstitute an Event of Default on the part of NBC:

(a) The failure or refusal by NBC to fulfill any of its material obligations under this Agreement (except those matters covered by Sections 8.2 (b), 8.2(c) and 8.2(d) which shall be Events of Default as described in said Sections) provided, however, that no such failure or refusal shall constitute an Event of Default giving RIRRC the rights set forth in Section 8.3 of this Agreement unless and until:

(i) RIRRC shall have given written notice to NBC stating that an
 Event of Default (to be described in reasonable detail in such notice) has occurred
 or exists which will, unless corrected, give rise to the rights set forth in Section
 8.3 of this Agreement; and

(ii) NBC shall not have commenced reasonable action to correct
 such default within thirty (30) days or corrected such default within one hundred
 twenty (120) days from the date of the notice given pursuant to Section 8.2(a)(i)
 hereof, unless a longer period is otherwise agreed.

(b) The failure on the part of NBC to pay any amount required to be paid to RIRRC under this Agreement within thirty (30) days after receipt of written demand from RIRRC stating in such notice that the failure to pay shall constitute an Event of Default giving rise to the rights set forth in Section 8.3 of this Agreement.

(c) Any material misrepresentation by NBC in this Agreement with respect to the representations contained herein or a breach of the warranties contained herein.

(d) A material change in the existence of NBC due to repeal or modification of Rhode Island General Laws, § 46-25-1, et seq.

## Section 8.3 <u>Remedies for Default</u>.

(a) Upon the occurrence of an Event of Default by a Party hereto and subject to the Dispute resolution procedures set forth in Section 12.12 hereof, the non-defaulting Party shall have the right to: (i) seek damages, as may be limited by this Agreement, including without limitation Section 12.13 of this Agreement, and pursue any other rights at law or in equity; or (ii) seek damages, as may be limited by this Agreement, and terminate this Agreement. A Party's right to seek damages in the event of an Event of Default by the other Party and a termination of this Agreement shall survive such termination.

(b) The failure of either Party to exercise any rights available upon the occurrence of an Event of Default shall in no way constitute a waiver of that Party's rights to exercise its remedies for the existing or a subsequent Event of Default.

(c) Neither the exercise of, nor the failure to exercise, any remedy provided for in this Article VIII will constitute an election of remedies or limit any Party in any manner in the enforcement of any other remedies that may be available to it.

# Section 8.4 <u>Termination</u>.

(a) NBC's Right to Terminate. NBC may terminate this Agreement (i) for the reasons specified in Section 3.5 and Section 11.3 hereof, or (ii) upon the occurrence of an Event of Default by RIRRC as provided in Section 8.3(a), or (iii) upon the occurrence of a Force Majeure Event for which NBC bears all costs, in the event that the act, event or condition constituting the Force Majeure Event has not been cured or otherwise ceased to exist and is not reasonably likely to be capable of being cured, in the opinion of NBC, within 120 days thereafter.

(b) RIRRC's Right to Terminate. RIRRC may terminate this Agreement (i) for the reasons specified in Section 11.3 hereof, or (ii) upon the occurrence of an Event of Default by NBC as provided in Section 8.3(a) or (iii) upon the occurrence of a Force Majeure Event for which RIRRC bears the cost, in the event that the act, event or condition constituting the Force Majeure Event has not been cured or otherwise ceased to exist and is not reasonably likely to be capable of being cured, in the opinion of RIRRC, within 120 days thereafter.

(c) Procedure for Termination. If either Party has a right of termination in accordance with this Section 8.4, the same may be exercised by written notice of termination given to the other Party at least thirty (30) days prior to the date of termination. Except as expressly provided in this Agreement, the exercise of the right of termination shall not relieve the defaulting Party of any obligations or liabilities required by or incurred as a result of this Agreement prior to the effective date of termination.

(d) Reimbursement for Subcontractor Development Costs. If, pursuant to its Agreement with PSLLC/Synagro, RIRRC terminates the Agreement due to a failure of PSLLC/Synagro to obtain permits necessary for construction, despite good faith efforts to obtain such permits by PSLLC/Synagro, and if RIRRC pays \$150,000 to PSLLC/Synagro in

41

consideration of development costs put into the project by PSLLC/Synagro, RIRRC may seek reimbursement from NBC and NBC shall reimburse RIRRC in the amount of \$75,000.

Section 8.5 Rights and Obligations upon Termination. In the event of a termination in accordance with this Article VIII, the parties shall remain liable for any and all obligations accruing prior to the date of termination, but any rights, obligations and liabilities on the part of either Party arising under this Agreement after the effective date of termination shall be terminated; provided, however, that any liabilities that may arise pursuant to any Section hereof that provides that it shall survive the termination of this Agreement shall survive such termination. Notwithstanding the foregoing, neither party shall be liable to the other party for consequential, incidental or special damages, and neither party shall have a right to damages which would include cover or lost profits. In addition, any right, obligation or liability arising hereunder prior to the effective date of termination or relating to actions or omissions prior to the effective date of termination.

Section 8.6 Obligation as to WWTFs Improvements. If after commencement of the Construction Period for the WWTFs Improvements, it is determined that, due to no fault of RIRRC, RIRRC will not be issued the Applicable Permits and or necessary Governmental Approvals for the construction and/or operation of the Facility, notwithstanding anything stated to the contrary, all rights and obligations of the Parties relating to the Facility shall cease. In such event, the Processing Services Date, for purposes of Section 5.2, shall be deemed to be the Commencement Date. RIRRC shall complete construction of the WWTFs Improvements and thereafter provide the Dewatering, Transportation, Processing and Disposal Services contemplated in Section 4.2 and 4.3 herein for a period of 6½ years. Thereafter, this Agreement shall terminate and NBC shall retain ownership of the WWTFs Improvements. This Section shall survive termination of this Agreement.

# **ARTICLE IX**

# LIABILITY AND INDEMNIFICATION

Section 9.1 Liability. Except as expressly provided in this Agreement, neither Party shall be responsible for any liability, indebtedness or other obligation of the other Party, its Representatives or Subcontractors.

### Section 9.2 **<u>RIRRC Indemnification.</u>**

(a) Notwithstanding any other provisions of this Agreement to the contrary, to the fullest extent permitted by law, and except to the extent caused by the negligent or intentional act or omission of NBC or its Representatives, RIRRC agrees to defend, indemnify, protect and hold harmless NBC and its Representatives, from and against any and all claims (including thirdparty claims), suits, losses, liabilities, penalties, damages, detriment, costs and expenses, however designated and including reasonable attorneys' fees, for injuries (including death) to persons, or damage to property, or violations of federal, state or local laws, including, but not limited to, violations of Environmental Laws:

(i) arising out of or in connection with a breach of RIRRC's obligations
 hereunder or the negligent (including grossly negligent), willful or intentional acts, errors
 or omissions of RIRRC, its Representatives or any Subcontractor or independent
 contractor engaged by RIRRC pursuant to this Agreement; or

 (ii) imposed pursuant to or arising out of any Applicable Laws relating to or arising from RIRRC's performance of or failure to perform this Agreement, including, but not limited to, under any Environmental Laws regulating the loading, Transportation,

Processing and Disposal of NBC Biosolids, Unacceptable Biosolids, Hazardous Waste, Final Products or any other materials.

(b) Anything to the contrary in Section 9.2(a) notwithstanding, RIRRC's obligations under Section 9.2(a) shall in all events be limited to the extent of any money damages or injunctive relief obtained by RIRRC under and pursuant to RIRRC's contract with PSLLC/Synagro referenced in Section 11.1(a)(v) of this Agreement; and provided further that RIRRC does hereby covenant to take all reasonable actions to seek money damages or injunctive relief as may be available to RIRRC for the breach of the aforementioned contract with PSLLC/Synagro.

# Section 9.3 NBC Indemnification.

(a) Notwithstanding any other provisions of this Agreement to the contrary, to the fullest extent permitted by law, and except to the extent caused by the negligent or intentional act or omission of RIRRC, its Subcontractors or their respective Representatives, NBC agrees to defend, indemnify, protect and hold harmless RIRRC, its Subcontractors and their respective Representatives, from and against any and all claims (including third-party claims), suits, losses, liabilities, penalties, damages, detriment, costs and expenses, however designated and including reasonable attorneys' fees, for injuries (including death) to persons, or damage to property, or violations of federal, state or local laws, including, but not limited to, violations of Environmental Laws:

(i) arising out of or in connection with a breach of NBC's obligations
 hereunder or the negligent (including grossly negligent), willful or intentional acts, errors
 or omissions of NBC or its Representatives; or

(ii) imposed pursuant to or arising out of any Applicable Laws relating to or arising from NBC's performance of or failure to perform this Agreement, including, but

not limited to, under any Environmental Laws regulating the loading, Transportation, Processing and Disposal of NBC Biosolids, Unacceptable Biosolids, Hazardous Waste, Final Products or any other materials.

Section 9.4 Survival. The indemnities contained in this Article IX shall survive cancellation, expiration or termination of this Agreement provided that the indemnified Party seeks indemnity from the indemnifying Party prior to the expiration of any applicable statute of limitations period.

# Section 9.5 <u>Matters Involving Third Parties</u>.

(a) If any third party shall notify any Party (the "Indemnified Party") with respect to any matter (a "Third Party Claim") which may give rise to a claim for indemnification against the other Party (the "Indemnifying Party") under this Article IX, then the Indemnified Party shall promptly notify the Indemnifying Party thereof in writing.

(b) The Indemnifying Party will have the right at any time to assume and thereafter conduct the defense of the Third Party Claim with counsel reasonably satisfactory to the Indemnified Party; provided, however, that the Indemnifying Party will not consent to the entry of any judgment or enter into any settlement with respect to the Third Party Claim without the prior written consent of the Indemnified Party (not to be unreasonably withheld, conditioned or delayed) unless the judgment or proposed settlement involves only the payment of money damages and does not impose an injunction or other equitable relief upon the Indemnified Party.

(c) Unless and until an Indemnifying Party assumes the defense of the Third Party Claim as provided in Section 9.5(b) hereof, the Indemnified Party may defend against the Third Party Claim in any manner the Indemnified Party reasonably may deem appropriate.

(d) In no event will the Indemnified Party consent to the entry of any judgment or enter into any settlement with respect to the Third Party Claim without the prior

written consent of the Indemnifying Party (not to be unreasonably withheld, conditioned or delayed).

# **ARTICLE X**

## **REPRESENTATIONS AND WARRANTIES**

Section 10.1 <u>Representations of RIRRC</u>. RIRRC makes the following representations and warranties to NBC:

(a) Existence and Power; Authorization. RIRRC is a public corporation validly existing under the laws of the State of Rhode Island with the power under and pursuant to Rhode Island law to enter into and perform this Agreement. RIRRC has taken all necessary action and has complied with all provisions of Rhode Island law required to make this Agreement the valid and enforceable obligation of RIRRC. When executed and delivered by RIRRC, this Agreement will constitute the valid and binding obligation of RIRRC, enforceable in accordance with the terms hereof and the Resolution passed by the RIRRC Board of Commissioners on June 20, 2000 and amended and reinstated by the Resolution passed by the RIRRC Board of Commissioners on April 20, 2004 authorizing the execution and performance of this Agreement.

(b) Approvals. No approval, authorization, order or consent of, or declarations, registration of, or filing with, any Governmental Authority is required for the valid execution and delivery by RIRRC of this Agreement except those that have been duly obtained or made.

(c) No Conflicts. Neither the execution or delivery by RIRRC of this Agreement, nor the performance of its obligations in connection with the transactions contemplated hereby nor the fulfillment of the terms or conditions hereof (i) conflicts with, violates or results in a breach of any applicable law; or (ii) conflicts with, violates or results in a

breach of any form or condition of any judgment or decree, or any agreement or instrument, to which RIRRC is a party or by which RIRRC or any of its properties or assets are bound, or constitutes a default thereunder.

Section 10.2 <u>Representations of NBC</u>. NBC makes the following representations and warranties to RIRRC:

(a) Existence and Power. NBC is a public corporation validly existing under the laws of the State of Rhode Island with the power under and pursuant to Rhode Island law to enter into and perform this Agreement. NBC has taken all necessary action and has complied with all provisions of Rhode Island law required to make this Agreement the valid and enforceable obligation of NBC. When executed and delivered by NBC, this Agreement will constitute the valid and binding obligation of NBC, subject to Section 10.2(b) hereof, enforceable in accordance with the terms hereof and Resolution No. 2000:15 passed by the NBC Board of Commissioners on June 21, 2000 and amended and reinstated by Resolution No. 2004:05 passed by the NBC Board of Commissioners on January 21, 2004 authorizing the execution and performance of this Agreement.

(b) Approvals. Approval from the PUC and/or DPUC may be necessary for the valid execution and delivery by NBC of this Agreement. No other approval, authorization, order or consent of, or declarations, registration of, or filing with, any Governmental Authority is required for the valid execution and delivery by NBC of this Agreement except those that have been duly obtained or made.

(c) No Conflicts. Neither the execution or delivery by NBC of this Agreement, nor the performance of its obligations in connection with the transactions contemplated hereby nor the fulfillment of the terms or conditions hereof (i) conflicts with, violates or results in a breach of any applicable law; or (ii) conflicts with, violates or results in a breach of any form or condition of any judgment or decree, or any agreement or instrument, to

47

which NBC is a party or by which NBC or any of its properties or assets are bound, or constitutes a default thereunder.

### **ARTICLE XI**

## **CONDITIONS PRECEDENT**

# Section 11.1 <u>Conditions to Construction Period</u>.

(a) RIRRC's obligation to begin the construction of the WWTFs
 Improvements and the Facility shall be subject to the satisfaction or occurrence of the following conditions precedent:

(i) the Pre-Construction Permits and or approvals that must be obtained by the Parties prior to the construction of the Facility or the WWTFs
 Improvements (whichever relevant) shall have been obtained and shall be in full force and effect.

(ii) RIRRC shall have obtained certificates of insurance sufficient,
 in the reasonable opinion of NBC, to meet RIRRC's obligations under Article VII
 hereof; and

(iii) no action, suit or proceeding shall have been commenced or threatened in any federal, state or local court or administrative agency which, if the outcome is adverse to any party against whom relief is sought, would materially and adversely affect the performance by any Party to this Agreement of its obligations pursuant to this Agreement; and

(iv) RIRRC shall have received written notice from the NBC that each of the conditions set forth in Section 11.1(b) hereof has been satisfied or waived; and

(v) RIRRC shall have entered into an agreement with
 PSLLC/Synagro or other such Subcontractor as approved by NBC in accordance
 with Section 6.1 hereof, to effectuate its obligations under this Biosolids
 Processing Services Agreement.

(b) NBC's obligations hereunder relating to the start of the Construction Period shall be subject to the satisfaction or occurrence of the following conditions precedent:

(i) all Pre-Construction Permits and approvals that must be obtained by the Parties prior to the construction of the Facility or the WWTFs
 Improvements (whichever relevant) shall have been obtained and shall be in full force and effect; and

(ii) NBC shall have received approval of its revised Facility Plan(s) forField's Point and Bucklin Point on file with DEM, if required by DEM; and

(iii) NBC shall have obtained DPUC and/or PUC approval, if applicable, as to this Agreement; and

(iv) no action, suit or proceeding shall have been commenced or threatened in any federal, state or local court or administrative agency which, if the outcome is adverse to any party against whom relief is sought, would materially and adversely affect the performance by any Party to this Agreement of its obligations pursuant to this Agreement; and

(v) NBC shall have received written notice from RIRRC that each of the conditions set forth in Section 11.1(a) hereof has been satisfied or waived.

(vi) RIRRC shall have entered into an agreement withPSLLC/Synagro or other such Subcontractor as approved by NBC in accordance

with Section 6.1 hereof, to effectuate its obligations under this Biosolids Processing Services Agreement.

Section 11.2 <u>Conditions to Processing Services Date</u>. RIRRC's obligation to begin accepting Processed Biosolids at the Facility and the occurrence of the Processing Services Date, are subject to the satisfaction or occurrence of the following conditions precedent:

(a) all Applicable Permits necessary for the performance of RIRRC's obligations under this Agreement on the Processing Services Date shall have been obtained and shall be in full force and effect; and

(b) satisfactory completion of the performance testing on the Facility pursuant to 3.2(c) and the WWTFs Improvements pursuant to Section 3.3(p) hereof; and

(c) RIRRC shall have fulfilled its obligations under Section 7.6 hereof; and

(d) no action, suit or proceeding shall have been commenced or threatened in any federal, state or local court or administrative agency which, if the outcome is adverse to any party against whom relief is sought, would materially and adversely affect the performance by any Party to this Agreement of its obligations pursuant to this Agreement.

#### Section 11.3 Eailure of Occurrence or Satisfaction of Conditions

**Precedent.** The Parties shall proceed in good faith and shall use all of their respective reasonable commercial efforts to cause the satisfaction of all conditions precedent stated in this Article 11. If a party elects to terminate this Agreement in accordance with Section 8.4 on the basis that the other party has not proceeded in good faith nor used its reasonable efforts to satisfy all conditions precedent, such termination shall not negate nor effect RIRRC's obligation to perform any Processing Services for NBC pursuant to Section 4.13 hereof and this section. In the event of a termination pursuant to this Section 11.3 hereof, this Agreement shall remain in effect

for the limited purpose of, and only until, completion of such Processing Services pursuant to Section 4.13 hereof as are ongoing at the time of termination and for a period of 12 months after termination pursuant to this section.

# **ARTICLE XII**

## **GENERAL PROVISIONS**

Section 12.1 Relationship of the Parties. Except as otherwise explicitly provided herein, no Party to this Agreement will have any responsibility whatsoever with respect to services provided or contractual obligations of or assumed by the other Party and nothing in this Agreement will be deemed to constitute either Party a Representative of the other Party or to create any fiduciary relationship between the Parties. At all times throughout the term of this Agreement, RIRRC shall be an independent contractor to NBC, and shall not, in any manner whatsoever, by any action or deed, or the omission thereof, commit or be deemed to have committed NBC to any obligation irrespective of the nature thereof.

### Section 12.2 Access to the Facility.

(a) NBC and their respective agents and representatives shall have, at any reasonable time during the term of this Agreement and upon prior reasonable notice to RIRRC, the right to visit and to have RIRRC take other visitors through the Facility in order to observe and to permit others to observe the various services which RIRRC performs, and to cause to be conducted at NBC's cost and expense reviews of the Facility to determine in general whether RIRRC is in compliance with its obligations under this Agreement; provided, however, that such visitations and reviews shall not interfere with RIRRC's rights and obligations under this Agreement.

(b) In connection with such visitations and reviews, NBC shall comply, and shall cause its Representatives to comply, with all reasonable rules and regulations adopted by RIRRC, including reasonable safety-related restrictions on access to portions of the Facility.

Section 12.3 Assignment. This Agreement shall not be assigned or transferred by any Party without the written consent of the other Party, which consent shall not be unreasonably withheld; provided that assignment or pledge of this Agreement or any part hereof to a lender by RIRRC or any of its subcontractors in order to secure lending to complete the Project shall not be considered an assignment and shall not require NBC's consent.

Section 12.4 Binding Effect. This Agreement shall be binding upon, and inure to the benefit of, the Parties to this Agreement and any successors or assigns acquiring an interest hereunder consistent with Section 12.3 hereof.

## Section 12.5 <u>Notices</u>.

(a) All notices, consents, invoices and other communications required, permitted or otherwise delivered under this Agreement shall be in writing and may be faxed, or delivered by hand or mailed by first class registered or certified mail, return receipt requested, postage prepaid, or by nationally recognized express delivery service, charges prepaid, and shall be addressed as follows:

To RIRRC:

Rhode Island Resource Recovery Corporation65 Shun PikeJohnston, Rhode Island 02919Attention:Executive Director

with a copy to:

· ::

Providence Soils, LLC. c/o Synagro Northeast, Inc. 199 Municipal Road Waterbury, CT 06708 Attention: Region Vice President

PSLLC/Synagro Technologies, Inc. 1800 Bering Drive Houston, TX 77057 Attention: General Counsel

### To NBC:

Narragansett Bay Commission One Service Road Providence, RI 02905 Attention: Executive Director

with a copy to:

Narragansett Bay Commission One Service Road Providence, RI 02905 Attention: Deputy Director

(b) Changes in the respective addresses to which such notices, consents, invoices or other communications may be directed may be made from time to time by either Party by notice to the other Party in accordance with this Section 12.5. Notices and consents given by mail shall be deemed to have been given three (3) Business Days after the date of dispatch; notices and consents given by any other means shall be deemed to have been given when received.

Section 12.6 Entire Agreement. This Agreement constitutes the entire and complete agreement between the Parties with respect to the subject matter hereof, and supersedes all other agreements, understandings, arrangements, commitments and representations.

Section 12.7 <u>Other Documents; Further Assurances</u>. Each Party promises and agrees to execute and deliver any instruments and to perform any acts that may be reasonably requested by the other Party in order to give full effect to this Agreement.

Section 12.8 <u>Applicable Law</u>. The laws of the State of Rhode Island shall govern the validity, interpretation, construction and performance of this Agreement, as such laws apply to agreements executed and performed in the State of Rhode Island.

Section 12.9 Headings. Captions and headings in this Agreement are for ease of reference only and do not constitute an enforceable part of this Agreement.

Section 12.10 <u>Amendment; Waiver</u>. The Parties to this Agreement may agree from time to time to change, modify, amend or waive this Agreement or any provisions hereof. Such change, modification, amendment or waiver may occur only pursuant to a written instrument signed by both Parties.

Section 12.11 Severability. In the event that any provision of this Agreement shall, for any reason, be determined to be invalid, illegal or unenforceable in any respect, the Parties hereto shall negotiate in good faith and agree as to such amendments, modifications or supplements of or to this Agreement or such other appropriate actions as shall, to the maximum extent practicable in light of such determination, implement and give effect to the intentions of the Parties as reflected herein, and the other provisions of this Agreement shall, as so amended, modified or supplemented, or otherwise affected by such action, remain in full force and effect.

Section 12.12 Dispute Procedures.

(a) It is acknowledged by the Parties that a quick and efficient resolution of all claims, disputes and other matters in question arising out of this Agreement ("Disputes") is critical to the implementation of the terms of this Agreement. In order to effectuate such intent, the Parties hereby establish this Dispute procedure for use during the term of this Agreement. All Disputes shall be subject to this Section 12.12 (excepting only such Disputes which are of an emergency nature wherein immediate action is required) it being the intention of the Parties that all such Disputes be subject hereto regardless of any specific reference or absence of reference to

this Section 12.12 in this Agreement. Failure of RIRRC to accept, Dewater, Process and Dispose of all NBC Biosolids made available to RIRRC pursuant to Section 4.2, Section 4.3, Section 4.4, Section 4.5, 4.6 and/or Section 4.13 for an unscheduled period of two days or greater shall be deemed to be a Dispute of an emergency nature wherein immediate action is required and to which the Dispute Procedures set forth in Section 12.12 shall not be required.

(b) Prior to commencing any lawsuit or statutory arbitration proceedings with respect to any Dispute, the Parties will negotiate in good faith to resolve such Dispute for a period of at least sixty (60) days. Each party further agrees that within the sixty day period, either Party may submit each Dispute to a nonbinding mediation and in such event shall provide notice thereof to the other Party, and if reasonably requested to do so the other Party must participate in the mediation, provided that the mediation proceedings are completed within the sixty (60) day period, and the costs and expenses of any mediator shall be borne by the Party requesting such mediation.

(c) RIRRC and NBC shall continue to perform their respective obligations under this Agreement, including payment, during any Dispute proceeding, unless otherwise agreed in writing by RIRRC and NBC. All grace periods, notice periods and cure periods provided for in this Agreement that relate to any Dispute shall be tolled from the date of the notice delivered by a Party pursuant to this Section 12.12 that such Dispute exists until the end of the sixty day period provided for in Section 12.12(b) hereof.

(d) This Section 12.12 shall survive the termination of this Agreement.

Section 12.13 Obligations of RIRRC. Whenever this Agreement imposes an obligation on RIRRC's Subcontractor(s), RIRRC shall be obligated to exercise such legal and equitable rights and remedies as RIRRC may have against such Subcontractor(s), pursuant to contract or otherwise available to RIRRC against the Subcontractor(s), to require such Subcontractor(s) to perform said Subcontractor's duties consistent with the duties imposed upon

55

such Subcontractor(s) under this Agreement. Should RIRRC exhaust its legal rights and remedies against RIRRC's Subcontractor(s), RIRRC shall be deemed to have fulfilled its obligations under this Agreement with respect to the performance of the obligations by RIRRC's Subcontractor(s).

Section 12.14 Division of Public Utilities & Carriers/Public Utilities Commission Approval. Pursuant to Section 10.2(b) hereof and Section 11.1(b) hereof, this Agreement is not effective nor binding on the Parties until approval from the DPUC and/or the PUC, if applicable is received.

Section 12.15 <u>Counterparts</u>. This Agreement may be executed in any number of counterparts and by the different Parties hereto on separate counterparts, all of which when so executed and delivered will together constitute one and the same instrument.

Section 12.16 Lender Requirements. The Parties agree to cooperate in agreeing to reasonable modifications to this agreement requested by a lender proposing to finance the construction of the Facility, including but not limited to the payment of a fixed minimum service fee, provided that NBC is not obligated to agree to any provision which materially and adversely affects its rights and benefits as set forth in this Agreement.

Section 12.17 No.Consequential or Punitive Damages. Except as otherwise provided by law, in no event shall either party hereto be liable to the other or obligated in any manner to pay to the other any special, incidental, consequential, punitive or similar damages based upon claims arising out of or in connection with the performance or non-performance of its obligations or otherwise under this Agreement, whether such claims are based upon contract, tort, negligence, warranty or other legal theory.

Section 12.18 Third Party Beneficiary. Notwithstanding anything contained herein to the contrary, Providence Soils, LLC, subcontractor to RIRRC for the services, and

ultimate recipient of the fees described herein, shall have the rights of a third-party beneficiary to this Agreement.

IN WITNESS WHEREOF, the Parties hereto have executed this Agreement as of the day and year first above written.

RHODE ISLAND RESOURCE RECOVERY CORPORATION

Nullearn By:

Sherry Giardsso-Mulhearn Executive Director

By:

Austin Ferland Chairman

NARRAGANSETT BAY COMMISSION

Paul Pinault, P.E. Executive Director

Vincent J. Mesolella Chairman

By:

By:

57

# STATE OF RHODE ISLAND )

ss.:

## COUNTY OF PROVIDENCE )

On this 30 day of Apr. 2004, before me personally appeared Sherry Giarusso-Mulhearn, Executive Director of Rhode Island Resource Recovery Corporation, the municipal corporation described herein, and who executed the foregoing instrument, to me known and she being by me duly sworn, did depose and say: that she is the Executive Director of Rhode Island Resource Recovery Corporation; and that she executed the same on behalf of Rhode Island Resource Recovery Corporation for the purposes therein mentioned.

<u>Y- N'angelo</u> : 4/8/06

Notary Public: My Commission Expires:

## STATE OF RHODE ISLAND )

ss.:

COUNTY OF PROVIDENCE )

On this \_\_\_\_\_\_ day of \_\_\_\_\_\_, 2004, before me personally appeared Austin Ferland, Chairman of Rhode Island Resource Recovery Corporation, the municipal corporation described herein, and who executed the foregoing instrument, to me known and he being by me duly sworn, did depose and say: that he is the Chairman of Rhode Island Resource Recovery Corporation; and that he executed the same on behalf of Rhode Island Resource Recovery Corporation for the purposes therein mentioned.

> Notary Public: My Commission Expires:

#### STATE OF RHODE ISLAND )

ss.:

:

#### COUNTY OF PROVIDENCE )

On this  $\underline{344}$  day of  $\underline{Apri}$ , 2004, before me personally appeared Paul Pinault, P.E., Executive Director of Narragansett Bay Commission, the municipal corporation described herein, and who executed the foregoing instrument, to me known and he being by me duly sworn, did depose and say: that he is the Executive Director of Narragansett Bay Commission; and that he executed the same on behalf of Narragansett Bay Commission for the purposes therein mentioned.

Jean Maii promi

Notary Public: My Commission Expires: 1/30/05

#### STATE OF RHODE ISLAND )

SS.:

:

COUNTY OF PROVIDENCE )

On this  $\underline{\lambda q \mu}$  day of  $\underline{\mu q r l}$ , 2004, before me personally appeared Vincent J. Mesolella, Chairman of Narragansett Bay Commission, the municipal corporation described herein, and who executed the foregoing instrument, to me known and he being by me duly sworn, did depose and say: that he is the Chairman of Narragansett Bay Commission; and that he executed the same on behalf of Narragansett Bay Commission for the purposes therein mentioned.

Jean Main from

Notary Public: My Commission Expires: 1/30/05

Amended and Reinstated Biosolids Processing Services Agreement Between RIRRC and NBC

# LIST OF EXHIBITS

.

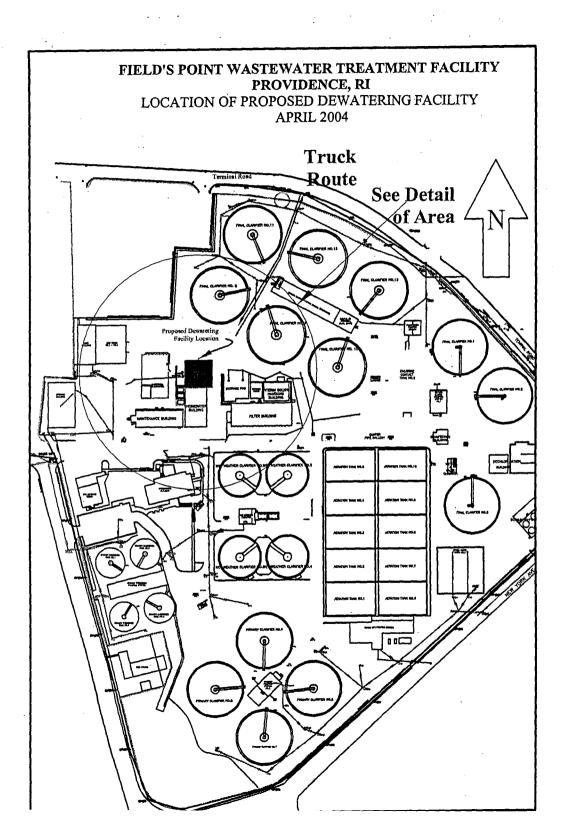
.

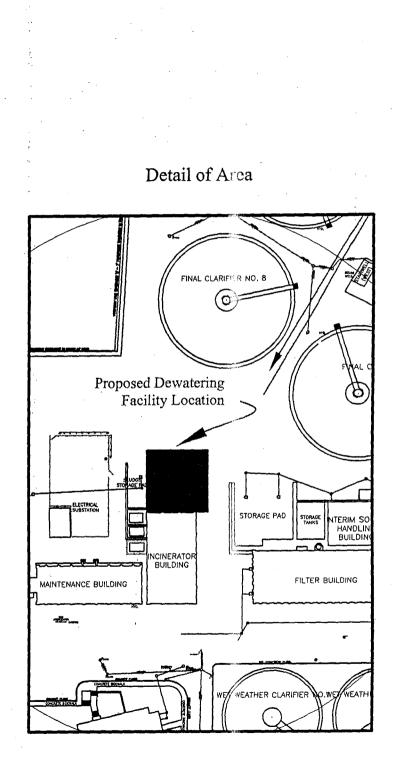
Exhibit 1	Project Schedule: Attached hereto.	E-1
Exhibit 2	WWTFs Improvements Preliminary Plans: A description of the Biosolids thickening and/or dewatering equipment to be located at Bucklin Point, the Biosolids thickening and/or dewatering equipment to be located at Fields Point, and the pumping station and pipeline for transferring Biosolids from Fields Point to the Field's Point Dewatering Facility.	E-2
Exhibit 3	Field's Point Dewatering Facilities Site Locations: Attached hereto.	E-3
Exhibit 4	Bucklin Point Dewatering Facility Site Location: Attached hereto.	& E-4

# Exhibit 1 PROJECT SCHEDULE

- > May 1, 2004- Notice to Proceed (NTP) [\*estimated]
- > May 1, 2004 Emergency Biosolids dewatering/disposal available at Field's Point
- September 1, 2004 Facility Plan update for Field's Point and Bucklin Point submitted by NBC to DEM
- October 27, 2004 \* [180 days from NTP]- Make application for the Pre-Construction Permits for the WWTFs Improvements
- > January 1, 2005 Commence acceptance and disposal of Bucklin Point Biosolids
- November 1, 2005- Commence acceptance and disposal of Field's Point Biosolids [may commence service earlier than 11/1/05, but no earlier than 1/1/05]
- November 1, 2005- anticipated Commencement Date- Commence Dewatering, Processing and Disposal of all NBC Biosolids
- September 1, 2006- Commence Construction of the Biosolids Processing Facility (BFP)
- > September 1, 2007- Processing Services Date- BFP Operational

\* Assumes a May 1, 2004 NTP





# Exhibit 1 PROJECT SCHEDULE

- May 1, 2004- Notice to Proceed (NTP) [\*estimated]
- > May 1, 2004 Emergency Biosolids dewatering/disposal available at Field's Point
- September 1, 2004 Facility Plan update for Field's Point and Bucklin Point submitted by NBC to DEM
- October 27, 2004 \* [180 days from NTP]- Make application for the Pre-Construction Permits for the WWTFs Improvements
- > January 1, 2005 Commence acceptance and disposal of Bucklin Point Biosolids
- November 1, 2005- Commence acceptance and disposal of Field's Point Biosolids [may commence service earlier than 11/1/05, but no earlier than 1/1/05]
- November 1, 2005- anticipated Commencement Date- Commence Dewatering, Processing and Disposal of all NBC Biosolids
- September 1, 2006- Commence Construction of the Biosolids Processing Facility (BFP)
- September 1, 2007- Processing Services Date- BFP Operational

\* Assumes a May 1, 2004 NTP

# Exhibit 2

# WASTEWATER TREATMENT FACILITIES IMPROVEMENTS PRELIMINARY PLANS

#### FIELD'S POINT DEWATERING FACILITY

Construct new dewatering facility adjacent to existing incinerator facility.

#### Equipment

- 2 Belt Filter Presses
- Polymer System
- Belt Filter Press feed pumps (3)
- Thickened sludge transfer pumps (2)
- Odor Control Air Scrubbers

#### **Structures**

- 2-story dewatering building with office and bathroom (50' X 60')
- Sludge Holding Tank (~500,000 gals)
- Architecture consistent with surrounding buildings

### **Miscellaneous**

- Existing gravity thickener tank will be converted into a thickened sludge storage tank
- Demo of two existing plunger pumps in existing gravity thickener pumping station
- Piping and valve modifications in existing gravity thickener pumping station
- Yard Piping

#### **Operation**

- Thickened sludge transfer pumps (in existing gravity thickener pumping station) will convey thickened sludge to a new thickened sludge storage tank adjacent to new dewatering building.
- Belt Filter Press feed pumps will feed belt filter presses from thickened sludge storage tank
- Dewatered sludge will be conveyed directly into trucks for hauling

#### **Process Control**

- Simple control panels with local alarms and status
- Pump operation controlled by liquid level in tanks
- No remote operation, signals or alarms required

# **BUCKLIN POINT DEWATERING FACILITY**

Install (2) new Belt Filter Presses in location of existing Plate and Frame Structures to be demolished.

## Equipment

- 2 Belt Filter Presses
- Polymer System
- Belt Filter Press feed pumps (3)

#### **Structures**

• NA

## Miscellaneous

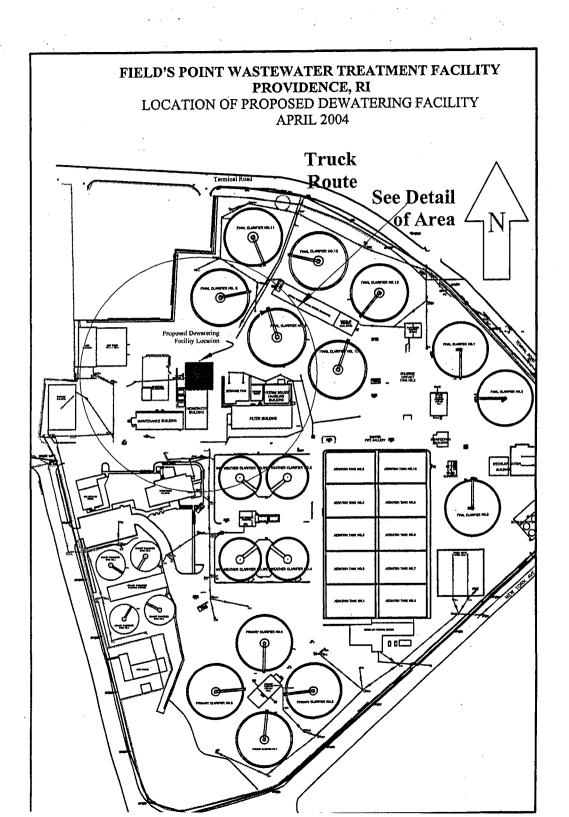
Demo of existing dewatering equipment.

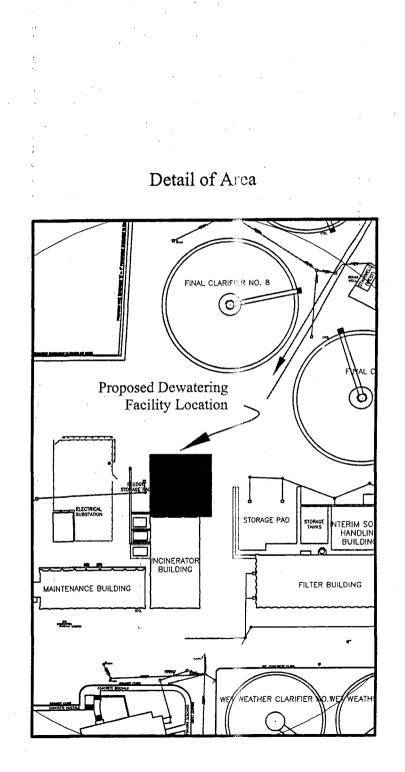
## **Operation**

- Belt Filter Press feed pumps will feed belt filter presses from existing sludge storage tank
- Dewatered sludge will be conveyed directly into trucks for hauling

## **Process Control**

- Simple control panels with local alarms and status.
- Pump operation controlled by liquid level in tanks.
- No remote operation, signals or alarms required.





#### FIRST AMENDMENT TO AMENDED AND REINSTATED BIOSOLIDS PROCESSING SERVICES AGREEMENT BY AND BETWEEN RHODE ISLAND RESOURCE RECOVERY CORPORATION AND NARRAGANSETT BAY COMMISSION

This First Amendment to Amended and Reinstated Biosolids Processing Services Agreement ("Agreement") is entered into as of this \_\_\_\_\_\_ day of May, 2005 by and between Rhode Island Resource Recovery Corporation, a public corporation of the State of Rhode Island created pursuant to Title 23, Chapter 19 of the Rhode Island General Laws having its offices at 65 Shun Pike, Johnston, Rhode Island 02919 ("RIRRC") and Narragansett Bay Commission, a public corporation of the State of Rhode Island created pursuant to Title 46, Chapter 25 of Rhode Island General Laws, having its principal offices at One Service Road, Providence, RI 02905 ("NBC"),

#### WITNESSETH:

WHEREAS, RIRRC and NBC entered into the Amended and Reinstated Biosolids Processing Services Agreement dated as of April 30, 2004 (the "Original RIRRC-NBC Agreement");

WHEREAS, RIRRC and NBC desire to effectuate certain amendments to the Original RIRRC-NBC Agreement to be consistent with the First Amendment to Amended and Fully Restated Regional Biosolids Processing Agreement between RIRRC and Providence Soils, LLC (the "First Amendment"), a copy of which is attached hereto and hereby made a part hereof as Exhibit A.;

WHEREAS, NBC has fully reviewed the First Amendment attached hereto as Exhibit A and gives its consent and permission to RIRRC and PSLLC to enter into the First Amendment;

WHEREAS, NBC and RIRRC also desire to effectuate amendments to the Original RIRRC-NBC Agreement to be consistent with Exhibit A hereof; NOW THEREFORE, do the parties agree as follows:

- NBC and RIRRC hereby consent to the amendment of the Original RIRRC-NBC Agreement to be consistent with the provisions of the First Amendment attached hereto as Exhibit A, including without limitation, the Amendment of Section 3.2 of the Original RIRRC-NBC Agreement so as to permit the actions of PSLLC consistent with that March 30, 2005 letter of Andrew Bosinger, Vice President, to Sherry Mulhearn, Executive Director attached as Exhibit A to the First Amendment hereof;
- In the event of any inconsistency between the Original RIRRC-NBC Agreement and this Agreement, the terms of this Agreement shall govern and supersede those of the Original NBC-RIRRC Agreement;
- 3. Except as expressly amended hereby, the terms and provisions of the Original NBC-RIRRC Agreement shall continue in full force and effect, including, without limitation, the provisions of Section 8.4 and Section 8.6 of the Original RIRRC-NBC Agreement and Section 8.4 of the Original Agreement as defined in the First Amendment.

IN WITNESS WHEREOF, the undersigned parties have set their hands the date and first

above written.

. 1

CE REC By Name Title: Executive Director

By:		
Name: Aust	in Ferland	
Title: Chai		,

#### NARRAGANSET BAY COMMISSION

Bu	(Kaywood arable
/ Name:	PaulPinauly
Title:_	Executive Director

Name: Vincent J. Mesolella Title: Chairman

#### STATE OF RHODE ISLAND COUNTY OF PROVIDENCE

On this <u>J</u> day of May, 2005, before me personally appeared Sherry G. Mulhearn, Executive Director of Rhode Island Resource Recovery Corporation, the municipal corporation described herein, and who executed the foregoing instrument, to me known and she being by me duly sworn, did depose and say: that she is the Executive Director of Rhode Island Resource Recovery Corporation; and that she executed the same on behalf of Rhode Island Resource Recovery Corporation for the purposes therein mentioned.

Apron P. de	and	ch
Notary Public	00	Arte la
Print Name: Share 1	E	D'Angelo
My Commission Expires:_	418	106

STATE OF RHODE ISLAND COUNTY OF PROVIDENCE

On this <u>J</u> day of May, 2005, before me personally appeared Austin Ferland, Chairman of Rhode Island Resource Recovery Corporation, the municipal corporation described herein, and who executed the foregoing instrument, to me known and being by me duly sworn, did depose and say: that she is the Executive Director of Rhode Island Resource Recovery Corporation; and that he executed the same on behalf of Rhode Island Resource Recovery Corporation for the purposes therein mentioned.

Notary Public Print Name: Shanon My Commission Expires: 4/8

#### STATE OF RHODE ISLAND COUNTY OF PROVIDENCE

On this <u>J</u> day of May, 2005, before me personally appeared Raymond Marshall, P.E., Deputy Director of Narragansett Bay Commission, the municipal corporation described herein, and who executed the foregoing instrument, to me known and he being by me duly sworn, did depose and say: that he is the Deputy Director of Narragansett Bay Commission; and that he executed the same on behalf of Narragansett Bay Commission for the purposes therein mentioned.

Notary Public Print Namer Ilik My Commission Expires:

#### STATE OF RHODE ISLAND COUNTY OF PROVIDENCE

, il

On this  $3/3^{-1}$  day of May, 2005, before me personally appeared Vincent J. Mesolella, Chairman of Narragansett Bay Commission, the municipal corporation described herein, and who executed the foregoing instrument, to me known and he being by me duly swom, did depose and say: that he is the Chairman of Narragansett Bay Commission; and that he executed the same on behalf of Narragansett Bay Commission for the purposes therein mentioned.

otary Public, Print Name: Laur My Commission Expires

. . .

RIRR/Fields/First Amendment Reinstated NBC clean 5,31.05

JUN 2 2005

#### HIM FIRST AMENDMENT TO AMENDED AND FULLY RESTATED REGIONAL BIOSOLIDS PROCESSING AGREEMENT BETWEEN RHODE ISLAND RESOURCE RECOVERY CORPORATION AND PROVIDENCE SOILS, LLC

This First Amendment to Amended and Fully Restated Regional Biosolids Processing Agreement between the Rhode Island Resource Recovery Corporation and Providence Soils, LLC (hereinafter the "Agreement") is entered into as of this \_\_\_\_\_\_ day of May, 2005 by and between the Rhode Island Resource Recovery Corporation, a public corporation of the State of Rhode Island created pursuant to Title 23, Chapter 19 of the Rhode Island General Laws ("RIRRC") and Providence Soils, LLC, a Rhode Island limited liability company, having its principal offices c/o Synagro Northeast, Inc. 199 Municipal Road, Waterbury, CT 06708 ("PSLLC").

#### WIINESSETH:

WHEREAS, RIRRC and PSLLC entered into the Amended and Fully Restated Regional Biosolids Processing Agreement dated as of April 30, 2004 ("Original Agreement");

WHEREAS, Section 3.2 of the Original Agreement "Facility Site" required that it would be the sole and exclusive obligation of PSLLC to provide a Facility Site acceptable to PSLLC and the Narragansett Bay Commission ("NBC") and in no case would the Facility Site be located in Johnston, Rhode Island, or the Central Landfill, or in the Fields Point area of Providence, Rhode Island; however, nothing would in any way limit or restrict NBC's ability to process biosolids or to perform any other activity within the site boundary of the Fields Point WWTF; WHEREAS, RIRRC and the NBC entered into an Amended and Reinstated Biosolids Processing Services Agreement dated as of April 30, 2004 (the "Original RIRRC-NBC Agreement");

WHEREAS, the term "Facility Site" is defined in the Original Agreement as having the meaning set forth in Section 3.2(a) of the RIRRC-NBC Agreement;

WHEREAS, Section 3.2(a) of the Original RIRRC-NBC Agreement requires that RIRRC shall cause PSLLC to design, permit, construct, start-up and shake down a Facility to be located on a specific site owned or controlled and operated by PSLLC. With respect to permitting of the Facility, RIRRC's obligation under Section 3.2 is to cause PSLLC to make all commercially reasonable efforts to obtain the necessary Governmental Approvals for the Facility. PSLLC is thereunder required to make a good faith effort to provide an acceptable Facility Site in the State of Rhode Island for the Facility and PSLLC shall be the applicant for the permitting and constructing of the Facility. If through no fault of RIRRC, RIRRC is unable to obtain the necessary Governmental Approvals for the State necessary Governmental Approvals for the Facility. RIRRC is unable to solve the permitting and constructing of the Facility. If through no fault of RIRRC, RIRRC is unable to obtain the necessary Governmental Approvals for the Facility, RIRRC may terminate this Agreement pursuant to Section 8.4;

WHEREAS, PSLLC, RIRRC and NBC desire to effectuate amendments to the Original Agreement and the Original RIRRC-NBC Agreement so as to permit PSLLC to subcontract its obligations under Section 3.2 of the Original Agreement to Soil Preparation Inc. of Plymouth, Maine consistent with the provisions of a March 30, 2005 letter from Andrew Bosinger, Vice President to Sherry Mulhearn, Executive Director, a copy of which is attached thereto as Exhibit A.

NOW THEREFORE, do RIRRC and PSLLC agree as follows:

- Norwithstanding the provisions of Section 3.2 of the Original Agreement, RIRRC and PSLLC agree that PSLLC's obligations under Section 3.2 of the Original Agreement be and hereby are amended so as to permit PSLLC to subcontract its obligations under Section 3.2 of the Original Agreement to Soil Preparation, Inc. of Plymouth, Maine, subject to the other provisions of the March 30, 2005 letter attached hereto and made a part hereof as Exhibit A.
- This Agreement shall be subject to the execution by NBC of an amendment to the Original RIRRC-NBC Agreement, which consents to and permits the amendments set forth and provided by this Agreement.
- 3. In the event of any inconsistency between this Agreement, the Original Agreement and the Original RIRRC-NBC Agreement, the provisions of this Agreement shall govern and supersede the provisions of the Original Agreement and the Original RIRRC-NBC Agreement.
- 4. Except as expressly set forth herein, and to the extent expressly amended hereby, the original terms and provisions of the Original Agreement and the Original RIRRC-NBC Agreement shall remain in full force and effect, including, but not limited to, the provisions of Section 8.4 of the Original Agreement and Section 8.4 and 8.6 of the Original RIRRC-NBC Agreement.

IN WITNESS WHEREOF, the undersigned parties have set their hands the date and first above written.

## RHODE ISLAND RESOURCE RECOVERY CORPORATION

Chear By: Name: Sherry G. Mulhearn

Title: Executive Director

By:\_\_\_\_\_\_ Name: Austin Ferland\_\_\_\_\_\_ Title: Chairman

PROVIDENCE SOILS, LLC

By: Print Name: Atvin L. Thomas Print Title: Executive Vice President

STATE OF RHODE ISLAND COUNTY OF PROVIDENCE

On this <u>Jat</u> day of May, 2005, before me personally appeared Sherry G. Mulhearn, Executive Director of Rhode Island Resource Recovery Corporation, the municipal corporation described herein, and who executed the foregoing instrument, to me known and she being by me duly sworn, did depose and say: that she is the Executive Director of Rhode Island Resource Recovery Corporation; and that she executed the same on behalf of Rhode Island Resource Recovery Corporation for the purposes therein mentioned.

P. D'augelo Notary Public Print Name: Shareon My Commission Expires: 4 8/0

# STATE OF RHODE ISLAND COUNTY OF PROVIDENCE

On this \_\_\_\_\_\_ day of May, 2005, before me personally appeared Austin Ferland, Chairman of Rhode Island Resource Recovery Corporation, the municipal corporation described herein, and who executed the foregoing instrument, to me known and being by me duly sworn, did depose and say: that he is the Chairman of Rhode Island Resource Recovery Corporation; and that he executed the same on behalf of Rhode Island Resource Recovery Corporation for the purposes therein mentioned.

Notary Public	
Print Name:	
My Commission Expires:	

#### STATE OF RHODE ISLAND COUNTY OF PROVIDENCE

On this \_\_\_\_\_\_ day of May, 2005, before me personally appeared \_\_\_\_\_\_, of Providence Soils, LLC, and who executed the foregoing instrument, to me known and she being by me duly sworn, did depose and say: that s/he is the \_\_\_\_\_\_ of Providence Soils, LLC; and that s/he executed the same on behalf of Providence Soils, LLC for the purposes therein mentioned.

Notary Public	
Print Name:	 12 12
My Commission Expires:	

RIRR/Fields/First Amendment clean 5.31.05



January 5, 2023

Rhode Island Resource Recovery Corporation Attn: Joe Reposa Executive Director 65 Shun Pike Johnston, RI 02919

#### RE: CPI Cost Adjustment – Bucklin Point and Fields Point

Dear Mr. Reposa:

Per our contract, Synagro is entitled to an adjustment of our contract price(s) effective at the anniversary of the contract. Such price(s) shall be adjusted annually consistent with the U.S. Department of Labor, Bureau of Labor Statistics' Consumer Price Index (CPI) for the Boston area, Not Seasonally Adjusted using the index posted for November 2022.

We hereby inform to you that an adjustment has been calculated as follows:

Item Description	Old Price	New Price	Unit
Transportation and Disposal Dewatered Biosolids	\$508.79	\$544.41	Dry Ton
Change of Law Price Increase	\$24.86	\$24.86	Dry Ton
Total Price	\$533.65	\$569.27	Dry Ton

We shall prepare our invoices effective January 1,2023 through December 31,2023 with the adjusted unit prices, as stated above.

A copy of the index posted for July 2001-November 2022 is attached as well as a calculation of the rates.

Sincerely,

Alison Hess

Alison Hess Senior Accounting Manager



# Databases, Tables & Calculators by Subject

Change Output Options: From: 2001 ▼ To: 2022 ▼

□ include graphs □ include annual averages

More Formatting Options

Data extracted on: January 5, 2023 (2:21:04 PM)

## CPI for Urban Wage Earners and Clerical Workers (CPI-W)

Series Id: CWURS11ASA0,CWUSS11ASA0

Not Seasonally Adjusted

Series Title:All items in Boston-Cambridge-Newton, MA-NH, urban wage earners and clerical workers, not seasonally adjustedArea:Boston-Cambridge-Newton, MA-NHItem:All itemsBase Period:1982-84=100

GO

#### Download: 🚺 xisx

Year	Jan	Feb	Mar	Apr	Мау	Jun	Jul	Aug	Sep	Oct	Nov	Dec	Annual	HALF1	HALF2
2001	187.4		189.3		190.1		191.3		192.0		191.9		190.5	189.3	191.8
2002	191.8		193.2		193.3		194.1		197.7		199.2		195.2	193.0	197.4
2003	199.3		202.3		201.8		202.2		206.2		205.6		203.2	201.4	205.1
2004	206.8		207.4		207.9		207.9		208.8		211.0		208.4	207.5	209.4
2005	210.3		213.1		214.0		216.0		220.2		217.7		215.6	212.9	218.3
2006	219.5		220.5		222.9		223.9		224.3		223.4		222.6	221.3	223.9
2007	224.256		225.918		225.395		226.465		227.429		230.440		226.943	225.373	228.513
2008	231.291		232.656		235.419		240.511		238.133		231.854		234.924	233.887	235.961
2009	230.095		231.884		231.420		232.535		235.744		236.859		233.418	231.336	235.500
2010	237.999		238.388		238.863		236.657		236.844		238.891		238.045	238.304	237.787
2011	240.540		244.324		246.825		245.949		246.424		246.349		245.337	244.345	246.328
2012	247.006		248.800		248.130		247.627		250.910		251.041		249.086	248.030	250.141
2013	251.024		252.352		251.570		252.458		253.304		253.405		252.483	251.768	253.198
2014	254.168		256.015		255.943		255.503		255.818		255.903		255.568	255.486	255.650
2015	254.407		256.929		256.286		256.251		255.265		257.124		255.984	256.124	255.844
2016	256.262		257.184		258.958		259.204		260.483		260.705		259.007	257.718	260.297
2017	263.730		263.888		264.713		265.002		267.760		268.524		265.738	264.307	267.170
2018	271.612		273.619		273.591		274.186		277.667		277.413		274.943	273.257	276.629
2019	277.969		279.451		279.579		279.164		279.876		282.162		279.770	278.944	280.597
2020	284.382		284.368		280.697		281.598		281.670		283.092		282.711	283.291	282.130
2021	285.461		288.652		290.685		294.075		294.003		300.030		292.781	288.963	296.599
2022	304.678		311.571		314.407		317.963		319.032		321.041			311.042	

U.S. BUREAU OF LABOR STATISTICS Postal Square Building 2 Massachusetts Avenue NE Washington, DC 20212-0001

Telephone:1-202-691-5200\_ Telecommunications Relay Service:7-1-1\_ www.bls.gov Contact Us

## NBC CPI 2022

## CAKE LOAD INFORMATION

# Disposal CPI Adjustment Formula (Cake)

CPIU Base: August 2001 July 2001: 191.3 - Sept. 2001: 192.00 Average: 191.3 + 192 = 383.3 / 2 = 191.65

	129.391	Ι	191.65	=	0.6751	
	1.00	+	0.6751	Х	325.00 =	
1.6751	x	325.00	= 5	544.41	Per Dry Ton	
\$ 544.41	+	\$24.86	= 9	569.27	Per Dry Ton	